

The Radio Frequency Plan for Malta

Edition 7

Reference Number:	MCA/O/25-5535		
Publication Date:	17 January 2025		

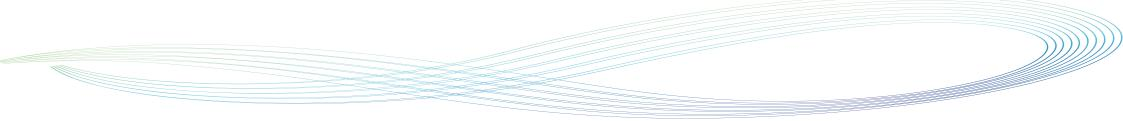
💮 www.mca.org.mt

Valletta Waterfront, Pinto Wharf, Floriana FRN1913, Malta

TABLE OF CONTENTS

Introduction	i
The National Frequency Plan of Malta	
Part A – 8.3 kHz to 27 500 kHz	1
Part B – 27.5 MHz to 10 000 MHz68	8
Part C – 10 GHz to 3 000 GHz14	7
Annex 01 – Acronyms, terms and definitions	2
Annex 02 – Relevant footnotes from the ITU Radio Regulations	7
Annex 03 – National footnotes	4
Annex 04 – List of relevant documentation	7
Annex 05 – sources of further information	1

i | The Radio Frequency Plan for Malta



Introduction

The seventh edition of the National Frequency Plan (hereinafter referred to as 'the Plan') is drawn up, adopted and published by the Malta Communications Authority (hereinafter the 'MCA') in accordance with the provisions of the Electronic Communications (Regulation) Act (Cap. 399 of the Laws of Malta)¹.

The Plan is based on the 2024 edition of the Radio Regulations of the International Telecommunication Union (ITU) (hereinafter the 'Radio Regulations')² and covers the frequency range between 8.3 kilohertz (kHz) and 3000 gigahertz (GHz). The Plan is structured in six columns as follows:

Column 1	Values in this column denote the frequency band. Units used in the header are in kHz (kilohertz), MHz (megahertz)
Frequency band	and GHz (gigahertz).

Column 2 *ITU allocations and footnotes* (*relevant to Malta*) This column lists the radiocommunication services allocated to the band by the Radio Regulations, together with footnotes which are relevant to Malta. The radiocommunication services are listed in alphabetical order (according to the French language) and the order of the listing does not indicate relative priority within each category. The radiocommunication service names printed in *upper case* denote primary services, whilst those in *lower case* denote secondary services.

The listed footnotes are limited to those published in the Radio Regulations which are relevant to Malta.

Annex 1 provides the definition of the radiocommunication services and Annex 2 provides the full text of these footnotes.

https://legislation.mt/eli/cap/399/eng.


² The 2024 edition of the Radio Regulations was updated by the World Radiocommunication Conference held in 2023 (WRC-23).

Column 3 National allocations and	This column designates the radiocommunication services which may be used in the respective frequency ranges in Malta. These designations are based on the Radio Regulations and as far as possible take into account the European table of frequency allocations and applications (i.e. ERC Report 025 ³).
Footnotes	The Radio Regulations footnotes which are of relevance are also included under this column, together with a number of national (MLT) footnotes. Annex 3 provides the full text of these national footnotes.
Column 4 Major utilisation	This column provides general information on the current major national usage of the frequency band in Malta.
Column 5 National and European legal instruments	This column lists the national and European legislation and other regulatory instruments applicable to the band as of the publication date of the Plan. Compliance with these regulatory instruments is mandatory. The full title of these national and European legal instruments is at Annex 4.
Column 6 Relevant CEPT and ITU deliverables and Notes	This column provides additional information that is relevant to the band and includes reference to documents, and usage limitations or restrictions. It also indicates the technical specifications relevant to the frequency band and these generally refer to international instruments. Information is also given on possible future uses or change in use of particular frequency bands.

Reference to column 4 (national and European legal instruments), the explicit reference of the European legislation in this column 4 indicates full implementation by Malta of that European legislation from a frequency designation point of view. In this context, where European legislation is amended, the Plan only contains a reference to the original legislation. The details of the amending legal instrument are only listed in Annex 4.

³ <u>http://www.erodocdb.dk/Docs/doc98/official/pdf/ERCREP025.PDF.</u>

iii | The Radio Frequency Plan for Malta



Pursuant to the Electronic Communications (Regulation) Act, the MCA is the national body responsible for spectrum management in Malta. Accordingly, unless otherwise indicated in national footnotes (Annex 3) or stipulated otherwise at law, the management of the radio spectrum is to be carried out by the MCA.

The Plan is revised from time to time by the MCA. The revisions will be made to reflect regulatory developments on spectrum management frameworks taking place internationally or as a consequence of national decisions made to meet specific national requirements.

(((((

Part A:

Radio Spectrum from 8.3 kHz to 27 500 kHz

Frequency Band (kHz)	ITU Allocation and Footnotes (Relevant to Malta)	National Allocation and Footnotes	Major Utilisation	National and European legal instruments	Relevant CEPT and ITU deliverables and Notes
Below 8.3	(Not allocated)	(Not allocated)			
	5.53 5.54	5.53 5.54			
8.3 – 9	METEOROLOGICAL AIDS 5.54A	METEOROLOGICAL AIDS 5.54A			
		MLT01	UWB	European Legislation: Decision (EU) 2024/340. MCA Decision: MCA/D/22-4662.	
9 – 11.3	METEOROLOGICAL AIDS 5.54A	METEOROLOGICAL AIDS 5.54A			
	RADIONAVIGATION	RADIONAVIGATION			
			SRDs	National Legislation: S.L.399.40. European Legislation: Decision 2006/771/EC as amended. MCA Decision: MCA/D/22-4662.	
11.3 – 14	RADIONAVIGATION	RADIONAVIGATION			
			SRDs	 National Legislation: S.L.399.40. European Legislation: Decision 2006/771/EC as amended. MCA Decision: MCA/D/22-4662. 	

Frequency Band (kHz)	ITU Allocation and Footnotes (Relevant to Malta)	National Allocation and Footnotes	Major Utilisation	National and European legal instruments	Relevant CEPT and ITU deliverables and Notes
14 – 19.95	FIXED	FIXED			
	MARITIME MOBILE 5.57	MARITIME MOBILE 5.57	Maritime communications		
5 56	5.56	5.56	SRDs	National Legislation: S.L.399.40. European Legislation: Decision 2006/771/EC as amended. MCA Decision: MCA/D/22-4662.	
19.95 – 20.05	STANDARD FREQUENCY AND TIME SIGNAL (20 kHz)	STANDARD FREQUENCY AND TIME SIGNAL (20 kHz)			
			SRDs	National Legislation: S.L.399.40. European Legislation: Decision 2006/771/EC as amended. MCA Decision: MCA/D/22-4662.	
20.05 – 70	FIXED	FIXED			
	MARITIME MOBILE 5.57	MARITIME MOBILE 5.57	Maritime communications		
			SRDs	National Legislation: S.L.399.40. European Legislation: Decision 2006/771/EC as amended. MCA Decision: MCA/D/22-4662.	
	5.56	5.56			

Frequency Band (kHz)	ITU Allocation and Footnotes (Relevant to Malta)	National Allocation and Footnotes	Major Utilisation	National and European legal instruments	Relevant CEPT and ITU deliverables and Notes
70 – 72	RADIONAVIGATION 5.60	RADIONAVIGATION			
			SRDs	National Legislation: S.L.399.40.	
				European Legislation: Decision 2006/771/EC as amended.	
				MCA Decision: MCA/D/22-4662.	
72 – 84	FIXED	FIXED			
	MARITIME MOBILE 5.57	MARITIME MOBILE 5.57	Maritime communications		
	RADIONAVIGATION 5.60	RADIONAVIGATION 5.60			
84 - 86	5.56 RADIONAVIGATION 5.60	5.56 RADIONAVIGATION 5.60	SRDs	National Legislation: S.L.399.40. European Legislation: Decision 2006/771/EC as amended. MCA Decision: MCA/D/22-4662.	
			SRDs	 National Legislation: S.L.399.40. European Legislation: Decision 2006/771/EC as amended. MCA Decision: MCA/D/22-4662. 	

Frequency Band (kHz)	ITU Allocation and Footnotes (Relevant to Malta)	National Allocation and Footnotes	Major Utilisation	National and European legal instruments	Relevant CEPT and ITU deliverables and Notes
86 – 90	FIXED	FIXED			
	MARITIME MOBILE 5.57	MARITIME MOBILE 5.57	Maritime communications		
	RADIONAVIGATION	RADIONAVIGATION			
			SRDs	National Legislation: S.L.399.40. European Legislation: Decision 2006/771/EC as	
	5.56	5.56		amended. MCA Decision: MCA/D/22-4662.	
90 – 110	RADIONAVIGATION 5.62	RADIONAVIGATION 5.62			LORAN-C system
	Fixed	Fixed			
			SRDs	National Legislation: S.L.399.40. European Legislation: Decision 2006/771/EC as amended. MCA Decision:	
	5.64	5.64		MCA/D/22-4662.	
110 – 112	FIXED	FIXED			
	MARITIME MOBILE	MARITIME MOBILE	Maritime communications		
	RADIONAVIGATION	RADIONAVIGATION			
			SRDs	National Legislation: S.L.399.40. European Legislation: Decision 2006/771/EC as amended.	
	5.64	5.64		MCA Decision: MCA/D/22-4662.	

Frequency Band (kHz)	ITU Allocation and Footnotes (Relevant to Malta)	National Allocation and Footnotes	Major Utilisation	National and European legal instruments	Relevant CEPT and ITU deliverables and Notes
112 – 115	RADIONAVIGATION 5.60	RADIONAVIGATION 5.60			
			SRDs	National Legislation: S.L.399.40.	
				European Legislation: Decision 2006/771/EC as amended.	
				MCA Decision: MCA/D/22-4662.	
115 – 117.6	RADIONAVIGATION 5.60	RADIONAVIGATION 5.60			
	Fixed	Fixed			
	Maritime Mobile	Maritime Mobile	Maritime communications		
	5.64	5.64	SRDs	National Legislation: S.L.399.40. European Legislation: Decision 2006/771/EC as amended. MCA Decision: MCA/D/22-4662.	
117.6 – 126	FIXED	FIXED			
	MARITIME MOBILE	MARITIME MOBILE	Maritime communications		
	RADIONAVIGATION 5.60	RADIONAVIGATION 5.60			
			SRDs	National Legislation: S.L.399.40. European Legislation: Decision 2006/771/EC as amended. MCA Decision: MCA/D/22-4662.	
	5.64	5.64			

Frequency Band (kHz)	ITU Allocation and Footnotes (Relevant to Malta)	National Allocation and Footnotes	Major Utilisation	National and European legal instruments	Relevant CEPT and ITU deliverables and Notes
126 – 129	RADIONAVIGATION 5.60	RADIONAVIGATION 5.60			
			SRDs	National Legislation: S.L.399.40.	
				European Legislation: Decision 2006/771/EC as amended.	
				MCA Decision: MCA/D/22-4662.	
129 – 130	FIXED	FIXED			
	MARITIME MOBILE	MARITIME MOBILE	Maritime communications		
	RADIONAVIGATION 5.60	RADIONAVIGATION 5.60			
	5.64	5.64	SRDs	National Legislation: S.L.399.40. European Legislation: Decision 2006/771/EC as amended. MCA Decision: MCA/D/22-4662.	
130 – 135.7	FIXED	FIXED			
	MARITIME MOBILE	MARITIME MOBILE	Maritime communications		
			SRDs	 National Legislation: S.L.399.40. European Legislation: Decision 2006/771/EC as amended. MCA Decision: MCA/D/22-4662. 	
	5.64	5.64			

Frequency Band (kHz)	ITU Allocation and Footnotes (Relevant to Malta)	National Allocation and Footnotes	Major Utilisation	National and European legal instruments	Relevant CEPT and ITU deliverables and Notes
135.7 – 137.8	FIXED	FIXED			
	MARITIME MOBILE	MARITIME MOBILE	Maritime communications		
	Amateur 5.67A	Amateur 5.67A	Amateur applications		
			SRDs	National Legislation: S.L.399.40. European Legislation: Decision 2006/771/EC as	
	5.64	5.64		amended. MCA Decision: MCA/D/22-4662.	
137.8 – 148.5	FIXED	FIXED			
	MARITIME MOBILE	MARITIME MOBILE	Maritime communications		
	5.64	5.64	SRDs	National Legislation: S.L.399.40. European Legislation: Decision 2006/771/EC as amended. MCA Decision: MCA/D/22-4662.	
148.5 – 255	BROADCASTING	BROADCASTING	Broadcasting	National Legislation: Broadcasting Act (Chapter 350).	ITU Geneva 1975 plan.
		MLT02	SRDs	National Legislation: S.L.399.40. European Legislation: Decision 2006/771/EC as amended. MCA Decision: MCA/D/22-4662.	

Frequency Band (kHz)	ITU Allocation and Footnotes (Relevant to Malta)	National Allocation and Footnotes	Major Utilisation	National and European legal instruments	Relevant CEPT and ITU deliverables and Notes
255 – 283.5	BROADCASTING	BROADCASTING	Broadcasting	National Legislation: Broadcasting Act (Chapter 350).	ITU Geneva 1975 plan.
	AERONAUTICAL RADIONAVIGATION	AERONAUTICAL RADIONAVIGATION			
		MLT02	SRDs	National Legislation: S.L.399.40. European Legislation: Decision 2006/771/EC as amended. MCA Decision: MCA/D/22-4662.	
283.5 – 315	AERONAUTICAL RADIONAVIGATION	AERONAUTICAL RADIONAVIGATION			
	MARITIME RADIONAVIGATION (radiobeacons) 5.73	MARITIME RADIONAVIGATION (radiobeacons) 5.73	Radiobeacons		ITU Geneva 1985 plan. ITU-R M.823.
			SRDs	National Legislation: S.L.399.40. European Legislation: Decision 2006/771/EC as amended. MCA Decision: MCA/D/22-4662.	
	5.74	5.74			

Frequency Band (kHz)	ITU Allocation and Footnotes (Relevant to Malta)	National Allocation and Footnotes	Major Utilisation	National and European legal instruments	Relevant CEPT and ITU deliverables and Notes
315 – 325	AERONAUTICAL RADIONAVIGATION	AERONAUTICAL RADIONAVIGATION			
	Maritime radionavigation (radiobeacons) 5.73	Maritime radionavigation (radiobeacons) 5.73			IALA Plan to allow differential GPS.
			SRDs	National Legislation: S.L.399.40. European Legislation: Decision 2006/771/EC as amended. MCA Decision: MCA/D/22-4662.	
325 – 405	AERONAUTICAL RADIONAVIGATION	AERONAUTICAL RADIONAVIGATION	Radiobeacons		
			SRDs	National Legislation: S.L.399.40. European Legislation: Decision 2006/771/EC as amended. MCA Decision: MCA/D/22-4662.	
405 – 415	RADIONAVIGATION 5.76	RADIONAVIGATION 5.76			IALA Plan to allow differential GPS.
			SRDs	National Legislation: S.L.399.40. European Legislation: Decision 2006/771/EC as amended. MCA Decision: MCA/D/22-4662.	

Frequency Band (kHz)	ITU Allocation and Footnotes (Relevant to Malta)	National Allocation and Footnotes	Major Utilisation	National and European legal instruments	Relevant CEPT and ITU deliverables and Notes
415 – 435	MARITIME MOBILE 5.79	MARITIME MOBILE 5.79	Maritime communications		ITU Geneva 1985 plan.
	AERONAUTICAL RADIONAVIGATION	AERONAUTICAL RADIONAVIGATION			ITU Geneva 1985 plan.
			SRDs	National Legislation: S.L.399.40. European Legislation: Decision 2006/771/EC as amended. MCA Decision: MCA/D/22-4662.	
435 – 472	MARITIME MOBILE 5.79	MARITIME MOBILE 5.79	Maritime communications		ITU Geneva 1985 plan.
	Aeronautical radionavigation	Aeronautical radionavigation			
			SRDs	National Legislation: S.L.399.40. European Legislation: Decision 2006/771/EC as amended. MCA Decision: MCA/D/22-4662.	
	5.82	5.82			

Frequency Band (kHz)	ITU Allocation and Footnotes (Relevant to Malta)	National Allocation and Footnotes	Major Utilisation	National and European legal instruments	Relevant CEPT and ITU deliverables and Notes
472 - 479	MARITIME MOBILE 5.79	MARITIME MOBILE 5.79	Maritime communications		ITU Geneva 1985 plan.
	Amateur 5.80A	Amateur 5.80A	Amateur applications		The equivalent isotropically radiated power of any amateur station shall not exceed 1 Watt.
	Aeronautical radionavigation	Aeronautical radionavigation			
	5.82	MLT03 5.82	SRDs	National Legislation: S.L.399.40. European Legislation: Decision 2006/771/EC as amended. MCA Decision: MCA/D/22-4662.	
479 – 495	MARITIME MOBILE 5.79 5.79A	MARITIME MOBILE 5.79 5.79A	Maritime communications		ITU Geneva 1985 plan. 490 kHz (national language NAVTEX channel).
	Aeronautical radionavigation	Aeronautical radionavigation			
			SRDs	National Legislation: S.L.399.40. European Legislation: Decision 2006/771/EC as amended. MCA Decision: MCA/D/22-4662.	
	5.82	5.82			

Frequency Band (kHz)	ITU Allocation and Footnotes (Relevant to Malta)	National Allocation and Footnotes	Major Utilisation	National and European legal instruments	Relevant CEPT and ITU deliverables and Notes
495 – 505	MARITIME MOBILE 5.82C 5.82D	MOBILE 5.82C 5.82D			NAVDAT transmissions limited to coast stations.
			SRDs	National Legislation: S.L.399.40. European Legislation: Decision 2006/771/EC as amended.	
				MCA Decision: MCA/D/22-4662.	
505 - 526.5	MARITIME MOBILE 5.79 5.79A 5.84	MARITIME MOBILE 5.79 5.79A 5.84	Maritime communications		ITU Geneva 1985 plan.
			NAVTEX		518 kHz (International NAVTEX channel).
	AERONAUTICAL RADIONAVIGATION	AERONAUTICAL RADIONAVIGATION			ITU Geneva 1985 plan.
			SRDs	National Legislation: S.L.399.40. European Legislation: Decision 2006/771/EC as amended. MCA Decision: MCA/D/22-4662.	
526.5 – 1606.5	BROADCASTING	BROADCASTING	Broadcasting	National Legislation: Broadcasting Act (Chapter 350).	ITU Geneva 1975 plan.
		MLT02	SRDs	National Legislation: S.L.399.40. European Legislation: Decision 2006/771/EC as amended. MCA Decision: MCA/D/22-4662.	

Frequency Band (kHz)	ITU Allocation and Footnotes (Relevant to Malta)	National Allocation and Footnotes	Major Utilisation	National and European legal instruments	Relevant CEPT and ITU deliverables and Notes
1606.5 – 1625	FIXED	FIXED			
	MARITIME MOBILE 5.90	MARITIME MOBILE 5.90	Maritime communications		ITU Geneva 1985 plan.
	LAND MOBILE LAND MOBILE Radiolocation				
	5.92	5.92	SRDs	National Legislation: S.L.399.40. European Legislation: Decision 2006/771/EC as amended. MCA Decision: MCA/D/22-4662.	
1625 – 1635	RADIOLOCATION	RADIOLOCATION			
			SRDs	National Legislation: S.L.399.40. European Legislation: Decision 2006/771/EC as amended. MCA Decision: MCA/D/22-4662.	
1635 – 1800	FIXED	FIXED			
	MARITIME MOBILE 5.90	MARITIME MOBILE 5.90	Maritime communications		ITU Geneva 1985 plan.
	LAND MOBILE	LAND MOBILE			
			SRDs	National Legislation: S.L.399.40. European Legislation: Decision 2006/771/EC as amended. MCA Decision:	
	5.92 5.96	5.92 5.96		MCA/D/22-4662.	

Frequency Band (kHz)	ITU Allocation and Footnotes (Relevant to Malta)	National Allocation and Footnotes	Major Utilisation	National and European legal instruments	Relevant CEPT and ITU deliverables and Notes
1800 – 1810	RADIOLOCATION	RADIOLOCATION			
			SRDs	National Legislation: S.L.399.40.	
				European Legislation: Decision 2006/771/EC as amended.	
				MCA Decision: MCA/D/22-4662.	
1810 – 1850	AMATEUR	AMATEUR	Amateur applications		
			SRDs	National Legislation: S.L.399.40. European Legislation: Decision 2006/771/EC as amended.	
	5.100	5.100		MCA Decision: MCA/D/22-4662.	
1850 – 2000	FIXED	FIXED			
	MOBILE except aeronautical mobile	MOBILE except aeronautical mobile	Maritime communications		
		Amateur	Amateur applications		The mean power of any amateur station shall not exceed 10 W.
			SRDs	National Legislation: S.L.399.40.	
				European Legislation: Decision 2006/771/EC as amended.	
				MCA Decision: MCA/D/22-4662.	
	5.92 5.96 5.103	5.92 5.96 5.103			

Frequency Band (kHz)	ITU Allocation and Footnotes (Relevant to Malta)	National Allocation and Footnotes	Major Utilisation	National and European legal instruments	Relevant CEPT and ITU deliverables and Notes
2000 - 2025	FIXED	FIXED			
	MOBILE except aeronautical mobile (R)	MOBILE except aeronautical mobile (R)	Maritime communications		
	5.92 5.103	5.92 5.103	SRDs	National Legislation: S.L.399.40. European Legislation: Decision 2006/771/EC as amended. MCA Decision: MCA/D/22-4662.	
2025 – 2045					
	MOBILE except aeronautical mobile (R)	MOBILE except aeronautical mobile (R)	Maritime communications		
	Meteorological aids 5.104				
	5.92 5.103	5.92 5.103	SRDs	National Legislation: S.L.399.40. European Legislation: Decision 2006/771/EC as amended. MCA Decision: MCA/D/22-4662.	
2045 – 2160	FIXED	FIXED			
	MARITIME MOBILE	MARITIME MOBILE	Maritime communications		ITU Geneva 1985 plan.
	LAND MOBILE	LAND MOBILE			
	5.92	5.92	SRDs	National Legislation: S.L.399.40. European Legislation: Decision 2006/771/EC as amended. MCA Decision: MCA/D/22-4662.	

Frequency Band (kHz)	ITU Allocation and Footnotes (Relevant to Malta)	National Allocation and Footnotes	Major Utilisation	National and European legal instruments	Relevant CEPT and ITU deliverables and Notes
2160 – 2170	RADIOLOCATION	RADIOLOCATION			
			SRDs	National Legislation: S.L.399.40.	
				European Legislation: Decision 2006/771/EC as amended.	
				MCA Decision: MCA/D/22-4662.	
2170 – 2173.5	MARITIME MOBILE	MARITIME MOBILE	Maritime communications		ITU Geneva 1985 plan.
			SRDs	National Legislation: S.L.399.40. European Legislation: Decision 2006/771/EC as amended.	
				MCA Decision: MCA/D/22-4662.	
2173.5 – 2190.5	MOBILE (distress and calling)	MOBILE (distress and calling)	Maritime communications (GMDSS)		Radiotelephony distress and calling (2182 kHz). DSC distress and calling (2187.5 kHz). Automatic connection system (2174.5 kHz).
			SRDs	National Legislation: S.L.399.40.	
				European Legislation: Decision 2006/771/EC as amended.	
				MCA Decision: MCA/D/22-4662.	
	5.108 5.109 5.110 5.111	5.108 5.109 5.110 5.111			

Frequency Band (kHz)	ITU Allocation and Footnotes (Relevant to Malta)	National Allocation and Footnotes	Major Utilisation	National and European legal instruments	Relevant CEPT and ITU deliverables and Notes
2190.5 – 2194	MARITIME MOBILE	MARITIME MOBILE	Maritime communications		
			SRDs	National Legislation: S.L.399.40.	
				European Legislation: Decision 2006/771/EC as amended.	
				MCA Decision: MCA/D/22-4662.	
2194 – 2300	FIXED	FIXED			
	MOBILE except aeronautical mobile (R)	MOBILE except aeronautical mobile (R)	Maritime communications		
			SRDs	National Legislation: S.L.399.40. European Legislation:	
				Decision 2006/771/EC as amended.	
	5.92 5.103	5.92 5.103		MCA Decision: MCA/D/22-4662.	
2300 – 2498	FIXED	FIXED			
	MOBILE except aeronautical mobile (R)	MOBILE except aeronautical mobile (R)	Maritime communications		
	BROADCASTING 5.113				
			SRDs	National Legislation: S.L.399.40.	
				European Legislation: Decision 2006/771/EC as amended.	
				MCA Decision: MCA/D/22-4662.	
	5.103	5.103			

Frequency Band (kHz)	ITU Allocation and Footnotes (Relevant to Malta)	National Allocation and Footnotes	Major Utilisation	National and European legal instruments	Relevant CEPT and ITU deliverables and Notes
2498 – 2501	STANDARD FREQUENCY AND TIME SIGNAL (2500 kHz)	STANDARD FREQUENCY AND TIME SIGNAL (2500 kHz)			
			SRDs	National Legislation: S.L.399.40. European Legislation: Decision 2006/771/EC as amended. MCA Decision: MCA/D/22-4662.	
2501 – 2502	STANDARD FREQUENCY AND TIME SIGNAL	STANDARD FREQUENCY AND TIME SIGNAL			
	Space Research	Space Research			
			SRDs	National Legislation: S.L.399.40. European Legislation: Decision 2006/771/EC as amended. MCA Decision: MCA/D/22-4662.	
2502 – 2625	FIXED	FIXED			
	MOBILE except aeronautical mobile (R)	MOBILE except aeronautical mobile (R)	SRDs	National Legislation: S.L.399.40. European Legislation: Decision 2006/771/EC as amended. MCA Decision: MCA/D/22-4662.	
	5.92 5.103	5.92 5.103			

Frequency Band (kHz)	ITU Allocation and Footnotes (Relevant to Malta)	National Allocation and Footnotes	Major Utilisation	National and European legal instruments	Relevant CEPT and ITU deliverables and Notes
2625 – 2650	MARITIME MOBILE	MARITIME MOBILE	Maritime communications		
	MARITIME RADIONAVIGATION	MARITIME RADIONAVIGATION			
	5.92	5.92	SRDs	National Legislation: S.L.399.40. European Legislation: Decision 2006/771/EC as amended. MCA Decision: MCA/D/22-4662.	
2650 – 2850	FIXED	FIXED			
	MOBILE except aeronautical mobile (R)	MOBILE except aeronautical mobile (R)			
	5.92 5.103	5.92 5.103	SRDs	National Legislation: S.L.399.40. European Legislation: Decision 2006/771/EC as amended. MCA Decision: MCA/D/22-4662.	
2850 – 3025	AERONAUTICAL MOBILE (R)	AERONAUTICAL MOBILE (R)	Aeronautical communications		ITU RR Appendix 27. Radiotelephony distress traffic and calling frequency by rescue centres (3023 kHz).
	5.111 5.115	5.111 5.115	SRDs	National Legislation: S.L.399.40. European Legislation: Decision 2006/771/EC as amended. MCA Decision: MCA/D/22-4662.	

Frequency Band (kHz)	ITU Allocation and Footnotes (Relevant to Malta)	National Allocation and Footnotes	Major Utilisation	National and European legal instruments	Relevant CEPT and ITU deliverables and Notes
3025 – 3155	AERONAUTICAL MOBILE (OR)	AERONAUTICAL MOBILE (OR)	Aeronautical communications		ITU RR Appendix 26.
			SRDs	National Legislation: S.L.399.40. European Legislation: Decision 2006/771/EC as amended. MCA Decision: MCA/D/22-4662.	
3155 – 3200	FIXED	FIXED		MCA/D/22-4002.	
0.00 0200	MOBILE except aeronautical mobile (R)	MOBILE except aeronautical mobile (R)	Maritime communications		
	5.116	5.116	SRDs	National Legislation: S.L.399.40. European Legislation: Decision 2006/771/EC as amended. MCA Decision: MCA/D/22-4662.	
3200 - 3230	FIXED	FIXED			
	MOBILE except aeronautical mobile (R)	MOBILE except aeronautical mobile (R)	Maritime communications		
	BROADCASTING 5.113		SRDs	National Legislation: S.L.399.40. European Legislation: Decision 2006/771/EC as amended. MCA Decision: MCA/D/22-4662.	
	5.116	5.116			

Frequency Band (kHz)	ITU Allocation and Footnotes (Relevant to Malta)	National Allocation and Footnotes	Major Utilisation	National and European legal instruments	Relevant CEPT and ITU deliverables and Notes
3230 – 3400	FIXED	FIXED			
	MOBILE except aeronautical mobile	MOBILE except aeronautical mobile	Maritime communications		
	BROADCASTING 5.113				
	5.116	5.116	SRDs	National Legislation: S.L.399.40. European Legislation: Decision 2006/771/EC as amended. MCA Decision: MCA/D/22-4662.	
3400 – 3500	AERONAUTICAL MOBILE (R)	AERONAUTICAL MOBILE (R)	Aeronautical communications		ITU RR Appendix 27.
			SRDs	National Legislation: S.L.399.40. European Legislation: Decision 2006/771/EC as amended. MCA Decision: MCA/D/22-4662.	
3500 - 3800	AMATEUR	AMATEUR	Amateur applications		
	FIXED	FIXED			
	MOBILE except aeronautical mobile	MOBILE except aeronautical mobile	Maritime communications		
			SRDs	National Legislation: S.L.399.40. European Legislation: Decision 2006/771/EC as amended. MCA Decision: MCA/D/22-4662.	
	5.92	5.92			

Frequency Band (kHz)	ITU Allocation and Footnotes (Relevant to Malta)	National Allocation and Footnotes	Major Utilisation	National and European legal instruments	Relevant CEPT and ITU deliverables and Notes
3800 - 3900	FIXED	FIXED			
	AERONAUTICAL MOBILE (OR)	AERONAUTICAL MOBILE (OR)	Aeronautical communications		
	LAND MOBILE	LAND MOBILE			
			SRDs	National Legislation: S.L.399.40. European Legislation: Decision 2006/771/EC as amended. MCA Decision: MCA/D/22-4662.	
3900 - 3950	AERONAUTICAL MOBILE (OR)	AERONAUTICAL MOBILE (OR)	Aeronautical communications		ITU RR Appendix 26.
			SRDs	National Legislation: S.L.399.40. European Legislation: Decision 2006/771/EC as amended. MCA Decision: MCA/D/22-4662.	
3950 - 4000	FIXED	FIXED			
	BROADCASTING	BROADCASTING		National Legislation: Broadcasting Act (Chapter 350).	
		MLT02	SRDs	National Legislation: S.L.399.40. European Legislation: Decision 2006/771/EC as amended. MCA Decision: MCA/D/22-4662.	

Frequency Band (kHz)	ITU Allocation and Footnotes (Relevant to Malta)	National Allocation and Footnotes	Major Utilisation	National and European legal instruments	Relevant CEPT and ITU deliverables and Notes
4000 - 4063	FIXED	FIXED	Fixed links		
	MARITIME MOBILE 5.127	MARITIME MOBILE 5.127	Maritime communications		ITU RR Appendix 17. ITU RR Appendix 25.
			SRDs	National Legislation: S.L.399.40. European Legislation: Decision 2006/771/EC as amended. MCA Decision: MCA/D/22-4662.	
4063 - 4438	MARITIME MOBILE 5.79A 5.82D 5.109 5.110 5.130 5.131 5.132	MARITIME MOBILE 5.79A 5.82D 5.109 5.110 5.130 5.131 5.132	Maritime communications NAVTEX		ITU RR Appendix 17. ITU RR Appendix 25. DSC calling (4208, 4208.5, 4209, 4219.5, 4220, 4220.5 kHz). DSC distress traffic (4207.5 kHz). MSI (4210 kHz). Meteorological and navigation warnings (4209.5 kHz). Radiotelephony distress and safety traffic (4125 kHz). Automatic connection system (4177.5 kHz).
	5.128		SRDs	National Legislation: S.L.399.40. European Legislation: Decision 2006/771/EC as amended. MCA Decision: MCA/D/22-4662.	

Frequency Band (kHz)	ITU Allocation and Footnotes (Relevant to Malta)	National Allocation and Footnotes	Major Utilisation	National and European legal instruments	Relevant CEPT and ITU deliverables and Notes
4438 – 4488	FIXED	FIXED	Fixed links		
	MOBILE except aeronautical mobile (R)	MOBILE except aeronautical mobile (R)			
	Radiolocation 5.132A	Radiolocation 5.132A			
			SRDs	National Legislation: S.L.399.40. European Legislation: Decision 2006/771/EC as amended.	
				MCA Decision: MCA/D/22-4662.	
4488 – 4650	FIXED	FIXED			
	MOBILE except aeronautical mobile (R)	MOBILE except aeronautical mobile (R)			
			SRDs	National Legislation: S.L.399.40. European Legislation: Decision 2006/771/EC as amended. MCA Decision: MCA/D/22-4662.	
4650 – 4700	AERONAUTICAL MOBILE (R)	AERONAUTICAL MOBILE (R)	Aeronautical communications		ITU RR Appendix 27.
			SRDs	National Legislation: S.L.399.40. European Legislation: Decision 2006/771/EC as amended. MCA Decision: MCA/D/22-4662.	

Frequency Band (kHz)	ITU Allocation and Footnotes (Relevant to Malta)	National Allocation and Footnotes	Major Utilisation	National and European legal instruments	Relevant CEPT and ITU deliverables and Notes
4700 – 4750	AERONAUTICAL MOBILE (OR)	AERONAUTICAL MOBILE (OR)	Aeronautical communications		ITU RR Appendix 26.
			SRDs	National Legislation: S.L.399.40. European Legislation:	
				Decision 2006/771/EC as amended.	
				MCA Decision: MCA/D/22-4662.	
4750 - 4850	FIXED	FIXED	Fixed links		
	AERONAUTICAL MOBILE (OR)	AERONAUTICAL MOBILE (OR)	Aeronautical communications		
	LAND MOBILE	LAND MOBILE			
	BROADCASTING 5.113				
			SRDs	National Legislation: S.L.399.40.	
				European Legislation: Decision 2006/771/EC as amended.	
				MCA Decision: MCA/D/22-4662.	
4850 – 4995	FIXED	FIXED			
	LAND MOBILE	LAND MOBILE			
	BROADCASTING 5.113				
			SRDs	National Legislation: S.L.399.40.	
				European Legislation: Decision 2006/771/EC as amended.	
				MCA Decision: MCA/D/22-4662.	

Frequency Band (kHz)	ITU Allocation and Footnotes (Relevant to Malta)	National Allocation and Footnotes	Major Utilisation	National and European legal instruments	Relevant CEPT and ITU deliverables and Notes
4995 - 5003	STANDARD FREQUENCY AND TIME SIGNAL (5000 kHz)	STANDARD FREQUENCY AND TIME SIGNAL (5000 kHz)			
			SRDs	National Legislation: S.L.399.40. European Legislation: Decision 2006/771/EC as amended. MCA Decision: MCA/D/22-4662.	
5003 – 5005	STANDARD FREQUENCY AND TIME SIGNAL	STANDARD FREQUENCY AND TIME SIGNAL			
	Space research	Space research			
			SRDs	National Legislation: S.L.399.40. European Legislation: Decision 2006/771/EC as amended. MCA Decision: MCA/D/22-4662.	
5005 - 5060	FIXED	FIXED			
	BROADCASTING 5.113				
			SRDs	National Legislation: S.L.399.40. European Legislation: Decision 2006/771/EC as amended. MCA Decision: MCA/D/22-4662.	

Frequency Band (kHz)	ITU Allocation and Footnotes (Relevant to Malta)	National Allocation and Footnotes	Major Utilisation	National and European legal instruments	Relevant CEPT and ITU deliverables and Notes
5060 – 5250	FIXED	FIXED	Fixed links		
	MOBILE except aeronautical mobile	MOBILE except aeronautical mobile			
			SRDS	S.L.399.40. European Legislation: Decision 2006/771/EC as amended. MCA Decision:	
5250 - 5275	FIXED	FIXED			
	MOBILE except aeronautical mobile	MOBILE except aeronautical mobile			
	Radiolocation 5.132A	Radiolocation 5.132A			
			SRDs	S.L.399.40. European Legislation: Decision 2006/771/EC as amended. MCA Decision:	
5275 – 5351.5	FIXED	FIXED			
	MOBILE except aeronautical mobile	MOBILE except aeronautical mobile			
			SRDs	S.L.399.40. European Legislation: Decision 2006/771/EC as amended. MCA Decision:	

ITU Allocation and Footnotes (Relevant to Malta)	National Allocation and Footnotes	Major Utilisation	National and European legal instruments	Relevant CEPT and ITU deliverables and Notes
FIXED	FIXED			
MOBILE except aeronautical mobile	MOBILE except aeronautical mobile			
Amateur 5.133B	Amateur 5.133B	Amateur applications		The maximum radiated power of any amateur station shall not exceed 15 W e.i.r.p.
		SRDs	National Legislation: S.L.399.40. European Legislation: Decision 2006/771/EC as amended. MCA Decision:	
			WICA/D/22-4002.	
		SRDs	National Legislation: S.L.399.40. European Legislation: Decision 2006/771/EC as amended. MCA Decision: MCA/D/22-4662.	
	(Relevant to Malta) FIXED MOBILE except aeronautical mobile	(Relevant to Malta) FIXED FIXED FIXED MOBILE except aeronautical mobile MOBILE except aeronautical mobile Amateur 5.133B Amateur 5.133B FIXED FIXED	(Relevant to Malta)FIXEDFIXEDFIXEDMOBILE except aeronautical mobileMOBILE except aeronautical mobileAmateur 5.133BAmateur 5.133BAmateur 5.133BSRDsSRDsSRDsFIXEDFIXEDMOBILE except aeronautical mobileMOBILE except aeronautical mobile	(Relevant to Malta) FIXED European legal instruments FIXED FIXED MOBILE except aeronautical mobile Amateur applications Amateur applications Amateur 5.133B Amateur 5.133B Amateur 5.133B Amateur applications National Legislation: S.L.399.40. FIXED FIXED SRDs National Legislation: Decision 2006/771/EC as amended. FIXED FIXED FIXED MOBILE except aeronautical mobile MOBILE except aeronautical mobile MOBILE except aeronautical mobile MCA Decision: MCA/D/22/4662. FIXED FIXED SRDs National Legislation: S.L.399.40. MOBILE except aeronautical mobile MOBILE except aeronautical mobile MCA Decision: MCA/D/22/4662. FIXED FIXED SRDs National Legislation: S.L.399.40. European Legislation: S.L.399.40. European Legislation: Decision 2006/771/EC as amended. MOBILE except aeronautical mobile MCA Decision: SRDs

Frequency Band (kHz)	ITU Allocation and Footnotes (Relevant to Malta)	National Allocation and Footnotes	Major Utilisation	National and European legal instruments	Relevant CEPT and ITU deliverables and Notes
5450 - 5480	FIXED	FIXED			
	AERONAUTICAL MOBILE (OR)	AERONAUTICAL MOBILE (OR)	Aeronautical communications		
	LAND MOBILE	LAND MOBILE			
			SRDs	National Legislation: S.L.399.40. European Legislation: Decision 2006/771/EC as amended. MCA Decision: MCA/D/22-4662.	
5480 – 5680	AERONAUTICAL MOBILE (R)	AERONAUTICAL MOBILE (R)	Aeronautical communications		ITU RR Appendix 27. Telephony distress traffic and calling by rescue centres (5680 kHz).
			SRDs	National Legislation: S.L.399.40. European Legislation: Decision 2006/771/EC as amended. MCA Decision: MCA/D/22-4662.	
	5.111 5.115	5.111 5.115			

Frequency Band (kHz)	ITU Allocation and Footnotes (Relevant to Malta)	National Allocation and Footnotes	Major Utilisation	National and European legal instruments	Relevant CEPT and ITU deliverables and Notes
5680 – 5730	AERONAUTICAL MOBILE (OR)	AERONAUTICAL MOBILE (OR)	Aeronautical communications		ITU RR Appendix 26. Telephony distress traffic and calling by rescue centres (5680 kHz)
	5.111 5.115	5.111 5.115	SRDs	National Legislation: S.L.399.40. European Legislation: Decision 2006/771/EC as amended. MCA Decision: MCA/D/22-4662.	
5730 – 5900	FIXED	FIXED	Fixed links		
	LAND MOBILE	LAND MOBILE			
			SRDs	National Legislation: S.L.399.40. European Legislation: Decision 2006/771/EC as amended. MCA Decision: MCA/D/22-4662.	
5900 – 5950	BROADCASTING 5.134	BROADCASTING 5.134		National Legislation: Broadcasting Act (Chapter 350).	ITU RR Article 12.
	5.136	MLT02 5.136	SRDs	National Legislation: S.L.399.40. European Legislation: Decision 2006/771/EC as amended. MCA Decision: MCA/D/22-4662.	

Frequency Band (kHz)	ITU Allocation and Footnotes (Relevant to Malta)	National Allocation and Footnotes	Major Utilisation	National and European legal instruments	Relevant CEPT and ITU deliverables and Notes
5950 – 6200	BROADCASTING	BROADCASTING		National Legislation: Broadcasting Act (Chapter 350).	ITU RR Article 12.
		MLT02	SRDs	National Legislation: S.L.399.40. European Legislation: Decision 2006/771/EC as amended. MCA Decision: MCA/D/22-4662.	
6200 – 6525	MARITIME MOBILE 5.109 5.110 5.130 5.132 5.137A	MARITIME MOBILE 5.109 5.110 5.130 5.132 5.137A	Maritime communications		ITU RR Appendix 17. ITU RR Appendix 25. DSC calling (6312.5, 6313, 6313.5, 6331, 6331.5, 6332 kHz). DSC distress traffic (6312 kHz). MSI (6314 kHz). Radiotelephony distress and safety traffic (6215 kHz). Automatic connection system (6268 kHz). NAVDAT MSI (6337.5 kHz).
			SRDs	National Legislation: S.L.399.40. European Legislation: Decision 2006/771/EC as amended. MCA Decision: MCA/D/22-4662.	
	5.137	5.137			

Frequency Band (kHz)	ITU Allocation and Footnotes (Relevant to Malta)	National Allocation and Footnotes	Major Utilisation	National and European legal instruments	Relevant CEPT and ITU deliverables and Notes
6525 – 6685	AERONAUTICAL MOBILE (R)	AERONAUTICAL MOBILE (R)	Aeronautical communications		ITU RR Appendix 27.
			SRDs	National Legislation: S.L.399.40. European Legislation: Decision 2006/771/EC as amended. MCA Decision: MCA/D/22-4662.	
6685 - 6765	AERONAUTICAL MOBILE (OR)	AERONAUTICAL MOBILE (OR)	Aeronautical communications		ITU RR Appendix 26.
			SRDs	National Legislation: S.L.399.40. European Legislation: Decision 2006/771/EC as amended. MCA Decision: MCA/D/22-4662.	
6765 – 7000	FIXED	FIXED	Fixed links		
	MOBILE except aeronautical mobile (R)	Land mobile			
			SRDs	National Legislation: S.L.399.40. European Legislation: Decision 2006/771/EC as amended. MCA Decision: MCA/D/22-4662.	ISM applications (6765- 6795 kHz).
	5.138	5.138			

Frequency Band (kHz)	ITU Allocation and Footnotes (Relevant to Malta)	National Allocation and Footnotes	Major Utilisation	National and European legal instruments	Relevant CEPT and ITU deliverables and Notes
7000 – 7100	AMATEUR	AMATEUR	Amateur applications		
	AMATEUR-SATELLITE	AMATEUR-SATELLITE	Amateur applications	European legal instruments ur applications ur applications National Legislation: S.L.399.40. European Legislation: Decision 2006/771/EC as amended. MCA Decision: MCA/D/22-4662. ur applications Vational Legislation: S.L.399.40. European Legislation: Decision 2006/771/EC as amended. MCA Decision: MCA/D/22-4662. MCA Decision: MCA/D/22-4662. vave broadcasting	
			SRDs	S.L.399.40. European Legislation: Decision 2006/771/EC as amended. MCA Decision:	
7100 – 7200	AMATEUR	AMATEUR	Amateur applications		
			SRDs	S.L.399.40. European Legislation: Decision 2006/771/EC as amended. MCA Decision:	
7200 – 7300	BROADCASTING	BROADCASTING	Shortwave broadcasting (reception only)	Broadcasting Act (Chapter	ITU RR Article 12.
			SRDs	National Legislation: S.L.399.40. European Legislation:	
		MLT02			

Frequency Band (kHz)	ITU Allocation and Footnotes (Relevant to Malta)	National Allocation and Footnotes	Major Utilisation	National and European legal instruments	Relevant CEPT and ITU deliverables and Notes
7300 – 7400	BROADCASTING 5.134	BROADCASTING 5.134	Shortwave broadcasting (reception only)	National Legislation: Broadcasting Act (Chapter 350).	ITU RR Article 12.
	5.143 5.143B	MLT02 5.143 5.143B	SRDs	National Legislation: S.L.399.40. European Legislation: Decision 2006/771/EC as amended. MCA Decision: MCA/D/22-4662.	
7400 – 7450	BROADCASTING	BROADCASTING	Shortwave broadcasting (reception only)	National Legislation: Broadcasting Act (Chapter 350).	ITU RR Article 12.
	5.143B	MLT02 5.143B	SRDs	National Legislation: S.L.399.40. European Legislation: Decision 2006/771/EC as amended. MCA Decision: MCA/D/22-4662.	
7450 – 8100	FIXED	FIXED			
	MOBILE except aeronautical mobile (R)	MOBILE except aeronautical mobile (R)			
			SRDs	National Legislation: S.L.399.40. European Legislation: Decision 2006/771/EC as amended. MCA Decision: MCA/D/22-4662.	

Frequency Band (kHz)	ITU Allocation and Footnotes (Relevant to Malta)	National Allocation and Footnotes	Major Utilisation	National and European legal instruments	Relevant CEPT and ITU deliverables and Notes
8100 - 8195	FIXED	FIXED	Fixed links		
	MARITIME MOBILE	MARITIME MOBILE	Maritime communications		ITU RR Appendix 17.
			SRDs	National Legislation: S.L.399.40. European Legislation: Decision 2006/771/EC as amended. MCA Decision: MCA/D/22-4662.	
8195 – 8815	MARITIME MOBILE 5.109 5.110 5.132 5.137A 5.145	MARITIME MOBILE 5.109 5.110 5.132 5.137A 5.145	Maritime communications	MCA Decision:	ITU RR Appendix 17. ITU RR Appendix 25. DSC calling (8415, 8415.5, 8416, 8436.5, 8437, 8437.5 kHz). DSC distress traffic (8414.5 kHz). MSI (8416.5 kHz). Radiotelephony distress and safety (8291 kHz). Automatic connection system (8376.5 kHz). NAVDAT MSI (8443 kHz).
			SRDs	National Legislation: S.L.399.40. European Legislation: Decision 2006/771/EC as amended. MCA Decision: MCA/D/22-4662.	
	5.111	5.111			

Frequency Band (kHz)	ITU Allocation and Footnotes (Relevant to Malta)	National Allocation and Footnotes	Major Utilisation	National and European legal instruments	Relevant CEPT and ITU deliverables and Notes
8815 – 8965	AERONAUTICAL MOBILE (R)	AERONAUTICAL MOBILE (R)	Aeronautical communications		ITU RR Appendix 27.
			SRDs	National Legislation: S.L.399.40. European Legislation: Decision 2006/771/EC as amended. MCA Decision: MCA/D/22-4662.	
8965 - 9040	AERONAUTICAL MOBILE (OR)	AERONAUTICAL MOBILE (OR)	Aeronautical communications		ITU RR Appendix 26.
			SRDs	National Legislation: S.L.399.40. European Legislation: Decision 2006/771/EC as amended. MCA Decision: MCA/D/22-4662.	
9040 - 9305	FIXED	FIXED	Fixed links	Fixed links	
			SRDs	National Legislation: S.L.399.40. European Legislation: Decision 2006/771/EC as amended. MCA Decision: MCA/D/22-4662.	

Frequency Band (kHz)	ITU Allocation and Footnotes (Relevant to Malta)	National Allocation and Footnotes	Major Utilisation	National and European legal instruments	Relevant CEPT and ITU deliverables and Notes
9305 – 9355 FIXED	FIXED	FIXED			
	Radiolocation 5.145A	Radiolocation 5.145A			
			SRDs	S.L.399.40. European Legislation: Decision 2006/771/EC as amended. MCA Decision:	
9355 - 9400	FIXED	FIXED			
			SRDs	S.L.399.40. European Legislation: Decision 2006/771/EC as amended. MCA Decision:	
9400 – 9500	BROADCASTING 5.134	BROADCASTING 5.134	Shortwave broadcasting (reception only)	Broadcasting Act (Chapter	ITU RR Article 12.
			SRDs	S.L.399.40. European Legislation: Decision 2006/771/EC as amended. MCA Decision:	
	5.146	MLT02 5.146			

Frequency Band (kHz)	ITU Allocation and Footnotes (Relevant to Malta)	National Allocation and Footnotes	Major Utilisation	National and European legal instruments	Relevant CEPT and ITU deliverables and Notes
9500 – 9900	BROADCASTING	BROADCASTING	Shortwave broadcasting (reception only)	National Legislation: Broadcasting Act (Chapter 350).	ITU RR Article 12.
		MLT02	SRDs	National Legislation: S.L.399.40. European Legislation: Decision 2006/771/EC as amended. MCA Decision:	
	5.147	5.147		MCA/D/22-4662.	
9900 - 9995	FIXED	FIXED	Fixed links		
			SRDs	National Legislation: S.L.399.40. European Legislation: Decision 2006/771/EC as amended. MCA Decision: MCA/D/22-4662.	
9995 – 10003	STANDARD FREQUENCY AND TIME SIGNAL (10000 kHz)	STANDARD FREQUENCY AND TIME SIGNAL (10000 kHz)			
			SRDs	National Legislation: S.L.399.40. European Legislation: Decision 2006/771/EC as amended. MCA Decision: MCA/D/22-4662.	
	5.111	5.111			

Frequency Band (kHz)	ITU Allocation and Footnotes (Relevant to Malta)	National Allocation and Footnotes	Major Utilisation	National and European legal instruments	Relevant CEPT and ITU deliverables and Notes
10003 – 10005	STANDARD FREQUENCY AND TIME SIGNAL	STANDARD FREQUENCY AND TIME SIGNAL			
	Space Research	Space Research			
	5.111	5.111	SRDs	National Legislation: S.L.399.40. European Legislation: Decision 2006/771/EC as amended. MCA Decision: MCA/D/22-4662.	
10005 – 10100	AERONAUTICAL MOBILE (R)	AERONAUTICAL MOBILE (R)	Aeronautical communications		ITU RR Appendix 27.
10100 - 10150	5.111 FIXED	5.111 FIXED	SRDs	National Legislation: S.L.399.40. European Legislation: Decision 2006/771/EC as amended. MCA Decision: MCA/D/22-4662.	
	Amateur	Amateur	Amateur applications		
			SRDs	National Legislation: S.L.399.40. European Legislation: Decision 2006/771/EC as amended. MCA Decision: MCA/D/22-4662.	

Frequency Band (kHz)	ITU Allocation and Footnotes (Relevant to Malta)	National Allocation and Footnotes	Major Utilisation	National and European legal instruments	Relevant CEPT and ITU deliverables and Notes
10150 – 11175 FIXED MOBILE except aeronautical mo	FIXED	FIXED	Fixed links		
	MOBILE except aeronautical mobile (R)	MOBILE except aeronautical mobile (R)			
			SRDs	National Legislation: S.L.399.40. European Legislation: Decision 2006/771/EC as amended. MCA Decision: MCA/D/22-4662.	
11175 – 11275	AERONAUTICAL MOBILE (OR)	AERONAUTICAL MOBILE (OR)	Aeronautical communications		ITU RR Appendix 26.
			SRDs	National Legislation: S.L.399.40. European Legislation: Decision 2006/771/EC as amended. MCA Decision: MCA/D/22-4662.	
11275 – 11400	AERONAUTICAL MOBILE (R)	AERONAUTICAL MOBILE (R)	Aeronautical communications		ITU RR Appendix 27.
			SRDs	National Legislation: S.L.399.40. European Legislation: Decision 2006/771/EC as amended. MCA Decision: MCA/D/22-4662.	

Frequency Band (kHz)	ITU Allocation and Footnotes (Relevant to Malta)	National Allocation and Footnotes	Major Utilisation	National and European legal instruments	Relevant CEPT and ITU deliverables and Notes
11400 – 11600	FIXED	FIXED	Fixed links		
			SRDs	National Legislation: S.L.399.40.	
				European Legislation: Decision 2006/771/EC as amended.	
				MCA Decision: MCA/D/22-4662.	
11600 – 11650	BROADCASTING 5.134	BROADCASTING5 134	Shortwave broadcasting (reception only)	National Legislation: Broadcasting Act (Chapter 350).	ITU RR Article 12.
			SRDs	National Legislation: S.L.399.40. European Legislation: Decision 2006/771/EC as amended.	
	5.146	MLT02 5.146		MCA Decision: MCA/D/22-4662.	
11650 – 12050	BROADCASTING	BROADCASTING	Shortwave broadcasting (reception only)	National Legislation: Broadcasting Act (Chapter 350).	ITU RR Article 12.
			SRDs	National Legislation: S.L.399.40.	
				European Legislation: Decision 2006/771/EC as amended.	
				MCA Decision: MCA/D/22-4662.	
	5.147	MLT02 5.147			

Frequency Band (kHz)	ITU Allocation and Footnotes (Relevant to Malta)	National Allocation and Footnotes	Major Utilisation	National and European legal instruments	Relevant CEPT and ITU deliverables and Notes
12050 – 12100	BROADCASTING 5.134	BROADCASTING 5.134	Shortwave broadcasting (reception only)	National Legislation: Broadcasting Act (Chapter 350).	ITU RR Article 12.
	F 440	MLT02	SRDs	National Legislation: S.L.399.40. European Legislation: Decision 2006/771/EC as amended. MCA Decision:	
12100 – 12230	5.146 FIXED	5.146 FIXED	Fixed links	MCA/D/22-4662.	
			SRDs	National Legislation: S.L.399.40. European Legislation: Decision 2006/771/EC as amended. MCA Decision: MCA/D/22-4662.	

Frequency Band (kHz)	ITU Allocation and Footnotes (Relevant to Malta)	National Allocation and Footnotes	Major Utilisation	National and European legal instruments	Relevant CEPT and ITU deliverables and Notes
12230 – 13200	MARITIME MOBILE 5.109 5.110 5.132 5.137A 5.145	MARITIME MOBILE 5.109 5.110 5.132 5.137A 5.145	Maritime communications		ITU RR Appendix 17. ITU RR Appendix 25. DSC calling (12577.5, 12578, 12578.5, 12657, 12657.5, 12658 kHz). DSC distress traffic (12577 kHz). MSI (12579 kHz). Radiotelephony distress and safety traffic (12290 kHz). Automatic connection system (12520 kHz). NAVDAT MSI (12663.5 kHz).
			SRDs	National Legislation: S.L.399.40. European Legislation: Decision 2006/771/EC as amended. MCA Decision: MCA/D/22-4662.	
13200 – 13260	AERONAUTICAL MOBILE (OR)	AERONAUTICAL MOBILE (OR)	Aeronautical communications		ITU RR Appendix 26.
			SRDs	National Legislation: S.L.399.40. European Legislation: Decision 2006/771/EC as amended. MCA Decision: MCA/D/22-4662.	

Frequency Band (kHz)	ITU Allocation and Footnotes (Relevant to Malta)	National Allocation and Footnotes	Major Utilisation	National and European legal instruments	Relevant CEPT and ITU deliverables and Notes
13260 – 13360	AERONAUTICAL MOBILE (R)	AERONAUTICAL MOBILE (R)	Aeronautical communications		ITU RR Appendix 27.
			SRDs	National Legislation: S.L.399.40. European Legislation: Decision 2006/771/EC as amended. MCA Decision: MCA/D/22-4662.	
13360 – 13410	FIXED	FIXED	Fixed links		
	RADIO ASTRONOMY	RADIO ASTRONOMY			
	5.149	5.149	SRDs	National Legislation: S.L.399.40. European Legislation: Decision 2006/771/EC as amended. MCA Decision: MCA/D/22-4662.	
13410 – 13450	FIXED	FIXED			
	Mobile except aeronautical mobile (R)	Mobile except aeronautical mobile (R)			
			SRDs	National Legislation: S.L.399.40. European Legislation: Decision 2006/771/EC as amended. MCA Decision: MCA/D/22-4662.	

Frequency Band (kHz)	ITU Allocation and Footnotes (Relevant to Malta)	National Allocation and Footnotes	Major Utilisation	National and European legal instruments	Relevant CEPT and ITU deliverables and Notes
13450 – 13550	FIXED	FIXED			
	Mobile except aeronautical mobile (R)	Mobile except aeronautical mobile (R)			
	Radiolocation 5.132A	Radiolocation 5.132A	Oceanographic radars	National Logislation:	
			SRDs	National Legislation: S.L.399.40. European Legislation: Decision 2006/771/EC as amended. MCA Decision: MCA/D/22-4662.	
13550 – 13570	FIXED	MCA/D/22-4662. FIXED			
	Mobile except aeronautical mobile (R)	Mobile except aeronautical mobile (R)			
	5.150	5.150	SRDs	National Legislation: S.L.399.40. European Legislation: Decision 2006/771/EC as amended. MCA Decision: MCA/D/22-4662.	ISM band (13553-13567 kHz)
13570 – 13600	BROADCASTING 5.134	BROADCASTING 5.134	Shortwave broadcasting (reception only)	National Legislation: Broadcasting Act (Chapter 350).	ITU RR Article 12.
	5.151	MLT02 5.151	SRDs	 National Legislation: S.L.399.40. European Legislation: Decision 2006/771/EC as amended. MCA Decision: MCA/D/22-4662. 	

Frequency Band (kHz)	ITU Allocation and Footnotes (Relevant to Malta)	National Allocation and Footnotes	Major Utilisation	National and European legal instruments	Relevant CEPT and ITU deliverables and Notes
13600 – 13800	BROADCASTING	BROADCASTING	Shortwave broadcasting (reception only)	National Legislation: Broadcasting Act (Chapter 350).	ITU RR Article 12.
		MLT02	SRDs	National Legislation: S.L.399.40. European Legislation: Decision 2006/771/EC as amended. MCA Decision: MCA/D/22-4662.	
13800 – 13870	BROADCASTING 5.134	BROADCASTING 5.134	Shortwave broadcasting (reception only)	National Legislation: Broadcasting Act (Chapter 350).	ITU RR Article 12.
	5.151	MLT02 5.151	SRDs	National Legislation: S.L.399.40. European Legislation: Decision 2006/771/EC as amended. MCA Decision: MCA/D/22-4662.	
13870 - 14000	FIXED	FIXED	Fixed links		
	Mobile except aeronautical mobile (R)	Mobile except aeronautical mobile (R)			
			SRDs	National Legislation: S.L.399.40. European Legislation: Decision 2006/771/EC as amended. MCA Decision: MCA/D/22-4662.	

Frequency Band (kHz)	ITU Allocation and Footnotes (Relevant to Malta)	National Allocation and Footnotes	Major Utilisation	National and European legal instruments	Relevant CEPT and ITU deliverables and Notes
14000 – 14250	AMATEUR	AMATEUR	Amateur applications		
	AMATEUR-SATELLITE	AMATEUR-SATELLITE	Amateur applications		
			SRDs	National Legislation: S.L.399.40. European Legislation: Decision 2006/771/EC as amended. MCA Decision: MCA/D/22-4662.	
14250 – 14350	AMATEUR	AMATEUR	Amateur applications		
			SRDs	National Legislation: S.L.399.40. European Legislation: Decision 2006/771/EC as amended. MCA Decision: MCA/D/22-4662.	
14350 – 14990	FIXED	FIXED	Fixed links		
	Mobile except aeronautical mobile (R)	Mobile except aeronautical mobile (R)			
			SRDs	 National Legislation: S.L.399.40. European Legislation: Decision 2006/771/EC as amended. MCA Decision: MCA/D/22-4662. 	

Frequency Band (kHz)	ITU Allocation and Footnotes (Relevant to Malta)	National Allocation and Footnotes	Major Utilisation	National and European legal instruments	Relevant CEPT and ITU deliverables and Notes
14990 – 15005	STANDARD FREQUENCY AND TIME SIGNAL (15 000 kHz)	STANDARD FREQUENCY AND TIME SIGNAL (15 000 kHz)			
	5.111	5.111	SRDs	National Legislation: S.L.399.40. European Legislation: Decision 2006/771/EC as amended. MCA Decision: MCA/D/22-4662.	
15005 – 15010	STANDARD FREQUENCY AND TIME SIGNAL	STANDARD FREQUENCY AND TIME SIGNAL			
	Space Research	Space Research			
			SRDs	National Legislation: S.L.399.40. European Legislation: Decision 2006/771/EC as amended. MCA Decision: MCA/D/22-4662.	
15010 – 15100	AERONAUTICAL MOBILE (OR)	AERONAUTICAL MOBILE (OR)	Aeronautical communications		ITU RR Appendix 26.
			SRDs	National Legislation: S.L.399.40. European Legislation: Decision 2006/771/EC as amended. MCA Decision: MCA/D/22-4662.	

Frequency Band (kHz)	ITU Allocation and Footnotes (Relevant to Malta)	National Allocation and Footnotes	Major Utilisation	National and European legal instruments	Relevant CEPT and ITU deliverables and Notes
15100 – 15600	BROADCASTING	BROADCASTING	Shortwave broadcasting (reception only)	National Legislation: Broadcasting Act (Chapter 350).	ITU RR Article 12.
		MLT02	SRDs	National Legislation: S.L.399.40. European Legislation: Decision 2006/771/EC as amended. MCA Decision: MCA/D/22-4662.	
15600 – 15800	BROADCASTING 5.134	BROADCASTING 5.134	Shortwave broadcasting (reception only)	National Legislation: Broadcasting Act (Chapter 350).	ITU RR Article 12.
		MLT02	SRDs	National Legislation S.L.399.40. European Legislation: Decision 2006/771/EC as amended. MCA Decision:	
	5.146	5.146		MCA/D/22-4662.	
15800 – 16100	FIXED	FIXED			
			SRDs	National Legislation: S.L.399.40. European Legislation: Decision 2006/771/EC as amended. MCA Decision: MCA/D/22-4662.	

Frequency Band (kHz)	ITU Allocation and Footnotes (Relevant to Malta)	National Allocation and Footnotes	Major Utilisation	National and European legal instruments	Relevant CEPT and ITU deliverables and Notes
	FIXED	FIXED			
	Radiolocation 5.145A				
			SRDs	National Legislation: S.L.399.40. European Legislation: Decision 2006/771/EC as amended. MCA Decision: MCA/D/22-4662.	
16200 – 16360	FIXED	FIXED	Fixed links		
			SRDs	National Legislation: S.L.399.40. European Legislation: Decision 2006/771/EC as amended. MCA Decision: MCA/D/22-4662.	

Frequency Band (kHz)	ITU Allocation and Footnotes (Relevant to Malta)	National Allocation and Footnotes	Major Utilisation	National and European legal instruments	Relevant CEPT and ITU deliverables and Notes
16360 – 17410	MARITIME MOBILE 5.109 5.110 5.132 5.137A 5.145	MARITIME MOBILE 5.109 5.110 5.132 5.137A 5.145	Maritime communications		ITU RR Appendix 17. ITU RR Appendix 25. DSC calling (16805, 16805.5, 16806, 16903, 16903.5, 16904 kHz). DSC distress traffic (16804.5 kHz). MSI (16806.5 kHz). Radiotelephony distress and safety traffic (16420 kHz). Automatic connection system(16695 kHz). NAVDAT MSI (16909.5 kHz).
			SRDs	National Legislation: S.L.399.40. European Legislation: Decision 2006/771/EC as amended. MCA Decision:	
17410 – 17480	FIXED	FIXED	Fixed links	MCA/D/22-4662.	
			SRDs	National Legislation: S.L.399.40. European Legislation: Decision 2006/771/EC as amended. MCA Decision: MCA/D/22-4662.	

Frequency Band (kHz)	ITU Allocation and Footnotes (Relevant to Malta)	National Allocation and Footnotes	Major Utilisation	National and European legal instruments	Relevant CEPT and ITU deliverables and Notes
17480 – 17550	BROADCASTING 5.134	BROADCASTING 5.134	Shortwave broadcasting (reception only)	National Legislation: Broadcasting Act (Chapter 350).	ITU RR Article 12.
	5.146	MLT02 5.146	SRDs	National Legislation: S.L.399.40. European Legislation: Decision 2006/771/EC as amended. MCA Decision: MCA/D/22-4662.	
17550 – 17900	BROADCASTING	BROADCASTING	Shortwave broadcasting (reception only)	National Legislation: Broadcasting Act (Chapter 350).	ITU RR Article 12.
		MLT02	SRDs	National Legislation: S.L.399.40. European Legislation: Decision 2006/771/EC as amended. MCA Decision: MCA/D/22-4662.	
17900 – 17970	AERONAUTICAL MOBILE (R)	AERONAUTICAL MOBILE (R)	Aeronautical communications		ITU RR Appendix 27.
			SRDs	National Legislation: S.L.399.40. European Legislation: Decision 2006/771/EC as amended. MCA Decision: MCA/D/22-4662.	

Frequency Band (kHz)	ITU Allocation and Footnotes (Relevant to Malta)	National Allocation and Footnotes	Major Utilisation	National and European legal instruments	Relevant CEPT and ITU deliverables and Notes
17970 – 18030	AERONAUTICAL MOBILE (OR)	AERONAUTICAL MOBILE (OR)	Aeronautical communications		ITU RR Appendix 26.
			SRDs	National Legislation: S.L.399.40. European Legislation: Decision 2006/771/EC as amended. MCA Decision:	
				MCA/D/22-4662.	
18030 – 18052	FIXED	FIXED	Fixed links		
			SRDs	National Legislation: S.L.399.40. European Legislation: Decision 2006/771/EC as amended.	
				MCA Decision: MCA/D/22-4662.	
18052 – 18068	FIXED	FIXED	Fixed links		
	Space Research	Space Research			
			SRDs	National Legislation: S.L.399.40. European Legislation: Decision 2006/771/EC as amended. MCA Decision: MCA/D/22-4662.	

Frequency Band (kHz)	ITU Allocation and Footnotes (Relevant to Malta)	National Allocation and Footnotes	Major Utilisation	National and European legal instruments	Relevant CEPT and ITU deliverables and Notes
18068 – 18168	AMATEUR	AMATEUR	Amateur applications		
	AMATEUR-SATELLITE	AMATEUR-SATELLITE			
			SRDs	National Legislation: S.L.399.40. European Legislation: Decision 2006/771/EC as amended. MCA Decision: MCA/D/22-4662.	
18168 – 18780	FIXED	FIXED	Fixed links		
	Mobile except aeronautical mobile	Mobile except aeronautical mobile	Maritime communications		
			SRDs	National Legislation: S.L.399.40. European Legislation: Decision 2006/771/EC as amended. MCA Decision: MCA/D/22-4662.	
18780 – 18900	MARITIME MOBILE	MARITIME MOBILE	Maritime communications	S.L.399.40. European Legislation: Decision 2006/771/EC as amended. MCA Decision: MCA/D/22-4662. National Legislation: S.L.399.40. European Legislation: Decision 2006/771/EC as amended. MCA Decision:	ITU RR Appendix 17. DSC calling (18898.5, 18899, 18899.5 kHz).
			SRDs	S.L.399.40. European Legislation: Decision 2006/771/EC as amended. MCA Decision:	

Frequency Band (kHz)	ITU Allocation and Footnotes (Relevant to Malta)	National Allocation and Footnotes	Major Utilisation	National and European legal instruments	Relevant CEPT and ITU deliverables and Notes
18900 – 19020	BROADCASTING 5.134	BROADCASTING 5.134	Shortwave broadcasting (reception only)	National Legislation: Broadcasting Act (Chapter 350).	ITU RR Article 12.
		MLT02	SRDs	National Legislation: S.L.399.40. European Legislation: Decision 2006/771/EC as amended. MCA Decision:	
	5.146	5.146		MCA/D/22-4662.	
19020 – 19680	FIXED	FIXED	Fixed links		
			SRDs	National Legislation: S.L.399.40. European Legislation: Decision 2006/771/EC as amended. MCA Decision: MCA/D/22-4662.	
19680 – 19800	MARITIME MOBILE 5.132	MARITIME MOBILE 5.132	Maritime communications		ITU RR Appendix 17. ITU RR Appendix 25. DSC calling (19703.5, 19704, 19704.5 kHz). MSI (19680.5 kHz).
			SRDs	National Legislation: S.L.399.40. European Legislation: Decision 2006/771/EC as amended. MCA Decision: MCA/D/22-4662.	

Frequency Band (kHz)	ITU Allocation and Footnotes (Relevant to Malta)	National Allocation and Footnotes	Major Utilisation	National and European legal instruments	Relevant CEPT and ITU deliverables and Notes
19800 – 19990	FIXED	FIXED	Fixed links		
			SRDs	National Legislation: S.L.399.40.	
				European Legislation: Decision 2006/771/EC as amended.	
				MCA Decision: MCA/D/22-4662.	
19990 – 19995	STANDARD FREQUENCY AND TIME SIGNAL	STANDARD FREQUENCY AND TIME SIGNAL			
	Space Research	Space Research			
19995 – 20010	5.111 STANDARD FREQUENCY AND TIME	5.111 STANDARD FREQUENCY AND TIME	SRDs	National Legislation: S.L.399.40. European Legislation: Decision 2006/771/EC as amended. MCA Decision: MCA/D/22-4662.	
19995 - 20010	STANDARD FREQUENCY AND TIME SIGNAL (20 000 kHz)	STANDARD FREQUENCY AND TIME SIGNAL (20 000 kHz)			
			SRDs	National Legislation: S.L.399.40. European Legislation: Decision 2006/771/EC as amended. MCA Decision: MCA/D/22-4662.	
	5.111	5.111			

Frequency Band (kHz)	ITU Allocation and Footnotes (Relevant to Malta)	National Allocation and Footnotes	Major Utilisation	National and European legal instruments	Relevant CEPT and ITU deliverables and Notes
20010 – 21000	FIXED	FIXED	Fixed links		
	Mobile	Mobile			
			SRDs	National Legislation: S.L.399.40. European Legislation: Decision 2006/771/EC as amended. MCA Decision: MCA/D/22-4662.	
21000 - 21450	AMATEUR	AMATEUR	Amateur applications		
	AMATEUR-SATELLITE	AMATEUR-SATELLITE	Amateur applications		
			SRDs	National Legislation: S.L.399.40. European Legislation: Decision 2006/771/EC as amended. MCA Decision: MCA/D/22-4662.	
21450 – 21850	BROADCASTING	BROADCASTING	Shortwave broadcasting (reception only)	National Legislation: Broadcasting Act (Chapter 350).	ITU RR Article 12.
		MLT02	SRDs	National Legislation: S.L.399.40. European Legislation: Decision 2006/771/EC as amended. MCA Decision: MCA/D/22-4662. National Legislation: S.L.399.40. European Legislation: S.L.399.40. European Legislation: Decision 2006/771/EC as amended. MCA Decision: MCA/D/22-4662. MCA Decision: MCA/D/22-4662. National Legislation: Broadcasting Act (Chapter	

Frequency Band (kHz)	ITU Allocation and Footnotes (Relevant to Malta)	National Allocation and Footnotes	Major Utilisation	National and European legal instruments	Relevant CEPT and ITU deliverables and Notes
21850 – 21870	FIXED	FIXED			
			SRDs	National Legislation: S.L.399.40.	
				European Legislation: Decision 2006/771/EC as amended.	
				MCA Decision: MCA/D/22-4662.	
21870 – 21924	FIXED 5.155B	FIXED 5.155B			
			SRDs	National Legislation: S.L.399.40. European Legislation: Decision 2006/771/EC as amended.	
				MCA Decision: MCA/D/22-4662.	
21924 – 22000	AERONAUTICAL MOBILE (R)	AERONAUTICAL MOBILE (R)	Aeronautical communications		ITU RR Appendix 27.
			SRDs	National Legislation: S.L.399.40. European Legislation: Decision 2006/771/EC as amended. MCA Decision: MCA/D/22-4662.	

Frequency Band (kHz)	ITU Allocation and Footnotes (Relevant to Malta)	National Allocation and Footnotes	Major Utilisation	National and European legal instruments	Relevant CEPT and ITU deliverables and Notes
22000 – 22855	MARITIME MOBILE 5.132 5.137A	MARITIME MOBILE 5.132 5.137A	Maritime communications		ITU RR Appendix 17. ITU RR Appendix 25. DSC calling (22374.5, 22375, 22375.5, 22444, 22444.5, 22445 kHz). MSI (22376 kHz). NAVDAT MSI (22450.5 kHz)/
			SRDs	National Legislation: S.L.399.40. European Legislation: Decision 2006/771/EC as amended. MCA Decision: MCA/D/22-4662.	
22855 – 23000	FIXED	FIXED	Fixed links		
			SRDs	National Legislation: S.L.399.40. European Legislation: Decision 2006/771/EC as amended. MCA Decision: MCA/D/22-4662.	

Frequency Band (kHz)	ITU Allocation and Footnotes (Relevant to Malta)	National Allocation and Footnotes	Major Utilisation	National and European legal instruments	Relevant CEPT and ITU deliverables and Notes
23000 - 23200	FIXED	FIXED			
	Mobile except aeronautical mobile (R)	Mobile except aeronautical mobile (R)			
			SRDs	National Legislation: S.L.399.40. European Legislation: Decision 2006/771/EC as amended. MCA Decision: MCA/D/22-4662.	
23200 - 23350	FIXED 5.156A	FIXED 5.156A			
	AERONAUTICAL MOBILE (OR)	AERONAUTICAL MOBILE (OR)			
			SRDs	National Legislation: S.L.399.40. European Legislation: Decision 2006/771/EC as amended. MCA Decision: MCA/D/22-4662.	
23350 - 24000	FIXED	FIXED	Fixed links		
	MOBILE except aeronautical mobile 5.157	MOBILE except aeronautical mobile 5.157			
			SRDs	National Legislation: S.L.399.40. European Legislation: Decision 2006/771/EC as amended. MCA Decision: MCA/D/22-4662.	

Frequency Band (kHz)	ITU Allocation and Footnotes (Relevant to Malta)	National Allocation and Footnotes	Major Utilisation	National and European legal instruments	Relevant CEPT and ITU deliverables and Notes
24000 – 24450	FIXED	FIXED			
	LAND MOBILE	LAND MOBILE			
			SRDs	National Legislation: S.L.399.40. European Legislation: Decision 2006/771/EC as amended. MCA Decision: MCA/D/22-4662.	
24450 - 24600	FIXED	FIXED			
	LAND MOBILE	LAND MOBILE			
	Radiolocation 5.132A	Radiolocation 5.132A			
			SRDs	National Legislation: S.L.399.40. European Legislation: Decision 2006/771/EC as amended. MCA Decision: MCA/D/22-4662.	
24600 – 24890	FIXED	FIXED			
	LAND MOBILE	LAND MOBILE			
			SRDs	National Legislation: S.L.399.40. European Legislation: Decision 2006/771/EC as amended. MCA Decision: MCA/D/22-4662.	

Frequency Band (kHz)	ITU Allocation and Footnotes (Relevant to Malta)	National Allocation and Footnotes	Major Utilisation	National and European legal instruments	Relevant CEPT and ITU deliverables and Notes
24890 - 24990	AMATEUR	AMATEUR	Amateur applications		
	AMATEUR-SATELLITE	AMATEUR-SATELLITE	Amateur applications		
			SRDs	National Legislation: S.L.399.40. European Legislation: Decision 2006/771/EC as amended. MCA Decision: MCA/D/22-4662.	
24990 – 25005	STANDARD FREQUENCY AND TIME SIGNAL (25 000 kHz)	STANDARD FREQUENCY AND TIME SIGNAL (25 000 kHz)			
			SRDs	National Legislation: S.L.399.40. European Legislation: Decision 2006/771/EC as amended. MCA Decision: MCA/D/22-4662.	
25005 – 25010	STANDARD FREQUENCY AND TIME SIGNAL	STANDARD FREQUENCY AND TIME SIGNAL			
	Space Research	Space Research			
			SRDs	National Legislation: S.L.399.40. European Legislation: Decision 2006/771/EC as amended. MCA Decision: MCA/D/22-4662.	

Frequency Band (kHz)	ITU Allocation and Footnotes (Relevant to Malta)	National Allocation and Footnotes	Major Utilisation	National and European legal instruments	Relevant CEPT and ITU deliverables and Notes
25010 – 25070	FIXED	FIXED			
	MOBILE except aeronautical mobile	MOBILE except aeronautical mobile			
			SRDs	National Legislation: S.L.399.40. European Legislation: Decision 2006/771/EC as amended. MCA Decision: MCA/D/22-4662.	
25070 – 25210	MARITIME MOBILE	MARITIME MOBILE	Maritime communications		ITU RR Appendix 17. DSC calling (25208.5, 25209, 25209.5 kHz).
			SRDs	National Legislation: S.L.399.40. European Legislation: Decision 2006/771/EC as amended. MCA Decision: MCA/D/22-4662.	
25210 - 25550	FIXED	FIXED			
	MOBILE except aeronautical mobile	MOBILE except aeronautical mobile			
			SRDs	National Legislation: S.L.399.40. European Legislation: Decision 2006/771/EC as amended. MCA Decision: MCA/D/22-4662.	

Frequency Band (kHz)	ITU Allocation and Footnotes (Relevant to Malta)	National Allocation and Footnotes	Major Utilisation	National and European legal instruments	Relevant CEPT and ITU deliverables and Notes
25550 - 25670	RADIO ASTRONOMY	RADIO ASTRONOMY			
	5.149	5.149	SRDs	National Legislation: S.L.399.40. European Legislation: Decision 2006/771/EC as amended. MCA Decision: MCA/D/22-4662.	
25670 – 26100	BROADCASTING	BROADCASTING	Shortwave broadcasting (reception only)	National Legislation: Broadcasting Act (Chapter 350).	ITU RR Article 12.
		MLT02	SRDs	National Legislation: S.L.399.40. European Legislation: Decision 2006/771/EC as amended. MCA Decision: MCA/D/22-4662.	
26100 – 26175	MARITIME MOBILE 5.132	MARITIME MOBILE 5.132	Maritime communications		ITU RR Appendix 17. ITU RR Appendix 25. DSC calling (26121, 26121.5, 26122 kHz). MSI (26100.5 kHz).
			SRDs	National Legislation: S.L.399.40. European Legislation: Decision 2006/771/EC as amended. MCA Decision: MCA/D/22-4662.	

Frequency Band (kHz)	ITU Allocation and Footnotes (Relevant to Malta)	National Allocation and Footnotes	Major Utilisation	National and European legal instruments	Relevant CEPT and ITU deliverables and Notes
26175 – 26200	FIXED	FIXED			
	MOBILE except aeronautical mobile	MOBILE except aeronautical mobile			
			SRDs	National Legislation: S.L.399.40. European Legislation: Decision 2006/771/EC as amended. MCA Decision: MCA/D/22-4662.	
26200 - 26350	FIXED	FIXED			
	MOBILE except aeronautical mobile	MOBILE except aeronautical mobile			
	Radiolocation 5.132A	Radiolocation 5.132A			
			SRDs	National Legislation: S.L.399.40. European Legislation: Decision 2006/771/EC as amended. MCA Decision: MCA/D/22-4662.	

Frequency Band (kHz)	ITU Allocation and Footnotes (Relevant to Malta)	National Allocation and Footnotes	Major Utilisation	National and European legal instruments	Relevant CEPT and ITU deliverables and Notes
26350 - 27500	FIXED	FIXED			
	MOBILE except aeronautical mobile	MOBILE except aeronautical mobile	CB radio (26960-27410 kHz)	National Legislation: S.L.399.40.	ECC Dec (11)03.
			Paging (private, on-site, 26975-27225 kHz)		
			SRDs	National Legislation: S.L.399.40.	ISM band (26957- 27283 kHz).
				European Legislation: Decision 2006/771/EC as amended.	
	5.150	5.150		MCA Decision: MCA/D/22-4662.	

Part B:

Radio Spectrum from 27 500 kHz to 10 000 MHz

Frequency Band (MHz)	ITU Allocations and Footnotes (Relevant to Malta)	National Allocations and Footnotes	Major Utilisation	National and European legal instrument	Relevant CEPT and ITU deliverables and Notes
27.5 – 28	METEOROLOGICAL AIDS	METEOROLOGICAL AIDS			
	FIXED	FIXED			
М	MOBILE	MOBILE			
	SRDs	National Legislation: S.L.399.40. European Legislation: Decision 2006/771/EC as amended. MCA Decision: MCA/D/22-4662.			
		MLT01	UWB	European Legislation: Decision (EU) 2024/340. MCA Decision: MCA/D/22-4662.	
28 – 29.7	AMATEUR	AMATEUR	Amateur applications		
	AMATEUR-SATELLITE	AMATEUR-SATELLITE	Amateur applications		
			SRDs	National Legislation: S.L.399.40. European Legislation: Decision 2006/771/EC as amended. MCA Decision: MCA/D/22-4662.	

Frequency Band (MHz)	ITU Allocations and Footnotes (Relevant to Malta)	National Allocations and Footnotes	Major Utilisation	National and European legal instrument	Relevant CEPT and ITU deliverables and Notes
29.7 – 30.005	FIXED				
	MOBILE	MOBILE			
		MLT04	SRDs Wireless audio PMSE equipment	National Legislation: S.L.399.40. European Legislation: Decision 2006/771/EC as amended. MCA Decision: MCA/D/22-4662.	ECC Dec (06)08.
30.005 - 30.01	SPACE OPERATION (satellite identification)				
	FIXED				
	MOBILE	MOBILE			
	SPACE RESEARCH				
			SRDs	National Legislation: S.L.399.40. European Legislation: Decision 2006/771/EC as amended. MCA Decision: MCA/D/22-4662.	
			Wireless audio PMSE equipment	National Legislation: S.L.399.40.	ERC Rec 70-03.

Frequency Band (MHz)	ITU Allocations and Footnotes (Relevant to Malta)	National Allocations and Footnotes	Major Utilisation	National and European legal instrument	Relevant CEPT and ITU deliverables and Notes
30.01 – 37.5	FIXED				
	MOBILE	MOBILE			
			Iegal instrument SRDs National Legislation: S.L.399.40. European Legislation: Decision 2006/771/EC as amended. European Legislation: Decision 2006/771/EC as amended. Wireless audio PMSE equipment National Legislation: S.L.399.40. y SRDs European Legislation: S.L.399.40. y SRDs European Legislation: S.L.399.40. y SRDs European Legislation: Decision 2006/771/EC as amended. Wireless audio PMSE equipment National Legislation: Decision 2006/771/EC as amended. Wireless audio PMSE equipment National Legislation: Decision 2006/771/EC as amended. SRDs European Legislation: S.L.399.40. SRDs European Legislation: S.L.399.40.	ERC Rec 70-03. ERC Dec (01)11 (limited to the band 34.995- 35.225 MHz).	
					ERC Rec 70-03.
37.5 – 38.25	FIXED				
	MOBILE	MOBILE			
	Radio astronomy	Radio astronomy			
			SRDs	Decision 2006/771/EC as amended. MCA Decision:	
	5.149	5.149			ERC Rec 70-03.
38.25 – 39	FIXED				
	MOBILE				
			SRDs	Decision 2006/771/EC as amended. MCA Decision:	
			Wireless audio PMSE equipment	National Legislation: S.L.399.40.	ERC Rec 70-03.

Frequency Band (MHz)	ITU Allocations and Footnotes (Relevant to Malta)	National Allocations and Footnotes	Major Utilisation	National and European legal instrument	Relevant CEPT and ITU deliverables and Notes
39 – 39.5	FIXED				
	MOBILE	MOBILE			
	Radiolocation 5.132A	Radiolocation 5.132A			
	Decisio amende MCA Dec	European Legislation: Decision 2006/771/EC as amended. MCA Decision: MCA/D/22-4662.			
			Wireless audio PMSE equipment	National Legislation: S.L.399.40.	ERC Rec 70-03.
39.5 – 39.986	FIXED	MOBILE			
	MOBILE				
			SRDs Wireless audio PMSE equipment	European Legislation: Decision 2006/771/EC as amended. MCA Decision:	
			Wireless audio PMSE equipment	National Legislation: S.L.399.40.	ERC Rec 70-03.
39.986 - 40.00	FIXED				
	MOBILE	MOBILE		Decision 2006/771/EC as amended. MCA Decision: MCA/D/22-4662. PMSE National Legislation: S.L.399.40. PMSE European Legislation: Decision 2006/771/EC as amended. MCA Decision: MCA/D/22-4662. PMSE National Legislation: S.L.399.40. European Legislation: MCA/D/22-4662. PMSE National Legislation: S.L.399.40. European Legislation: MCA/D/22-4662.	
	Space research	Space research			
			SRDs	Decision 2006/771/EC as amended. MCA Decision:	
			Wireless audio PMSE equipment		ERC Rec 70-03.

Frequency Band (MHz)	ITU Allocations and Footnotes (Relevant to Malta)	National Allocations and Footnotes	Major Utilisation	National and European legal instrument	Relevant CEPT and ITU deliverables and Notes
40.00 – 40.02	FIXED				
	MOBILE	MOBILE			
	Earth exploration-satellite (active) 5.159A				
	Space research	Space research			
			SRDs	European Legislation: Decision 2006/771/EC as amended. MCA Decision: MCA/D/22-4662.	
			Wireless audio PMSE equipment	National Legislation: S.L.399.40.	ERC Rec 70-03.
40.02 - 40.98	FIXED				
	MOBILE	MOBILE			
	Earth exploration-satellite (active) 5.159A				
			SRDs	European Legislation: Decision 2006/771/EC as amended. MCA Decision: MCA/D/22-4662.	ISM band (40.66- 40.7 MHz). ERC Dec (01)12. ERC Rec 70-03.
	5.150	5.150	Wireless audio PMSE equipment	National Legislation: S.L.399.40.	ERC Rec 70-03.
40.98 – 41.015	FIXED				
	MOBILE	MOBILE			
	Earth exploration-satellite (active) 5.159A				
	Space research	Space research			
			SRDs	European Legislation: Decision 2006/771/EC as amended.	
				MCA Decision: MCA/D/22-4662.	

Frequency Band (MHz)	ITU Allocations and Footnotes (Relevant to Malta)	National Allocations and Footnotes	Major Utilisation	National and European legal instrument	Relevant CEPT and ITU deliverables and Notes
41.015 – 42	FIXED				
	MOBILE	MOBILE			
	Earth exploration-satellite (active) 5.159A				
			SRDs	National Legislation: S.L.399.40. European Legislation:	
				Decision 2006/771/EC as amended.	
				MCA Decision: MCA/D/22-4662.	
42 – 42.5	FIXED				
	MOBILE	MOBILE			
	Earth exploration-satellite (active) 5.159A				
	Radiolocation 5.132A	Radiolocation 5.132A			
			SRDs	National Legislation: S.L.399.40. European Legislation: Decision 2006/771/EC as amended.	
	5.161B	5.161B		MCA Decision: MCA/D/22-4662.	
42.5 – 44	FIXED				
	MOBILE	MOBILE			
	Earth exploration-satellite (active) 5.159A				
	·······		SRDs	European Legislation: Decision 2006/771/EC as amended.	
				MCA Decision: MCA/D/22-4662.	

Frequency Band (MHz)	ITU Allocations and Footnotes (Relevant to Malta)	National Allocations and Footnotes	Major Utilisation	National and European legal instrument	Relevant CEPT and ITU deliverables and Notes
44 – 47	FIXED				
	MOBILE	MOBILE			
	Earth exploration-satellite (active) 5.159A				
	5.162A		SRDs	European Legislation: Decision 2006/771/EC as amended. MCA Decision: MCA/D/22-4662.	
47 – 50	BROADCASTING				
	Earth exploration-satellite (active) 5.159A				
		LAND MOBILE			Rec T/R 25-08.
	5.162A 5.164	5.164	SRDs	European Legislation: Decision 2006/771/EC as amended. MCA Decision: MCA/D/22-4662.	
50 – 52	BROADCASTING				
	Amateur 5.166B 5.169B	Amateur 5.166B 5.169B	Amateur applications		
		LAND MOBILE			
			SRDs	European Legislation: Decision 2006/771/EC as amended. MCA Decision: MCA/D/22-4662.	
	5.162A 5.164	5.164			

Frequency Band (MHz)	ITU Allocations and Footnotes (Relevant to Malta)	National Allocations and Footnotes	Major Utilisation	National and European legal instrument	Relevant CEPT and ITU deliverables and Notes
52 – 54	BROADCASTING				
		LAND MOBILE			Rec T/R 25-08 (single frequency applications).
			SRDs	European Legislation: Decision 2006/771/EC as amended.	
	5.162A 5.164 5.169B	5.164 5.169B		MCA Decision: MCA/D/22-4662.	
54 – 61	BROADCASTING				
		LAND MOBILE			Rec T/R 25-08 (paired with 61-68 MHz).
			SRDs	European Legislation: Decision 2006/771/EC as amended.	
	5.162A 5.164 5.169B	5.164 5.169B		MCA Decision: MCA/D/22-4662.	
61 – 68	BROADCASTING				
		LAND MOBILE			Rec T/R 25-08 (paired with 54-61 MHz).
			SRDs	European Legislation: Decision 2006/771/EC as amended.	
				MCA Decision: MCA/D/22-4662.	
	5.162A 5.164 5.169B	5.164 5.169B			

Frequency Band (MHz)	ITU Allocations and Footnotes (Relevant to Malta)	National Allocations and Footnotes	Major Utilisation	National and European legal instrument	Relevant CEPT and ITU deliverables and Notes
68 – 74.8	FIXED				
	MOBILE except aeronautical mobile	MOBILE except aeronautical mobile	PMR		Rec T/R 25-08 (paired with 77.8-84.6 MHz).
		Amateur			Limited to the band 70- 70.5 MHz.
			SRDs	European Legislation: Decision 2006/771/EC as amended.	
	5.149	5.149		MCA Decision: MCA/D/22-4662.	
74.8 – 75.2	AERONAUTICAL RADIONAVIGATION	AERONAUTICAL RADIONAVIGATION			
			SRDs	European Legislation: Decision 2006/771/EC as amended.	
	5.180	5.180		MCA Decision: MCA/D/22-4662.	
75.2 – 77.7	FIXED				
	MOBILE except aeronautical mobile	MOBILE	PMR		Rec T/R 25-08 (paired with 85-87.5 MHz).
			SRDs	European Legislation: Decision 2006/771/EC as amended.	
				MCA Decision: MCA/D/22-4662.	

Frequency Band (MHz)	ITU Allocations and Footnotes (Relevant to Malta)	National Allocations and Footnotes	Major Utilisation	National and European legal instrument	Relevant CEPT and ITU deliverables and Notes
77.7 – 77.8	FIXED				
	MOBILE except aeronautical mobile	MOBILE			Rec T/R 25-08 (single frequency operation).
			SRDs	European Legislation: Decision 2006/771/EC as amended. MCA Decision: MCA/D/22-4662.	
77.8 – 84.6	FIXED				
	MOBILE except aeronautical mobile	MOBILE			Rec T/R 25-08 (paired with 68-74.8 MHz).
			SRDs	European Legislation: Decision 2006/771/EC as amended.	
				MCA Decision: MCA/D/22-4662.	
84.6 - 85	FIXED				
	MOBILE except aeronautical mobile	MOBILE			Rec T/R 25-08 (single frequency operation).
			SRDs	European Legislation: Decision 2006/771/EC as amended.	
				MCA Decision: MCA/D/22-4662.	

Frequency Band (MHz)	ITU Allocations and Footnotes (Relevant to Malta)	National Allocations and Footnotes	Major Utilisation	National and European legal instrument	Relevant CEPT and ITU deliverables and Notes
85 - 87.5	FIXED				
	MOBILE except aeronautical mobile	MOBILE			Rec T/R 25-08 (paired with 75.2-77.7 MHz).
			SRDs	European Legislation: Decision 2006/771/EC as amended.	
				MCA Decision: MCA/D/22-4662.	
87.5 – 100	BROADCASTING	BROADCASTING	Broadcasting (FM Sound)	National Legislation: Broadcasting Act (Chapter 350).	ITU Geneva 1984 Agreement.
			SRDs	National Legislation: S.L.399.40.	
				European Legislation: Decision 2006/771/EC as amended.	
		MLT02		MCA Decision: MCA/D/22-4662.	
100 – 108	BROADCASTING	BROADCASTING	Broadcasting (FM Sound)	National Legislation: Broadcasting Act (Chapter 350).	ITU Geneva 1984 Agreement.
			SRDs	National Legislation: S.L.399.40.	
				European Legislation: Decision 2006/771/EC as amended.	
				MCA Decision: MCA/D/22-4662.	
		MLT02			

Frequency Band (MHz)	ITU Allocations and Footnotes (Relevant to Malta)	National Allocations and Footnotes	Major Utilisation	National and European legal instrument	Relevant CEPT and ITU deliverables and Notes
108 – 117.975	AERONAUTICAL RADIONAVIGATION	AERONAUTICAL RADIONAVIGATION	Radionavigation applications		ILS / Localiser (108- 112 MHz). VOR (108-117.975 MHz). Safety and regularity of flights, below 112 MHz limited to ground-based data link transmitters.
	5.197A	5.197A	SRDs	European Legislation: Decision 2006/771/EC as amended. MCA Decision: MCA/D/22-4662.	
117.975 – 137	AERONAUTICAL MOBILE (R)	AERONAUTICAL MOBILE (R)	Aeronautical communications		Aeronautical mobile communications for safety and regulatory of flights. Aeronautical emergency frequency 121.5 MHz and auxiliary 123.1 MHz. The provisions of Regulation (EU) 2023/1770 apply.
	AERONAUTICAL MOBILE-SATELLITE (R) 5.198A 5.198B				
			SRDs	European Legislation: Decision 2006/771/EC as amended. MCA Decision: MCA/D/22-4662.	SRDs limited to 130 MHz.
	5.111 5.200	5.111 5.200			

Frequency Band (MHz)	ITU Allocations and Footnotes (Relevant to Malta)	National Allocations and Footnotes	Major Utilisation	National and European legal instrument	Relevant CEPT and ITU deliverables and Notes
137 – 137.025	SPACE OPERATION (s-E) 5.203C	Space operation (s-E) 5.203C			
	METEOROLOGICAL SATELLITE (s-E)	METEOROLOGICAL SATELLITE (s-E)			
	MOBILE SATELLITE (s-E) 5.208A 5.208B 5.209	MOBILE SATELLITE (s-E) 5.208A 5.208B 5.209	S-PCS.		ERC Dec (99)06.
	SPACE RESEARCH (s-E)	Space research (s-E)			
	Fixed				
	Mobile except aeronautical mobile (R)	MOBILE			Restricted to Aeronautical mobile (OR), including air
	5.208	5.208			sport.
137.025 –	SPACE OPERATION (s-E) 5.203C	Space operation (s-E) 5.203C			
137.175	METEOROLOGICAL SATELLITE (s-E)	METEOROLOGICAL SATELLITE (s-E)			
	SPACE RESEARCH (s-E)	Space research (s-E)			
	Fixed				
	Mobile except aeronautical mobile (R)	MOBILE			Mobile restricted to Aeronautical mobile (OR), including air sport.
	Mobile-satellite (s-E) 5.208A 5.208B 5.209	MOBILE SATELLITE (s-E) 5.208A 5.208B 5.209	S-PCS.		ERC Dec (99)06.
	5.208	5.208			
137.175 – 137.825	SPACE OPERATION (s-E) 5.203C 5.209A	Space operation (s-E) 5.203C 5.209A			
	METEOROLOGICAL SATELLITE (s-E)	METEOROLOGICAL SATELLITE (s-E)	Meteorological satellite reception		
	MOBILE SATELLITE (s-E) 5.208A 5.208B 5.209	MOBILE SATELLITE (s-E) 5.208A 5.208B 5.209	S-PCS.		ERC Dec (99)06.
	SPACE RESEARCH (s-E)	Space research (s-E)			
	Fixed				
	Mobile except aeronautical mobile (R)	MOBILE			Mobile restricted to Aeronautical mobile (OR), including air sport.
	5.208	5.208			

Frequency Band (MHz)	ITU Allocations and Footnotes (Relevant to Malta)	National Allocations and Footnotes	Major Utilisation	National and European legal instrument	Relevant CEPT and ITU deliverables and Notes
137.825 – 138	SPACE OPERATION (s-E) 5.203C	Space operation (s-E) 5.203C			
	METEOROLOGICAL SATELLITE (s-E)	METEOROLOGICAL SATELLITE (s-E)			
	SPACE RESEARCH (s-E)	Space research (s-E)			
	Fixed				
	Mobile except aeronautical mobile (R)	MOBILE			Mobile restricted to Aeronautical mobile (OR), including air sport.
	Mobile-satellite (s-E) 5.208A 5.208B 5.209	Mobile-satellite (s-E) 5.208A 5.208B 5.209	S-PCS.		ERC Dec (99)06.
	5.208	5.208			
138 – 143.6	AERONAUTICAL MOBILE (OR)	AERONAUTICAL MOBILE (OR)	Aeronautical applications		
		LAND MOBILE			
		Space research (s-E)			
	5.211	5.211	SRDs	MCA Decision: MCA/D/22-4662.	In the band 138.2- 138.45 MHz (ERC Rec 70-03).
143.6 - 143.65	AERONAUTICAL MOBILE (OR)	AERONAUTICAL MOBILE (OR)	Aeronautical communications		
	SPACE RESEARCH (s-E)	SPACE RESEARCH (s-E)			
	5.211	LAND MOBILE 5.211			
143.65 – 144	AERONAUTICAL MOBILE (OR)	AERONAUTICAL MOBILE (OR)	Aeronautical communications		
		LAND MOBILE			
	5.211	5.211			
144 – 146	AMATEUR	AMATEUR	Amateur applications		
	AMATEUR-SATELLITE	AMATEUR-SATELLITE	Amateur applications		
146 – 148	FIXED				
	MOBILE except aeronautical mobile (R)	MOBILE	PMR (12.5 kHz channel spacing)		Rec T/R 25-08. ECC Dec (06)06.

Frequency Band (MHz)	ITU Allocations and Footnotes (Relevant to Malta)	National Allocations and Footnotes	Major Utilisation	National and European legal instrument	Relevant CEPT and ITU deliverables and Notes
148 – 149.9	FIXED				
	MOBILE except aeronautical mobile (R)	MOBILE	PMR (12.5 kHz channel spacing)		Rec T/R 25-08. ECC Dec (06)06.
	MOBILE-SATELLITE (E-s) 5.209	MOBILE-SATELLITE (E-s) 5.209	S-PCS		ERC Dec (99)06.
	5.218 5.218A 5.219 5.221	5.218 5.218A 5.219 5.221			
149.9 – 150.05	MOBILE-SATELLITE (E-s) 5.209 5.220	MOBILE-SATELLITE (E-s) 5.209 5.220	S-PCS		ERC Dec (99)06.
		MOBILE	PMR (12.5 kHz channel spacing)		Rec T/R 25-08. ECC Dec (06)06.
150.05 – 153	FIXED				
	MOBILE except aeronautical mobile	MOBILE except aeronautical mobile	PMR (12.5 kHz channel spacing)		Rec T/R 25-08. ECC Dec (06)06.
	RADIO ASTRONOMY	RADIO ASTRONOMY			
	5.149	5.149			
153 – 154	FIXED				
	MOBILE except aeronautical mobile (R)	MOBILE except aeronautical mobile (R)	PMR (12.5 kHz channel spacing)		Rec T/R 25-08. ECC Dec (06)06.
	Meteorological Aids				
154 – 156.0125	FIXED				
	MOBILE except aeronautical mobile (R)	MOBILE except aeronautical mobile (R)	PMR (12.5 kHz channel spacing)		Rec T/R 25-08. ECC Dec (06)06.
	5.226	5.226			
156.0125 -	FIXED				
156.4875	MOBILE except aeronautical mobile (R)	MOBILE except aeronautical mobile (R)	Maritime communications	National Legislation: S.L.399.40.	ITU RR Appendix 18.
	5.226	5.226			

MARITIME MOBILE (distress and calling via DSC)	MARITIME MOBILE (distress and calling via DSC)	Maritime communications	Netter all a stated as	
			National Legislation: S.L.399.40.	ITU RR Appendix 18. DSC distress, safety and calling (156.525 MHz).
5.111 5.226 5.227	5.111 5.226 5.227			AMRD (156.525 MHz)
MARITIME MOBILE (distress and calling via DSC)	MARITIME MOBILE (distress and calling via DSC)	Maritime communications	National Legislation: S.L.399.40.	ITU RR Appendix 18.
	MOBILE except aeronautical mobile (R)			
5.111 5.226 5.227	5.111 5.226 5.227			
IXED				
MOBILE except aeronautical mobile (R)	MOBILE except aeronautical mobile (R)	Maritime communications	National Legislation: S.L.399.40.	ITU RR Appendix 18.
MARITIME MOBILE	MARITIME MOBILE	Maritime communications	National Legislation: S.L.399.40.	ITU RR Appendix 18.
Mobile-satellite (E-s)	Mobile-satellite (E-s)	Satellite AIS	National Legislation: S.L.399.40.	ITU RR Appendix 18.
5.111 5.226 5.228	5.111 5.226 5.228			
MARITIME MOBILE (distress and calling)	MARITIME MOBILE (distress and calling)	Maritime communications	National Legislation: S.L.399.40.	ITU RR Appendix 18. International distress,
5.111 5.226	5.111 5.226			safety and calling (156.8 MHz).
MARITIME MOBILE	MARITIME MOBILE	Maritime communications	National Legislation: S.L.399.40.	ITU RR Appendix 18.
Nobile-satellite (E-s)	Mobile-satellite (E-s)	Satellite AIS	National Legislation: S.L.399.40.	ITU RR Appendix 18.
5.111 5.226 5.228	5.111 5.226 5.228			
FIXED				
MOBILE except aeronautical mobile	MOBILE except aeronautical mobile	Maritime communications	National Legislation: S.L.399.40.	ITU RR Appendix 18.
5.226	5.226			
M/ via 5. 	a DSC) 111 5.226 5.227 XED OBILE except aeronautical mobile (R) 226 ARITIME MOBILE obile-satellite (E-s) 111 5.226 5.228 ARITIME MOBILE (distress and calling) 111 5.226 ARITIME MOBILE obile-satellite (E-s) 111 5.226 5.228 XED OBILE except aeronautical mobile	ARITIME MOBILE (distress and calling a DSC)MARITIME MOBILE (distress and calling via DSC)111 5.226 5.2275.111 5.226 5.227XED5.111 5.226 5.227OBILE except aeronautical mobile (R)5.226ARITIME MOBILEMOBILE except aeronautical mobile (R)2265.226ARITIME MOBILEMARITIME MOBILEobile-satellite (E-s)Mobile-satellite (E-s)111 5.226 5.2285.111 5.226 5.228ARITIME MOBILE (distress and calling)MARITIME MOBILE (distress and calling)111 5.2265.228ARITIME MOBILEMARITIME MOBILE (distress and calling)111 5.2265.111 5.226ARITIME MOBILEMARITIME MOBILE (distress and calling)111 5.2265.228ARITIME MOBILEMARITIME MOBILEobile-satellite (E-s)5.111 5.2260BILE except aeronautical mobileMOBILE except aeronautical mobile0BILE except aeronautical mobileMOBILE except aeronautical mobile	ARITIME MOBILE (distress and calling a DSC) MARITIME MOBILE (distress and calling via DSC) Maritime communications 111 5.226 5.227 5.111 5.226 5.227 S.111 5.226 5.227 XED MOBILE except aeronautical mobile (R) Maritime communications 0BILE except aeronautical mobile (R) MOBILE except aeronautical mobile (R) Maritime communications 226 5.226 Maritime communications ARITIME MOBILE MARITIME MOBILE Maritime communications obile-satellite (E-s) Mobile-satellite (E-s) Satellite AIS 111 5.226 5.228 5.111 5.226 5.228 Maritime communications ARITIME MOBILE (distress and calling) MARITIME MOBILE (distress and calling) Maritime communications 111 5.226 5.228 5.111 5.226 Maritime communications 111 5.226 5.111 5.226 Maritime communications 111 5.226 S.228 Satellite (E-s) Satellite AIS 111 5.226 5.228 5.111 5.226 5.228 Satellite AIS 111 5.226 5.228 S.111 5.226 5.228 Satellite AIS 111 5.226 5.228 S.111 5.226 5.228 Satellite AIS XED OBILE except aeronautical mobile Maritime communications	ARITIME MOBILE (distress and calling a DSC) MARITIME MOBILE (distress and calling via DSC) Maritime communications National Legislation: S.L.399.40. MOBILE except aeronautical mobile (R) 5.111 5.226 5.227 MARITIME MOBILE Maritime communications National Legislation: S.L.399.40. Z26 MOBILE except aeronautical mobile (R) Maritime communications National Legislation: S.L.399.40. Z26 5.226 MARITIME MOBILE Maritime communications National Legislation: S.L.399.40. cbile-satellite (E-s) Mobile-satellite (E-s) Satellite AIS National Legislation: S.L.399.40. 111 5.226 5.228 5.111 5.226 5.228 Satellite AIS National Legislation: S.L.399.40. 111 5.226 5.228 5.111 5.226 5.228 Satellite AIS National Legislation: S.L.399.40. 111 5.226 5.111 5.226 Satellite Gistress and calling) Maritime communications National Legislation: S.L.399.40. 111 5.226 Satellite (E-s) Satellite AIS National Legislation: S.L.399.40. 111 5.226 5.228 Satellite (E-s) Satellite AIS National Legislation: S.L.399.40. 111 5.226 5.228 Satellite (E-s) Satellite AIS National Legislation: S.L.399.40. 111 5.226 5.228 Sate

Frequency Band (MHz)	ITU Allocations and Footnotes (Relevant to Malta)	National Allocations and Footnotes	Major Utilisation	National and European legal instrument	Relevant CEPT and ITU deliverables and Notes
157.1875 -	FIXED				
157.3375	MOBILE except aeronautical mobile	MOBILE except aeronautical mobile	Maritime communications	National Legislation: S.L.399.40.	ITU RR Appendix 18.
	Maritime mobile-satellite 5.208A 5.208B 5.228AB 5.228AC	Maritime mobile- satellite 5.208A 5.208B 5.228AB 5.228AC			
	5.226	5.226			
157.3375 –	FIXED				
161.7875	MOBILE except aeronautical mobile	MOBILE except aeronautical mobile	Maritime communications	National Legislation: S.L.399.40.	ITU RR Appendix 18. DSC distress, safety and calling (156.525 MHz). AMRD (160.900 MHz)
	5.226	5.226	PMR (12.5 kHz channel spacing)		Rec T/R 25-08, ECC Dec (06)06.
161.7875 –	FIXED				
161.9375	MOBILE except aeronautical mobile	MOBILE except aeronautical mobile	Maritime communications	National Legislation: S.L.399.40.	ITU RR Appendix 18.
	Maritime mobile-satellite 5.208A 5.208B 5.228AB 5.228AC	Maritime mobile- satellite 5.208A 5.208B 5.228AB 5.228AC			
	5.226	5.226			
161.9375 –	FIXED				
161.9625	MOBILE except aeronautical mobile	MOBILE except aeronautical mobile	Maritime communications	National Legislation:	ITU RR Appendix 18.
	Maritime mobile-satellite (E-s) 5.228AA	Maritime mobile-satellite (E-s) 5.228AA		S.L.399.40.	
	5.226	5.226			

Frequency Band (MHz)	ITU Allocations and Footnotes (Relevant to Malta)	National Allocations and Footnotes	Major Utilisation	National and European legal instrument	Relevant CEPT and ITU deliverables and Notes
161.9625 –	FIXED				
161.9875	MOBILE except aeronautical mobile	MOBILE except aeronautical mobile	Maritime communications AIS	National Legislation: S.L.399.40.	ITU RR Appendix 18, ERC Dec (99)17. AIS 1 (161.975 MHz). AMRD (161.975 MHz)
	Mobile-satellite (E-s) 5.228F 5.226 5.228A 5.228B	Mobile-satellite (E-s) 5.228F 5.226 5.228A 5.228B	Satellite AIS	National Legislation: S.L.399.40.	ITU RR Appendix 18, AIS 1 (161.975 MHz).
161.9875 -	5.220 5.220A 5.220B	5.220 5.220A 5.220B			
162.0125				Nistisus el la scielatione.	
	MOBILE except aeronautical mobile	MOBILE except aeronautical mobile	Maritime communications	National Legislation: S.L.399.40.	ITU RR Appendix 18.
	Maritime mobile-satellite (E-s) 5.228AA	Maritime mobile-satellite (E-s) 5.228AA			
	5.226	5.226			
162.0125 –	FIXED				
162.0375	MOBILE except aeronautical mobile	MOBILE except aeronautical mobile	Maritime communications AIS	National Legislation: S.L.399.40.	ITU RR Appendix 18, ERC Dec (99)17. AIS 2 (162.025 MHz). AMRD (162.025 MHz)
	Mobile-satellite (E-s) 5.228F	Mobile-satellite (E-s) 5.228F	Satellite AIS	National Legislation: S.L.399.40.	ITU RR Appendix 18, AIS 2 (162.025 MHz).
	5.226 5.228A 5.228B	5.226 5.228A 5.228B			

Frequency Band (MHz)	ITU Allocations and Footnotes (Relevant to Malta)	National Allocations and Footnotes	Major Utilisation	National and European legal instrument	Relevant CEPT and ITU deliverables and Notes
162.0375 – 174	FIXED				
	MOBILE except aeronautical mobile	MOBILE except aeronautical mobile	PMR (12.5 kHz channel spacing)		Rec T/R 25-08, ECC Dec (06)06.
			Maritime communications		Private maritime mobile channels.
	5.226	5.226	SRDs	National Legislation: S.L.399.40. European Legislation: Decision 2006/771/EC as amended. MCA Decision: MCA/D/22-4662.	
174 – 223	BROADCASTING	BROADCASTING	Digital Television Broadcasting Digital Sound Broadcasting	MCA Decision: MCA/D/21-4460	ITU Geneva 2006 Agreement.
		Land mobile			Parts of this band may be used by wireless audio PMSE equipment on a temporary basis (ERC Rec 70-03).
	5.235	MLT05 5.235	SRDs	National Legislation: S.L.399.40. European Legislation: Decision 2006/771/EC as amended.	
223 – 230	BROADCASTING	BROADCASTING	Digital Sound Broadcasting		ITU Geneva 2006 Agreement.
	Fixed				
	Mobile	MLT05			
230 – 235	FIXED				
	MOBILE	MOBILE			

Frequency Band (MHz)	ITU Allocations and Footnotes (Relevant to Malta)	National Allocations and Footnotes	Major Utilisation	National and European legal instrument	Relevant CEPT and ITU deliverables and Notes
235 – 240	FIXED				
	MOBILE	MOBILE			
	5.254	5.254			
240 – 242.95	FIXED				
	MOBILE	MOBILE			
	5.254	5.254			
242.95 - 243.05	FIXED				
	MOBILE	AERONUATICAL MOBILE	EPIRBs		Band only available for distress and safety
	5.111 5.254 5.256	5.111 5.254 5.256			purposes.
243.05 – 267	FIXED				
	MOBILE	MOBILE			
	5.111 5.254	5.111 5.254			
267 – 272	FIXED	FIXED			
	MOBILE	MOBILE			
	Space Operation (s-E)				
	5.254 5.257	5.254 5.257			
272 – 273	SPACE OPERATION (s-E)				
	FIXED	FIXED			
	MOBILE	MOBILE			
	5.254	5.254			
273 –312	FIXED	FIXED			
	MOBILE	MOBILE			
	5.254				

Frequency Band (MHz)	ITU Allocations and Footnotes (Relevant to Malta)	National Allocations and Footnotes	Major Utilisation	National and European legal instrument	Relevant CEPT and ITU deliverables and Notes
312 – 315	FIXED				
	MOBILE	MOBILE			
	Mobile-Satellite (E-s) 5.254 5.255	5.254 5.255			
315 – 322	FIXED				
	MOBILE	MOBILE	SAB / SAP applications		
	5.254	5.254			
322 - 328.6	FIXED	FIXED	Fixed links		
	MOBILE	MOBILE			
	RADIO ASTRONOMY	RADIO ASTRONOMY			
	5.149	5.149			
328.6 – 335.4	AERONAUTICAL RADIONAVIGATION 5.258	AERONAUTICAL RADIONAVIGATION 5.258	ILS / Glide path		
335.4 - 380	FIXED	FIXED	Fixed links		
	MOBILE	MOBILE	SAB / SAP applications		
	5.254	5.254			

Frequency Band (MHz)	ITU Allocations and Footnotes (Relevant to Malta)	National Allocations and Footnotes	Major Utilisation	National and European legal instrument	Relevant CEPT and ITU deliverables and Notes
380 – 385	FIXED				
	MOBILE 5.254	MOBILE 5.254	SAB / SAP applications (380- 381.3, 381.7-384.3 MHz)		No future assignments for SAB / SAP applications in this band. Spectrum within this band is earmarked for PPDR applications. ECC Dec (08)05, Rec T/R 25-08 (paired with 391.475-391.6 MHz). DMO (Emergency services, ERC Dec (01)19, 380-380.15 MHz, paired with 390-390.15 MHz). AGA (Emergency services, ECC Dec (06)05, 384.8-385 MHz, paired with 394.8-395 MHz).
385 – 387	FIXED	FIXED			
	MOBILE	MOBILE	SAB / SAP applications		
	5.254	5.254			
387 – 390	FIXED	FIXED			
	MOBILE	MOBILE	SAB /SAP applications		
	Mobile-Satellite (s-E) 5.208A 5.208B 5.25 5.255				

Frequency Band (MHz)	ITU Allocations and Footnotes (Relevant to Malta)	National Allocations and Footnotes	Major Utilisation	National and European legal instrument	Relevant CEPT and ITU deliverables and Notes
390 – 395	FIXED				
	MOBILE 5.254	MOBILE 5.254	SAB / SAP applications (390- 391.1 MHz, 392.1-394.1 MHz)		No future assignments for SAB / SAP applications in this band. Spectrum within this band is earmarked for PPDR applications. ECC Dec (08)05, Rec T/R 25-08 (paired with 381.475-381.6 MHz). DMO (Emergency services, ERC Dec (01)19, 390-390.15 MHz, paired with 380-380.15 MHz). AGA (Emergency services, ECC Dec (06)05, 394.8-395 MHz, paired with 384.8-385 MHz).
395 – 399.9	FIXED	FIXED	Fixed links		
	MOBILE	MOBILE	SAB/ SAP applications		
	5.254	5.254			
399.9 - 400.05	MOBILE-SATELLITE (E-s) 5.209 5.220 5.260A 5.260B	MOBILE-SATELLITE (E-s) 5.209 5.220 5.260A 5.260B			
400.05 – 400.15	STANDARD FREQUENCY AND TIME SIGNAL-SATELLITE (400.1 MHz)	STANDARD FREQUENCY AND TIME SIGNAL-SATELLITE (400.1 MHz)			
	5.261	5.261			

Frequency Band (MHz)	ITU Allocations and Footnotes (Relevant to Malta)	National Allocations and Footnotes	Major Utilisation	National and European legal instrument	Relevant CEPT and ITU deliverables and Notes
400.15 – 401	METEOROLOGICAL AIDS	METEOROLOGICAL AIDS			
	METEOROLOGICAL-SATELLITE (s-E)	METEOROLOGICAL-SATELLITE (s-E)			
	MOBILE-SATELLITE (s-E) 5.208A 5.208B 5.209	MOBILE-SATELLITE (s-E) 5.208A 5.208B 5.209	S-PCS		LEO satellites (ERC Dec (99)06).
	SPACE RESEARCH (s-E) 5.263	SPACE RESEARCH (s-E) 5.263			
	Space operation (s-E)	SPACE OPERATION (s-E)			
	5.264	5.264			
401 – 402	METEOROLOGICAL AIDS	METEOROLOGICAL AIDS			
	SPACE OPERATION (s-E)				
	EARTH EXPLORATION-SATELLITE (E-s)	EARTH EXPLORATION-SATELLITE (E-s)			
	METEOROLOGICAL-SATELLITE (E-s)	METEOROLOGICAL-SATELLITE (E-s)			
	Fixed				
	Mobile except aeronautical mobile				
	5.264A 5.264B	5.264A 5.264B	SRDs	National Legislation: S.L.399.40. European Legislation: Decision 2006/771/EC as amended.	
402 - 403	METEOROLOGICAL AIDS	METEOROLOGICAL AIDS			
	EARTH EXPLORATION-SATELLITE (E-s)	EARTH EXPLORATION-SATELLITE (E-s)			
	METEOROLOGICAL-SATELLITE (E-s)	METEOROLOGICAL-SATELLITE (E-s)			
	Fixed				
	Mobile except aeronautical mobile				
			SRDs	National Legislation: S.L.399.40.	
				European Legislation: Decision 2006/771/EC as amended.	
	5.264A 5.264B	5.264A 5.264B			

Frequency Band (MHz)	ITU Allocations and Footnotes (Relevant to Malta)	National Allocations and Footnotes	Major Utilisation	National and European legal instrument	Relevant CEPT and ITU deliverables and Notes
403 - 406	METEOROLOGICAL AIDS	METEOROLOGICAL AIDS			
	Fixed			-	
	Mobile except aeronautical mobile			-	
	5.265		SRDs	National Legislation: S.L.399.40. European Legislation: Decision 2006/771/EC as amended.	
406 – 406.1	MOBILE-SATELLITE (E-s)	MOBILE-SATELLITE (E-s)	Sat-EPIRBs (Emergency beacons)	National Legislation: S.L.399.40. European Legislation: Decision 2005/631/EC	Band only available for distress and safety purposes
406.1 - 410	FIXED	3.203 3.200 3.207		Decision 2003/03 I/EC	
400.1 410	MOBILE except aeronautical mobile	LAND MOBILE	PMR (12.5 kHz / 25 kHz channel spacing)		No new assignments in the band 406.1- 406.2 MHz. Rec T/R 25-08. ECC Dec (06)06.
	RADIO ASTRONOMY	RADIO ASTRONOMY			
	5.149 5.265	5.149 5.265			
410 – 420	FIXED				
	MOBILE except aeronautical mobile	MOBILE except aeronautical mobile	PMR (12.5 channel spacing)		Rec T/R 25-08. ECC Dec (06)06.
	SPACE RESEARCH (s-s) 5.268				
420 – 430	FIXED				
	MOBILE except aeronautical mobile	MOBILE except aeronautical mobile	PMR (12.5 channel spacing)		Rec T/R 25-08. ECC Dec (06)06.
	Radiolocation	Radiolocation			

Frequency Band (MHz)	ITU Allocations and Footnotes (Relevant to Malta)	National Allocations and Footnotes	Major Utilisation	National and European legal instrument	Relevant CEPT and ITU deliverables and Notes
430 – 432	AMATEUR	AMATEUR	Amateur applications		
	RADIOLOCATION	RADIOLOCATION			
			SRDs	National Legislation: S.L.399.40. European Legislation:	
				Decision 2006/771/EC as amended.	
432 - 433.05	AMATEUR	AMATEUR	Amateur applications		
	RADIOLOCATION	RADIOLOCATION			
	Earth exploration-satellite (active) 5.279A	Earth exploration-satellite (active) 5.279A			
			SRDs	National Legislation: S.L.399.40.	
				European Legislation: Decision 2006/771/EC as amended.	
				MCA Decision: MCA/D/22-4662.	
433.05 - 434.79	AMATEUR	AMATEUR	Amateur applications		
	RADIOLOCATION	RADIOLOCATION			
	Earth exploration-satellite (active) 5.279A	Earth exploration-satellite (active) 5.279A			
		Land Mobile			
			SRDs ISM applications	National Legislation: S.L.399.40. European Legislation:	
				Decision 2006/771/EC as amended.	
				MCA Decision: MCA/D/22-4662.	
	5.138	5.138			

Frequency Band (MHz)	ITU Allocations and Footnotes (Relevant to Malta)	National Allocations and Footnotes	Major Utilisation	National and European legal instrument	Relevant CEPT and ITU deliverables and Notes
434.79 – 438	AMATEUR	AMATEUR	Amateur applications		
	RADIOLOCATION	RADIOLOCATION			
	Earth exploration-satellite (active) 5.279A	Earth exploration-satellite (active) 5.279A			
	5.282	5.282	SRDs	National Legislation: S.L.399.40. European Legislation: Decision 2006/771/EC as amended.	
438 – 440	AMATEUR	AMATEUR	Amateur applications		
	RADIOLOCATION	RADIOLOCATION			
			SRDs	National Legislation: S.L.399.40. European Legislation: Decision 2006/771/EC as amended.	
440 – 450	FIXED	FIXED	Links (440.22-441 MHz)		
	MOBILE except aeronautical mobile	MOBILE except aeronautical mobile	PMR 446	National Legislation: S.L.399.40. European Legislation: Decision 2006/771/EC as amended.	
			PMR (12.5 kHz / 25 kHz channel spacing)		Rec T/R 25-08. ECC Dec (06)06.
	Radiolocation				
	5.286	5.286			

Frequency Band (MHz)	ITU Allocations and Footnotes (Relevant to Malta)	National Allocations and Footnotes	Major Utilisation	National and European legal instrument	Relevant CEPT and ITU deliverables and Notes
450 – 455	FIXED	FIXED	Links (450.22-451 MHz)		
	MOBILE 5.286AA 5.209 5.286 5.286A	MOBILE 5.286AA 5.209 5.286 5.286A	PMR (12.5 kHz channel spacing) Paging (private, on-site)		Rec T/R 25-08. ECC Dec (06)06. The band 452.5-457.5 MHz is earmarked for Broadband PPDR in accordance with ECC Dec (16)02.
455 – 456	FIXED				
	MOBILE 5.286AA 5.209 5.286A	MOBILE 5.286AA 5.209 5.286A	PMR (12.5 kHz channel spacing)		Rec T/R 25-08. ECC Dec (06)06. The band 452.5-457.5 MHz is earmarked for Broadband PPDR in accordance with ECC Dec (16)02.
456 – 459	FIXED				
	MOBILE 5.286AA	MOBILE 5.286AA	On-board ship communications		ITU-R M.1174-4.
	5.287	5.287	PMR (12.5 kHz / 25 kHz channel spacing)		Rec T/R 25-08.
459 – 460	FIXED				
	MOBILE 5.286AA	MOBILE 5.286AA	PMR (12.5 kHz channel spacing)		Rec T/R 25-08. ECC Dec (06)06.
	5.209 5.286A	5.209 5.286A			

Frequency Band (MHz)	ITU Allocations and Footnotes (Relevant to Malta)	National Allocations and Footnotes	Major Utilisation	National and European legal instrument	Relevant CEPT and ITU deliverables and Notes
460 - 470	FIXED				
	MOBILE 5.286AA MOBILE 5.286AA	On-board ship communications		ITU-R M.1174-4.	
			PMR (12.5 kHz / 25 kHz channel spacing)		Rec T/R 25-08. ECC Dec (06)06). The band 462.5-467.5 MHz is earmarked for Broadband PPDR in accordance with ECC Dec (16)02.
	Meteorological-satellite (s-E)				
	5.287 5.289	5.287 5.289			
470 – 694	BROADCASTING	BROADCASTING	Television broadcasting (DTT)	MCA Decision: MCA/D/20-3934.	ITU Geneva 2006 Agreement.
		Mobile	Wireless audio PMSE equipment	National Legislation: S.L.399.40.	ERC Rec 70-03.
	5.149 5.295A 5.296 5.306 5.312	MLT02 MLT05 MLT06 MLT07 5.149 5.295A 5.296 5.306		European Legislation: Decision 2014/641/EU.	
694 – 790	BROADCASTING				ITU Geneva 2006 Agreement.
	MOBILE except aeronautical mobile 5.312A 5.312B 5.317A	MOBILE except aeronautical mobile 5.312A 5.312B 5.317A		European Legislation: Decision (EU) 2016/687 Decision (EU) 2017/899. MCA Decision: MCA/D/21-4177.	
	5.312	MLT08			

Frequency Band (MHz)	ITU Allocations and Footnotes (Relevant to Malta)	National Allocations and Footnotes	Major Utilisation	National and European legal instrument	Relevant CEPT and ITU deliverables and Notes
790 – 862	FIXED				
	BROADCASTING				ITU Geneva 2006 Agreement.
	MOBILE except aeronautical mobile 5.312B 5.316B 5.317A	MOBILE except aeronautical mobile 5.312B 5.316B5.317A	TRA-ECS	National Legislation: S.L.399.42. European Legislation: Decision 2010/267/EU. Decision 243/2012/EU. MCA Decision: MCA/D/17-2971.	
			Wireless audio PMSE equipment	National Legislation: S.L.399.40. European Legislation: Decision 2014/641/EU.	Limited to the 823- 832 MHz band.
	5.312	MLT08 5.312			

Frequency Band (MHz)	ITU Allocations and Footnotes (Relevant to Malta)	National Allocations and Footnotes	Major Utilisation	National and European legal instrument	Relevant CEPT and ITU deliverables and Notes
862 – 890	FIXED				
	MOBILE except aeronautical mobile 5.132B 5.317A	MOBILE 5.312B 5.317A	TRA-ECS	National Legislation: S.L.399.42. European Legislation: Directive 87/372/EEC as amended. Decision (EU) 2022/173. MCA Decision: MCA/10/44/D.	In the band 880-890 MHz.
			MCV services	European Legislation: Decision (EU) 2024/340. MCA Decision: MCA/D/22-4662.	In the band 880-890 MHz.
	BROADCASTING 5.322				
			SRDs	National Legislation: S.L.399.40. European Legislation: Decision 2006/771/EC as amended. Decision (EU) 2018/1538 as amended. MCA Decision: MCA/D/22-4662.	ERC Rec 70-03.
		MLT08			

Frequency Band (MHz)	ITU Allocations and Footnotes (Relevant to Malta)	National Allocations and Footnotes	Major Utilisation	National and European legal instrument	Relevant CEPT and ITU deliverables and Notes
890 – 942	FIXED				
	MOBILE except aeronautical mobile 5.312B 5.317A	MOBILE 5.312B 5.317A	TRA-ECS	National Legislation: S.L.399.42. European Legislation: Directive 87/372/EEC as amended. Decision (EU) 2022/173. MCA Decision: MCA/10/44/D.	In the bands 890-915 MHz and 925-942 MHz.
			MCV services	European Legislation: Decision (EU) 2024/340. MCA Decision: MCA/D/22-4662.	In the bands 890-915 MHz and 925-942 MHz.
	BROADCASTING				
	Radiolocation	Radiolocation			
			SRDs	European Legislation: Decision (EU) 2018/1538 as amended MCA Decision: MCA/D/22-4662.	In the band 916.1-919.4 MHz.
		MLT08			

Frequency Band (MHz)	ITU Allocations and Footnotes (Relevant to Malta)	National Allocations and Footnotes	Major Utilisation	National and European legal instrument	Relevant CEPT and ITU deliverables and Notes
942 – 960	FIXED				
	MOBILE except aeronautical mobile 5.312B 5.317A	MOBILE 5.312B 5.317A	TRA-ECS	National Legislation: S.L.399.42. European Legislation: Directive 87/372/EEC as amended. Decision (EU) 2022/173.	MCA/10/44/D.
			MCV services	European Legislation: Decision (EU) 2024/340. MCA Decision: MCA/D/22-4662.	
	BROADCASTING	MLT08			
960 – 1164	AERONAUTICAL RADIONAVIGATION 5.328	AERONAUTICAL RADIONAVIGATION 5.328	Aeronautical radionavigation applications		Flight safety, navigation and information distribution systems (DME, JTIDS, TACAN, SSR, MIDS).
	AERONAUTCIAL MOBILE (R) 5.327A	AERONAUTCIAL MOBILE (R) 5.327A			
	5.328AA	5.328AA			
1164 – 1215	AERONAUTICAL RADIONAVIGATION 5.328	AERONAUTICAL RADIONAVIGATION 5.328	Aeronautical radionavigation applications		Flight safety, navigation and information distribution systems (DME, JTIDS, TACAN, SSR, MIDS).
	RADIONAVIGATION-SATELLITE (s-E) (s-s) 5.328B	RADIONAVIGATION-SATELLITE (s-E) (s-s) 5.328B	Radionavigation applications		Satellite navigation: (Galileo (1164-1214 MHz) & GLONASS (1190.3- 1213.8 MHz)).
	5.328A	5.328A			

Frequency Band (MHz)	ITU Allocations and Footnotes (Relevant to Malta)	National Allocations and Footnotes	Major Utilisation	National and European legal instrument	Relevant CEPT and ITU deliverables and Notes
1215 – 1240	EARTH EXPLORATION-SATELLITE (active)	EARTH EXPLORATION-SATELLITE (active)			Active sensors (satellite).
	RADIOLOCATION	RADIOLOCATION	Radiolocation applications		Radars.
	RADIONAVIGATION-SATELLITE (s-E) (s-s) 5.328B 5.329 5.329A	RADIONAVIGATION-SATELLITE (s-E) (s-s) 5.328B 5.329 5.329A	Radionavigation applications		Satellite navigation (GLONASS (1237.8- 1253.8 MHz & GPS (1215.6-1239.6 MHz)).
	SPACE RESEARCH (active) 5.332	SPACE RESEARCH (active)			
1240 – 1260	EARTH EXPLORATION-SATELLITE (active)	EARTH EXPLORATION-SATELLITE (active)			Active sensors (satellite).
	RADIOLOCATION	RADIOLOCATION	Radiolocation applications		Radars.
	RADIONAVIGATION-SATELLITE (s-E) (s-s) 5.328B 5.329 5.329A	RADIONAVIGATION-SATELLITE (s-E) (s-s) 5.328B 5.329 5.329A	Radionavigation applications		Satellite navigation (GLONASS (1237.8- 1253.8 MHz)).
	SPACE RESEARCH (active)	SPACE RESEARCH (active)			
	Amateur	Amateur	Amateur applications		
	5.332 5.332A	5.332 5.332A			
1260 - 1270	EARTH EXPLORATION-SATELLITE (active)	EARTH EXPLORATION-SATELLITE (active)			Active sensors (satellite).
	RADIOLOCATION	RADIOLOCATION	Radiolocation applications		
	RADIONAVIGATION-SATELLITE (s-E) (s-s) 5.328B 5.329 5.329A	RADIONAVIGATION-SATELLITE (s-E) (s-s) 5.328B 5.329 5.329A	Radionavigation applications		Satellite navigation (Galileo (1260-1300 MHz)).
	SPACE RESEARCH (active)	SPACE RESEARCH (active)			
	Amateur	Amateur	Amateur applications		
		Amateur-satellite	Amateur applications		
	5.282 5.332A 5.335A	5.282 5.332A 5.335A			

Frequency Band (MHz)	ITU Allocations and Footnotes (Relevant to Malta)	National Allocations and Footnotes	Major Utilisation	National and European legal instrument	Relevant CEPT and ITU deliverables and Notes
1270 - 1300	EARTH EXPLORATION-SATELLITE (active)	EARTH EXPLORATION-SATELLITE (active)			Active sensors (satellite).
	RADIOLOCATION	RADIOLOCATION	Radiolocation applications		Wind profiler radar (1270- 1295 MHz).
	RADIONAVIGATION-SATELLITE (s-E) (s-s) 5.328B 5.329 5.329A	RADIONAVIGATION-SATELLITE (s-E) (s-s) 5.328B 5.329 5.329A	Radionavigation applications		Satellite navigation (Galileo (1260-1300 MHz)).
	SPACE RESEARCH (active)	SPACE RESEARCH (active)			
	Amateur	Amateur	Amateur applications		
	5.332A 5.335A	5.332A 5.335A			
1300 – 1350	AERONAUTICAL RADIONAVIGATION 5.337	AERONAUTICAL RADIONAVIGATION 5.337	Radionavigation applications		
	RADIOLOCATION	RADIOLOCATION	Radiolocation applications		
	RADIONAVIGATION-SATELLITE (E-s)	RADIONAVIGATION-SATELLITE (E-s)			Satellite navigation systems.
1350 – 1400	FIXED	FIXED			ERC Rec T/R 13-01).
	MOBILE	MOBILE	Mobile applications		
	RADIOLOCATION	RADIOLOCATION			
	5.149 5.338A 5.339	5.149 5.338A 5.339			
1400 – 1427	EARTH EXPLORATION-SATELLITE (passive)	EARTH EXPLORATION-SATELLITE (passive)			Passive sensors (satellite).
	RADIO ASTRONOMY	RADIO ASTRONOMY	Radio astronomy applications		All emissions prohibited,
	SPACE RESEARCH (passive)	SPACE RESEARCH (passive)			ECC Dec (11)01.
	5.340 5.341	5.340 5.341			

Frequency Band (MHz)	ITU Allocations and Footnotes (Relevant to Malta)	National Allocations and Footnotes	Major Utilisation	National and European legal instrument	Relevant CEPT and ITU deliverables and Notes
1427 – 1429	SPACE OPERATIONS (E-s)				
	FIXED				
	MOBILE except aeronautical mobile 5.341A	MOBILE except aeronautical mobile 5.341A		European Legislation: Decision 2015/750/EU as amended.	
		MLT08		MCA Decision:	
	5.338A 5.341	5.338A 5.341		MCA/D/17-2868.	
1429 – 1452	FIXED				
	MOBILE except aeronautical mobile 5.341A	MOBILE except aeronautical mobile 5.341A		European Legislation: Decision 2015/750/EU as amended.	
	5.338A 5.341	MLT08 5.338A 5.341		MCA Decision: MCA/D/17-2868.	
1452 – 1492	FIXED				
	MOBILE except aeronautical mobile 5.346	MOBILE except aeronautical mobile		European Legislation: Decision 2015/750/EU as amended. MCA Decision: MCA/D/17-2868.	
	BROADCASTING				
	BROADCASTING-SATELLITE 5.208B	MLT08			
4400 4540	5.341 5.345	5.341 5.345			
1492 – 1518	FIXED				
	MOBILE except aeronautical mobile 5.341A	MOBILE except aeronautical mobile 5.341A		European Legislation: Decision 2015/750/EU as amended.	
				MCA Decision: MCA/D/17-2868.	
	5.341	MLT08 5.341			

Frequency Band (MHz)	ITU Allocations and Footnotes (Relevant to Malta)	National Allocations and Footnotes	Major Utilisation	National and European legal instrument	Relevant CEPT and ITU deliverables and Notes
1518 – 1525	FIXED				
	MOBILE except aeronautical mobile	MOBILE except aeronautical mobile			
	MOBILE-SATELLITE (s-E) 5.348 5.348A 5.351A 5.341	MOBILE-SATELLITE (s-E) 5.348 5.348A 5.351A 5.341	Mobile-satellite applications	National Legislation: S.L.399.42.	IMT (satellite component), ECC Dec (04)09.
1525 – 1530	SPACE OPERATION (s-E)	SPACE OPERATION (s-E)			
	FIXED				
	MOBILE-SATELLITE (s-E) 5.208B 5.351A	MOBILE-SATELLITE (s-E) 5.208B 5.351A	Mobile-satellite applications	National Legislation: S.L.399.42.	IMT (satellite component).
	Earth exploration-satellite				
	Mobile except aeronautical mobile				
	5.341 5.351 5.354	5.341 5.351 5.354			
1530 – 1535	SPACE OPERATION (s-E)	SPACE OPERATION (s-E)			
	MOBILE-SATELLITE (s-E) 5.208B 5.351A 5.353A	MOBILE-SATELLITE (s-E) 5.208B 5.351A 5.353A	Mobile-satellite applications	National Legislation: S.L.399.42.	IMT (satellite component). Priority for GMDSS distress, urgency and safety and for aeronautical mobile- satellite (R) service categories 1 to 6 communications.
	Earth exploration-satellite				
	Fixed				
	Mobile except aeronautical mobile				
	5.341 5.351 5.354	5.341 5.351 5.354			

Frequency Band (MHz)	ITU Allocations and Footnotes (Relevant to Malta)	National Allocations and Footnotes	Major Utilisation	National and European legal instrument	Relevant CEPT and ITU deliverables and Notes
1535 – 1559	MOBILE-SATELLITE (s-E) 5.208B 5.351A 5.341 5.351 5.353A 5.354 5.356 5.357 5.357A 5.359	MOBILE-SATELLITE (s-E) 5.208B 5.351A 5.341 5.351 5.353A 5.354 5.356 5.357 5.357A	Mobile-satellite applications	National Legislation: S.L.399.42.	IMT (satellite component). Priority for GMDSS distress, urgency and safety and for aeronautical mobile- satellite (R) service categories 1 to 6 communications within the band 1544-1545 MHz.
1559 – 1610	AERONAUTICAL RADIONAVIGATION	AERONAUTICAL RADIONAVIGATION	Radionavigation applications		Satellite navigation
	RADIONAVIGATION-SATELLITE (s-E) (s-s) 5.208B 5.328B 5.329A 5.341	RADIONAVIGATION-SATELLITE (s-E) (s-s) 5.208B 5.328B 5.329A 5.341			(Galileo (1559.42- 1591.42 MHz), GLONASS (1592.9- 1610.5 MHz) & GPS (1563.42-1587.42 MHz)).
1610 – 1610.6	MOBILE-SATELLITE (E-s) 5.351A	MOBILE-SATELLITE (E-s) 5.351A	Mobile-satellite applications	National Legislation: S.L.399.42.	ECC Dec (09)02.
	AERONAUTICAL RADIONAVIGATION 5.341 5.364 5.366 5.367 5.368 5.371 5.372	AERONAUTICAL RADIONAVIGATION 5.341 5.364 5.366 5.367 5.368 5.371 5.372	Radionavigation applications		Satellite navigation (GLONASS (1592.9- 1610.5 MHz)).
1610.6 – 1613.8	MOBILE-SATELLITE (E-s) 5.351A	MOBILE-SATELLITE (E-s) 5.351A	Mobile-satellite applications	National Legislation: S.L.399.42.	ECC Dec (09)02.
	RADIO ASTRONOMY				
	AERONAUTICAL NAVIGATION	AERONAUTICAL RADIONAVIGATION			
	5.149 5.341 5.364 5.366 5.367 5.368 5.371 5.372	5.149 5.341 5.364 5.366 5.367 5.368 5.371 5.372			

Frequency Band (MHz)	ITU Allocations and Footnotes (Relevant to Malta)	National Allocations and Footnotes	Major Utilisation	National and European legal instrument	Relevant CEPT and ITU deliverables and Notes
1613.8 – 1621.35	MOBILE-SATELLITE (E-s) 5.351A	MOBILE-SATELLITE (E-s) 5.351A	Mobile-satellite applications	National Legislation: S.L.399.42.	ECC Dec (09)02.
	AERONAUTICAL RADIONAVIGATION	AERONAUTICAL RADIONAVIGATION			
	Mobile-satellite (s-E) 5.208B	Mobile-satellite (s-E) 5.208B			
	5.341 5.359 5.364 5.365 5.366 5.367 5.368 5.371 5.372 5.372A	5.341 5.364 5.365 5.366 5.367 5.368 5.371 5.372 5.372A			
1621.35 – 1626.5	MOBILE-SATELLITE (E-s) 5.351A	MOBILE-SATELLITE (E-s) 5.351A	Mobile-satellite applications	National Legislation: S.L.399.42.	ECC Dec (09)02.
	MARITIME MOBILE-SATELLITE (s-E) 5.373 5.373A	MARITIME MOBILE-SATELLITE (s-E) 5.373 5.373A	Maritime mobile-satellite applications		
	AERONAUTICAL RADIONAVIGATION	AERONAUTICAL RADIONAVIGATION			
	Mobile-satellite (s-E) except maritime mobile satellite (s-E)	Mobile-satellite (s-E) except maritime mobile satellite (s-E)			
	5.208B 5.341 5.359 5.364 5.365 5.366 5.367 5.368 5.371 5.372	5.341 5.364 5.365 5.366 5.367 5.368 5.371 5.372			
1626.5 – 1660	MOBILE-SATELLITE (E-s) 5.351A	MOBILE-SATELLITE (E-s) 5.351A	Mobile-satellite applications	National Legislation: S.L.399.42.	IMT (satellite component).Priority for GMDSS distress, urgency and safety and for aeronautical mobile- satellite (R) service categories 1 to 6 communications within
	5.341 5.351 5.353A 5.354 5.357A 5.359 5.374 5.375 5.376	5.341 5.351 5.353A 5.354 5.357A 5.374 5.375 5.376			the band 1645.5-1646.5 MHz.
1660 - 1660.5	MOBILE-SATELLITE (E-s) 5.351A	MOBILE-SATELLITE (E-s) 5.351A	Mobile-satellite applications	National Legislation: S.L.399.42.	IMT (satellite component).
	RADIO ASTRONOMY	RADIO ASTRONOMY			
	5.149 5.341 5.351 5.354 5.376A	5.149 5.341 5.351 5.354 5.376A			

Frequency Band (MHz)	ITU Allocations and Footnotes (Relevant to Malta)	National Allocations and Footnotes	Major Utilisation	National and European legal instrument	Relevant CEPT and ITU deliverables and Notes
1660.5 – 1668	RADIO ASTRONOMY	RADIO ASTRONOMY			
	SPACE RESEARCH (passive)	SPACE RESEARCH (passive)			
	Fixed	Fixed			
	Mobile except aeronautical mobile	Mobile except aeronautical mobile			
	5.149 5.341 5.379A	5.149 5.341 5.379A			
1668 – 1668.4	MOBILE-SATELLITE (E-s) 5.351A 5.379B 5.379C	MOBILE-SATELLITE (E-s) 5.351A 5.379B 5.379C			IMT (satellite component).
	RADIO ASTRONOMY	RADIO ASTRONOMY			
	SPACE RESEARCH (passive)	SPACE RESEARCH (passive)			
	Fixed	Fixed			
	Mobile except aeronautical mobile	Mobile except aeronautical mobile			
1000 1 1070	5.149 5.341 5.379A	5.149 5.341 5.379A			
1668.4 – 1670	METEOROLOGICAL AIDS				
	FIXED	FIXED			
	MOBILE except aeronautical mobile	MOBILE except aeronautical mobile			
	MOBILE-SATELLITE (E-s) 5.351A 5.379B 5.379C	MOBILE-SATELLITE (E-s) 5.351A 5.379B 5.379C			IMT (satellite component).
	RADIO ASTRONOMY	RADIO ASTRONOMY			
	5.149 5.341 5.379D 5.379E	5.149 5.341 5.379D 5.379E			
1670 – 1675	METEOROLOGICAL AIDS				
	FIXED	FIXED			
	METEOROLOGICAL-SATELLITE (s-E)	METEOROLOGICAL-SATELLITE (s-E)			
	MOBILE	MOBILE			
	MOBILE-SATELLITE (E-s) 5.351A 5.379B	MOBILE-SATELLITE (E-s) 5.351A 5.379B		National Legislation: S.L.399.42.	IMT (satellite component). ECC Dec (04)09.
	5.341 5.379D 5.379E 5.380A	5.341 5.379D 5.379E 5.380A			

Frequency Band (MHz)	ITU Allocations and Footnotes (Relevant to Malta)	National Allocations and Footnotes	Major Utilisation	National and European legal instrument	Relevant CEPT and ITU deliverables and Notes
1675 – 1690	METEOROLOGICAL AIDS	METEOROLOGICAL AIDS			
	FIXED	FIXED			
	METEOROLOGICAL-SATELLITE (s-E)	METEOROLOGICAL-SATELLITE (s-E)	Meteorological applications		
	MOBILE except aeronautical mobile	MOBILE except aeronautical mobile			
	5.341	5.341			
1690 – 1700	METEOROLOGICAL AIDS	METEOROLOGICAL AIDS			
	METEOROLOGICAL-SATELLITE (s-E)	METEOROLOGICAL-SATELLITE (s-E)	Meteorological applications		
	Fixed	Fixed			
	Mobile except aeronautical mobile	Mobile except aeronautical mobile			
	5.289 5.341	5.289 5.341			
1700 – 1710	FIXED	FIXED			
	METEOROLOGICAL-SATELLITE (s-E)	METEOROLOGICAL-SATELLITE (s-E)			
	MOBILE except aeronautical mobile	Mobile except aeronautical mobile			
	5.289 5.341	5.289 5.341			

Frequency Band (MHz)	ITU Allocations and Footnotes (Relevant to Malta)	National Allocations and Footnotes	Major Utilisation	National and European legal instrument	Relevant CEPT and ITU deliverables and Notes
1710 – 1785	FIXED	FIXED			
	MOBILE 5.384A 5.388A	MOBILE 5.384A 5.388A MOBILE 5.384A 5.388A	TRA-ECS	National Legislation: S.L.399.42.	
				European Legislation: Decision (EU) 2022/173.	
				MCA Decisions: MCA/10/44/D. MCA/D/17-2971.	
		MCA services	European Legislation: Decision 2008/294/EC as amended. MCA Decision: MCA/D/22-4662.		
			MCV services	European Legislation: Decision (EU) 2024/340.	
	5.149 5.341 5.385	MLT08 5.149 5.341 5.385		MCA Decision: MCA/D/22-4662.	
1785 – 1800	FIXED	FIXED			
	MOBILE 5.384A 5.388A	MOBILE 5.384A 5.388A			This band is not planned for IMT.
			Wireless audio PMSE equipment	National Legislation: S.L.399.40.	
				European Legislation: Decision 2014/641/EU.	

Frequency Band (MHz)	ITU Allocations and Footnotes (Relevant to Malta)	National Allocations and Footnotes	Major Utilisation	National and European legal instrument	Relevant CEPT and ITU deliverables and Notes
1800 – 1805	FIXED	Fixed			
	MOBILE 5.384A 5.388A	MOBILE 5.384A 5.388A			This band is not planned for IMT.
			Wireless audio PMSE equipment	National Legislation: S.L.399.40.	
				European Legislation: Decision 2014/641/EU.	
1805 – 1880	FIXED	FIXED			
	MOBILE 5.384A 5.388A	MOBILE 5.384A 5.388A	TRA-ECS	National Legislation: S.L.399.42. European Legislation: Decision (EU) 2022/173. MCA Decisions: MCA/10/44/D. MCA/D/17-2971.	
			MCA services	European Legislation: Decision 2008/294/EC as amended. MCA Decision: MCA/D/22-4662.	
			MCV services	European Legislation: Decision (EU) 2024/340. MCA Decision: MCA/D/22-4662.	
		MLT08			

Frequency Band (MHz)	ITU Allocations and Footnotes (Relevant to Malta)	National Allocations and Footnotes	Major Utilisation	National and European legal instrument	Relevant CEPT and ITU deliverables and Notes
1880 – 1885	FIXED	Fixed			
	MOBILE 5.384A 5.388A	MOBILE 5.384A 5.388A	DECT	National Legislation: S.L.399.40. European Legislation: Directive 91/287/EEC.	ERC Dec (94)03.
1885 – 1900	FIXED	Fixed			
	MOBILE 5.388A	MOBILE 5.388A	DECT	National Legislation: S.L.399.40. European Legislation: Directive 91/287/EEC.	ERC Dec (94)03.
	5.388	5.388			

Frequency Band (MHz)	ITU Allocations and Footnotes (Relevant to Malta)	National Allocations and Footnotes	Major Utilisation	National and European legal instrument	Relevant CEPT and ITU deliverables and Notes
1900 – 1930	FIXED	Fixed			
	MOBILE 5.388A	MOBILE 5.388A	TRA-ECS	National Legislation: S.L.399.42. European Legislation: Decision 2012/688/EU as amended. MCA Decision: MCA/D/22-4690.	FDD-Paired (1920-1980 MHz / 2110-2170 MHz).
					TDD-Unpaired (1900- 1920 MHz), ERC Rec (01)01.
			MCA services	European Legislation: Decision 2008/294/EC as amended. MCA Decision: MCA/D/22-4662.	MCA services limited within the band 1920- 1930 MHz.
			MCV services	European Legislation: Decision (EU) 2024/340. MCA Decision: MCA/D/22-4662.	MCV services limited within the band 1920- 1930 MHz.
	5.388	MLT08 5.388			

Frequency Band (MHz)	ITU Allocations and Footnotes (Relevant to Malta)	National Allocations and Footnotes	Major Utilisation	National and European legal instrument	Relevant CEPT and ITU deliverables and Notes
1930 – 1970	FIXED	Fixed			
	MOBILE 5.388A	MOBILE 5.388A	TRA-ECS	National Legislation: S.L.399.42. European Legislation: Decision 2012/688/EU as amended. MCA Decision: MCA/D/22-4690.	FDD-Paired (1920-1980 MHz / 2110-2170 MHz). ERC Rec (01)01.
			MCA services	European Legislation: Decision 2008/294/EC as amended. MCA Decision: MCA/D/22-4662.	
			MCV services	European Legislation: Decision (EU) 2024/340. MCA Decision: MCA/D/22-4662.	
	5.388	MLT08 5.388			

Frequency Band (MHz)	ITU Allocations and Footnotes (Relevant to Malta)	National Allocations and Footnotes	Major Utilisation	National and European legal instrument	Relevant CEPT and ITU deliverables and Notes
1970 – 1980	FIXED	Fixed			
	MOBILE 5.388A	MOBILE 5.388A	TRA-ECS	National Legislation: S.L.399.42. European Legislation: Decision 2012/688/EU as amended. MCA Decision: MCA/D/22-4690.	FDD-Paired (1920-1980 MHz / 2110-2170 MHz). ERC Rec (01)01.
		MLT08 5.388	MCA services	European Legislation: Decision 2008/294/EC as amended. MCA Decision: MCA/D/22-4662.	
	5.388		MCV services	European Legislation: Decision (EU) 2024/340. MCA Decision: MCA/D/22-4662.	
1980 – 2010	FIXED	Fixed			
	MOBILE	MOBILE			
	MOBILE-SATELLITE (E-s) 5.351A 5.388 5.389A	MOBILE-SATELLITE (E-s) 5.351A 5.388 5.389A	MSS	National Legislation: S.L.399.42. S.L.399.44. European Legislation: Decision 2007/98/EC.	IMT (satellite component).
2010 – 2025	FIXED	Fixed			
	MOBILE 5.388A	MOBILE 5.388A	Video PMSE applications	European Legislation: EU Decision 2016/339.	
	5.388	MLT08 5.388			

Frequency Band (MHz)	ITU Allocations and Footnotes (Relevant to Malta)	National Allocations and Footnotes	Major Utilisation	National and European legal instrument	Relevant CEPT and ITU deliverables and Notes
2025 – 2110	SPACE OPERATION (E-s) (s-s)				
	EARTH EXPLORATION-SATELLITE (E-s) (s-s)				
	FIXED	FIXED			ERC Rec T/R 13-01.
	MOBILE 5.391	MOBILE 5.391	SAB applications		Designated for SAP / SAB applications (ERC Rec 25-10).
	SPACE RESEARCH (E-s) (s-s)				
	5.392	5.392			
2110 – 2120	FIXED	Fixed			
	MOBILE 5.388A	MOBILE 5.388A	TRA-ECS	National Legislation: S.L.399.42. European Legislation: Decision 2012/688/EU as amended. MCA Decision: MCA/D/22-4690. European Legislation:	FDD-Paired (2110-2170 MHz / 1920-1980 MHz). ERC Rec (01)01.
			MCA services	European Legislation: Decision 2008/294/EC as amended. MCA Decision: MCA/D/22-4662.	
			MCV services	MCA/D/22-4662. European Legislation: Decision (EU) 2024/340. MCA Decision: MCA/D/22-4662.	
	SPACE RESEARCH (deep space) (E-s)				
	5.388	MLT08 5.388			

Frequency Band (MHz)	ITU Allocations and Footnotes (Relevant to Malta)	National Allocations and Footnotes	Major Utilisation	National and European legal instrument	Relevant CEPT and ITU deliverables and Notes
2120 - 2160	FIXED	Fixed			
	MOBILE 5.388A MOBILE 5.388A	TRA-ECS	National Legislation: S.L.399.42. European Legislation: Decision 2012/688/EU as amended. MCA Decision: MCA/D/22-4690.	FDD-Paired (2110-2170 MHz / 1920-1980 MHz). ERC Rec (01)01.	
			MCA services	European Legislation: Decision 2008/294/EC as amended. MCA Decision: MCA/D/22-4662.	
			MCV services	European Legislation: Decision (EU) 2024/340. MCA Decision: MCA/D/22-4662.	
	5.388	MLT08 5.388			

Frequency Band (MHz)	ITU Allocations and Footnotes (Relevant to Malta)	National Allocations and Footnotes	Major Utilisation	National and European legal instrument	Relevant CEPT and ITU deliverables and Notes
2160 – 2170	FIXED	Fixed			
	MOBILE 5.388A MOBILE 5.388A	TRA-ECS	National Legislation: S.L.399.42. European Legislation: Decision 2012/688/EU as amended. MCA Decision: MCA/D/22-4690.	FDD-Paired (2110-2170 MHz / 1920-1980 MHz). ERC Rec (01)01.	
		MCA services	MCA services	European Legislation: Decision 2008/294/EC as amended. MCA Decision: MCA/D/22-4662.	
	5.388	MLT08 5.388	MCV services	European Legislation: Decision (EU) 2024/340. MCA Decision: MCA/D/22-4662.	
2170 – 2200	FIXED	Fixed			
	MOBILE	MOBILE			
	MOBILE-SATELLITE (s-E) 5.351A	MOBILE-SATELLITE (s-E) 5.351A	MSS	National Legislation: S.L.399.42. S.L.399.44. European Legislation: Decision 2007/98/EC.	IMT (satellite component).
	5.388 5.389A	5.388 5.389A			

Frequency Band (MHz)	ITU Allocations and Footnotes (Relevant to Malta)	National Allocations and Footnotes	Major Utilisation	National and European legal instrument	Relevant CEPT and ITU deliverables and Notes
2200 – 2290	SPACE OPERATION (s-E) (s-s)				
	EARTH EXPLORATION-SATELLITE (s-E) (s-s)				
	FIXED	FIXED			ERC Rec T/R 13-01.
	MOBILE 5.391	MOBILE 5.391	SAB applications		Designated for SAP / SAB applications (ERC Rec 25-10).
	SPACE RESEARCH (s-E) (s-s)				
	5.392	5.392			
2290 - 2300	FIXED	FIXED			
	MOBILE except aeronautical mobile	MOBILE except aeronautical mobile			Designated for SAP / SAB applications (ERC Rec 25-10).
	SPACE RESEARCH (deep space) (s-E)				
2300 – 2400	FIXED	FIXED			No future assignments for
	MOBILE 5.384A	MOBILE 5.384A	SAB applications		fixed services and SAB applications shall be
	Amateur	Amateur	Amateur applications		considered.
	Radiolocation	Radiolocation			Band being considered for terrestrial systems capable of providing electronic communications systems on a shared basis with Primary services.

Frequency Band (MHz)	ITU Allocations and Footnotes (Relevant to Malta)	National Allocations and Footnotes	Major Utilisation	National and European legal instrument	Relevant CEPT and ITU deliverables and Notes
2400 – 2450	FIXED	FIXED			
	MOBILE	MOBILE			
	Amateur	Amateur	Amateur applications		
		Amateur-satellite			
	Radiolocation	Radiolocation			
	5.150 5.282	5.150 5.282	SRDs	National Legislation: S.L.399.40. European Legislation: Decision 2006/771/EC as amended. MCA Decision: MCA/D/22-4662.	ISM applications.
2450 – 2483.5	FIXED	FIXED			
	MOBILE	MOBILE			
	Radiolocation				
			SRDs	National Legislation: S.L.399.40. European Legislation: Decision 2006/771/EC as amended. MCA Decision: MCA/D/22-4662.	ISM applications
	5.150	5.150			

Frequency Band (MHz)	ITU Allocations and Footnotes (Relevant to Malta)	National Allocations and Footnotes	Major Utilisation	National and European legal instrument	Relevant CEPT and ITU deliverables and Notes
2483.5 – 2500	FIXED	FIXED			
	MOBILE	MOBILE			
	MOBILE-SATELLITE (s-E) 5.351A	MOBILE-SATELLITE (s-E) 5.351A	Mobile-satellite applications	National Legislation: S.L.399.42.	ECC Dec (09)02.
	RADIODETERMINATION-SATELLITE (s-E) 5.398				
	Radiolocation				
			SRDs	National Legislation: S.L.399.40.	ISM applications
	5,150 5,368 5,372A 5,402	5.150 5.368 5.372A 5.402		European Legislation: Decision 2006/771/EC as amended.	
2500 – 2520	FIXED 5.410	FIXED 5.410			
	MOBILE except aeronautical mobile 5.384A 5.409A	MOBILE except aeronautical mobile 5.384A 5.409A	TRA-ECS	National Legislation: S.L.399.42.	
				European Legislation: Decision 2008/477/EC as amended. MCA Decision: MCA/D/17-2971.	
			MCV services	European Legislation: Decision (EU) 2024/340. MCA Decision: MCA/D/22-4662.	
		MLT08			

MLT08

Frequency Band (MHz)	ITU Allocations and Footnotes (Relevant to Malta)	National Allocations and Footnotes	Major Utilisation	National and European legal instrument	Relevant CEPT and ITU deliverables and Notes
2520 – 2655	FIXED 5.410	FIXED 5.410			
	MOBILE except aeronautical mobile 5.384A 5.409A	MOBILE except aeronautical mobile 5.384A 5.409A	TRA-ECS	National Legislation: S.L.399.42. European Legislation: Decision 2008/477/EC as amended. MCA Decision: MCA/D/17-2971.	
			MCV services	European Legislation: Decision (EU) 2024/340. MCA Decision: MCA/D/22-4662.	MCV services limited within the band 2520- 2570 MHz, and 2620- 2690 MHz.
	BROADCASTING-SATELLITE 5.413 5.416				
	5.339 5.418B 5.418C	MLT08 5.339 5.418B 5.418C			

Frequency Band (MHz)	ITU Allocations and Footnotes (Relevant to Malta)	National Allocations and Footnotes	Major Utilisation	National and European legal instrument	Relevant CEPT and ITU deliverables and Notes
2655 – 2670	FIXED 5.410	FIXED 5.410			
	MOBILE except aeronautical mobile 5.384A 5.409A	MOBILE except aeronautical mobile 5.384A 5.409A	TRA-ECS	National Legislation: S.L.399.42. European Legislation: Decision 2008/477/EC as amended. MCA Decision: MCA/D/17-2971.	
			MCV services	European Legislation: Decision (EU) 2024/340. MCA Decision: MCA/D/22-4662.	
	BROADCASTING-SATELLITE 5.208B 5.413 5.416				
	Earth exploration-satellite (passive)	Earth exploration-satellite (passive)			
	Radio astronomy	Radio astronomy			
	Space research (passive)	Space research (passive)			
	5.149	MLT08 5.149			

Frequency Band (MHz)	ITU Allocations and Footnotes (Relevant to Malta)	National Allocations and Footnotes	Major Utilisation	National and European legal instrument	Relevant CEPT and ITU deliverables and Notes
2670 – 2690	FIXED 5.410	FIXED			
	MOBILE except aeronautical mobile 5.384A 5.409A	MOBILE except aeronautical mobile 5.384A 5.409A	TRA-ECS	National Legislation: S.L.399.42. European Legislation: Decision 2008/477/EC as amended. MCA Decision: MCA/D/17-2971.	
			MCV services	European Legislation: Decision (EU) 2024/340. MCA Decision: MCA/D/22-4662.	
	Earth exploration-satellite (passive)				
	Radio astronomy	Radio astronomy			
	Space research (passive) 5.149	MLT08 5.149			
2690 - 2700	EARTH EXPLORATION-SATELLITE (passive)	EARTH EXPLORATION-SATELLITE (passive)			All emissions prohibited.
	RADIO ASTRONOMY	RADIO ASTRONOMY			
	SPACE RESEARCH (passive) 5.340	SPACE RESEARCH (passive) 5.340			
2700 – 2900	AERONAUTICAL RADIONAVIGATION 5.337	AERONAUTICAL RADIONAVIGATION 5.337	Radionavigation applications		
	Radiolocation	Radiolocation			
	5.423	5.423			
2900 – 3100	RADIOLOCATION 5.424A	RADIOLOCATION 5.424A			
	RADIONAVIGATION 5.426	RADIONAVIGATION 5.426			

Frequency Band (MHz)	ITU Allocations and Footnotes (Relevant to Malta)	National Allocations and Footnotes	Major Utilisation	National and European legal instrument	Relevant CEPT and ITU deliverables and Notes
3100 – 3300	RADIOLOCATION	RADIOLOCATION			
	Earth exploration-satellite (active)	Earth exploration-satellite (active)			
	Space research (active)	Space research (active)			
	5.149	5.149			
3300 - 3400	RADIOLOCATION	RADIOLOCATION			
	5.149 5.429	5.149 5.429			
3400 – 3600	FIXED				
	FIXED-SATELLITE (s-E)				
	Mobile except aeronautical mobile 5.430A	MOBILE except aeronautical mobile 5.430A	TRA-ECS	National Legislation: S.L.399.42. European Legislation: Decision 2008/411/EC as amended. MCA Decision: MCA/D/21-4177.	
	Radiolocation				
		MLT08			

Frequency Band (MHz)	ITU Allocations and Footnotes (Relevant to Malta)	National Allocations and Footnotes	Major Utilisation	National and European legal instrument	Relevant CEPT and ITU deliverables and Notes
3600 – 3800	FIXED				
	FIXED-SATELLITE (s-E)	FIXED-SATELLITE (s-E)	FSS	MCA Decision: MCA/D/22-4662.	ECC Dec (05)09
	MOBILE except aeronautical mobile 5.434A	MOBILE except aeronautical mobile 5.434A MLT08	TRA-ECS	National Legislation: S.L.399.42. European Legislation: Decision 2008/411/EC as amended. MCA Decision: MCA/D/21-4177.	MCA/D/21-4177.
3800 - 4200	FIXED	FIXED			ERC Rec 12-08.
	FIXED-SATELLITE (s-E)	FIXED-SATELLITE (s-E)	FSS	MCA Decision: MCA/D/22-4662.	ECC Dec (05)09
	Mobile				
4200 - 4400	AERONAUTICAL RADIONAVIGATION 5.438	AERONAUTICAL RADIONAVIGATION 5.438	Radionavigation applications		Altimeters.
	AERONAUTICAL MOBILE (R) 5.436	AERONAUTICAL MOBILE (R) 5.436			
	5.437 5.440	5.437 5.440			
4400 - 4500	FIXED	FIXED			
	MOBILE	MOBILE			
4500 - 4800	FIXED	FIXED			
	FIXED-SATELLITE (s-E) 5.441	FIXED-SATELLITE (s-E) 5.441			ITU RR Appendix 30B.
	MOBILE	MOBILE	SRDs	European Legislation: Decision 2006/771/EC as amended. MCA Decision: MCA/D/22-4662.	

Frequency Band (MHz)	ITU Allocations and Footnotes (Relevant to Malta)	National Allocations and Footnotes	Major Utilisation	National and European legal instrument	Relevant CEPT and ITU deliverables and Notes
4800 – 4990	FIXED	FIXED			
	MOBILE 5.442	MOBILE except aeronautical mobile 5.442	SRDs	European Legislation: Decision 2006/771/EC as amended. MCA Decision: MCA/D/22-4662.	
	Radio astronomy	Radio astronomy			
	5.149 5.339	5.149 5.339			
4990 – 5000	FIXED	FIXED			
	MOBILE except aeronautical mobile	MOBILE except aeronautical mobile	SRDs	European Legislation: Decision 2006/771/EC as amended. MCA Decision: MCA/D/22-4662.	
	RADIO ASTRONOMY	RADIO ASTRONOMY			
	Space research (passive)				
	5.149	5.149			
5000 - 5010	AERONAUTICAL MOBILE-SATELLITE (R) 5.443AA	AERONAUTICAL MOBILE-SATELLITE (R) 5.443AA			
	AERONAUTICAL RADIONAVIGATION	AERONAUTICAL RADIONAVIGATION			
	RADIONAVIGATION-SATELLITE (E-s)	RADIONAVIGATION-SATELLITE (E-s)			For future use by Galileo,
			SRDs	European Legislation: Decision 2006/771/EC as amended. MCA Decision: MCA/D/22-4662.	

Frequency Band (MHz)	ITU Allocations and Footnotes (Relevant to Malta)	National Allocations and Footnotes	Major Utilisation	National and European legal instrument	Relevant CEPT and ITU deliverables and Notes
5010 - 5030	AERONAUTICAL MOBILE-SATELLITE (R) 5.443AA	AERONAUTICAL MOBILE-SATELLITE (R) 5.443AA			
	AERONAUTICAL RADIONAVIGATION	AERONAUTICAL RADIONAVIGATION			
	RADIONAVIGATION-SATELLITE (s-E) (s-s) 5.328B 5.443B	RADIONAVIGATION-SATELLITE (s-E) (s-s) 5.328B 5.443B			Satellite navigation (Galileo C1),
			SRDs	European Legislation: Decision 2006/771/EC as amended. MCA Decision: MCA/D/22-4662.	
5030 – 5091	AERONAUTICAL MOBILE (R) 5.443C	AERONAUTICAL MOBILE (R) 5.443C			
	AERONAUTICAL MOBILE-SATELLITE (R) 5.443D	AERONAUTICAL MOBILE-SATELLITE (R) 5.443D			
	AERONAUTICAL RADIONAVIGATION	AERONAUTICAL RADIONAVIGATION			
	5.444	5.444	SRDs	European Legislation: Decision 2006/771/EC as amended. MCA Decision: MCA/D/22-4662.	
5091 – 5150	AERONAUTICAL MOBILE 5.444B	AERONAUTICAL MOBILE 5.444B			
	AERONAUTICAL MOBILE-SATELLITE (R) 5.443AA	AERONAUTICAL MOBILE-SATELLITE (R) 5.443AA			
	AERONAUTICAL RADIONAVIGATION	AERONAUTICAL RADIONAVIGATION			
	FIXED-SATELLITE (E-s) 5.444A	FIXED-SATELLITE (E-s) 5.444A			
			SRDs	European Legislation: Decision 2006/771/EC as amended. MCA Decision: MCA/D/22-4662.	
	5.444	5.444			

Frequency Band (MHz)	ITU Allocations and Footnotes (Relevant to Malta)	National Allocations and Footnotes	Major Utilisation	National and European legal instrument	Relevant CEPT and ITU deliverables and Notes
5150 - 5250	AERONAUTICAL RADIONAVIGATION				
	FIXED-SATELLITE (E-s) 5.447A	FIXED-SATELLITE (E-s) 5.447A			
	MOBILE except aeronautical mobile 5.446A 5.446B	MOBILE except aeronautical mobile 5.446A 5.446B			The band 5150- 5200 MHz is reserved for BBDR radio applications (ECC Rec (08)04).
			SRDs	European Legislation: Decision 2006/771/EC as amended. MCA Decision: MCA/D/22-4662.	
			WAS/RLANs	European Legislation: Decision (EU) 2022/179 as amended. MCA Decision: MCA/D/22-4662.	
	5.446 5.446C 5.447B 5.447C	5.446 5.446C 5.447B 5.447C			

Frequency Band (MHz)	ITU Allocations and Footnotes (Relevant to Malta)	National Allocations and Footnotes	Major Utilisation	National and European legal instrument	Relevant CEPT and ITU deliverables and Notes
5250 - 5255	EARTH EXPLORATION-SATELLITE (active)				
	RADIOLOCATION	RADIOLOCATION			
	SPACE RESEARCH 5.447D				
	MOBILE except aeronautical mobile 5.446A 5.447F	MOBILE except aeronautical mobile 5.446A 5.447F			
			SRDs	European Legislation: Decision 2006/771/EC as amended. MCA Decision: MCA/D/22-4662.	
			WAS/RLANs	European Legislation: Decision (EU) 2022/179 as amended. MCA Decision: MCA/D/22-4662.	
	5.448A	5.448A			

ITU Allocations and Footnotes (Relevant to Malta)	National Allocations and Footnotes	Major Utilisation	National and European legal instrument	Relevant CEPT and ITU deliverables and Notes
EARTH EXPLORATION-SATELLITE (active)				
RADIOLOCATION	RADIOLOCATION			
SPACE RESEARCH (active)				
MOBILE except aeronautical mobile 5.446A 5.447F	MOBILE except aeronautical mobile 5.446A 5.447F			
		SRDs	European Legislation: Decision 2006/771/EC as amended. MCA Decision: MCA/D/22-4662.	
5 4484	5 4484	WAS/RLANs	European Legislation: Decision (EU) 2022/179 as amended. MCA Decision: MCA/D/22-4662	
EARTH EXPLORATION-SATELLITE				
SPACE RESEARCH (active) 5.448C				
AERONAUTICAL RADIONAVIGATION 5.449	AERONAUTICAL RADIONAVIGATION 5.449			
RADIOLOCATION 5.448D	RADIOLOCATION 5.448D			
		SRDs	European Legislation: Decision 2006/771/EC as amended. MCA Decision: MCA/D/22-4662.	
	(Relevant to Malta) EARTH EXPLORATION-SATELLITE (active) RADIOLOCATION SPACE RESEARCH (active) MOBILE except aeronautical mobile 5.446A 5.446A 5.448A EARTH EXPLORATION-SATELLITE (active) SPACE RESEARCH (active) 5.448A EARTH EXPLORATION-SATELLITE (active) 5.448B SPACE RESEARCH (active) 5.448 AERONAUTICAL RADIONAVIGATION 5.449	(Relevant to Malta)EARTH EXPLORATION-SATELLITE (active)RADIOLOCATIONRADIOLOCATIONSPACE RESEARCH (active)MOBILE except aeronautical mobile 5.446A 5.447F5.446A 5.447F5.446A 5.447F5.448A5.448A5.448AEARTH EXPLORATION-SATELLITE (active) 5.448BSPACE RESEARCH (active) 5.448CAERONAUTICAL RADIONAVIGATION 5.449AERONAUTICAL RADIONAVIGATION 5.449	(Relevant to Malta) EARTH EXPLORATION-SATELLITE (active) RADIOLOCATION RADIOLOCATION SPACE RESEARCH (active) MOBILE except aeronautical mobile 5.446A 5.447F MOBILE except aeronautical mobile 5.446A 5.447F SRDs SRDs WAS/RLANS 5.448A 5.448A SA48A 5.448A EARTH EXPLORATION-SATELLITE (active) 5.448B SPACE RESEARCH (active) 5.448C AERONAUTICAL RADIONAVIGATION 5.448D RADIOLOCATION 5.448D	(Relevant to Malta) legal instrument EARTH EXPLORATION-SATELLITE (active) RADIOLOCATION RADIOLOCATION RADIOLOCATION SPACE RESEARCH (active) MOBILE except aeronautical mobile 5.446A 5.447F MOBILE except aeronautical mobile 5.446A 5.447F SRDs European Legislation: Decision 2006/771/EC as amended. Decision (EU) 2022/179 as amended. S.448A 5.448A 5.448A S.448A 5.448A S.448A 5.448A SPACE RESEARCH (active) MOBILE except aeronautical mobile 5.448A S.448A 5.448A S.448A 5.448A S.448A 5.448A SPACE RESEARCH (active) 5.448A SPACE RESEARCH (active) 5.448A SPACE RESEARCH (active) 5.448A SPACE RESEARCH (active) 5.448C SPACE RESEARCH (active) 5.448C SPACE RESEARCH (active) S.448C SPACE RESEARCH (active) S.449 RADIOLOCATION 5.

Frequency Band (MHz)	ITU Allocations and Footnotes (Relevant to Malta)	National Allocations and Footnotes	Major Utilisation	National and European legal instrument	Relevant CEPT and ITU deliverables and Notes
5460 – 5470	RADIONAVIGATION 5.449	RADIONAVIGATION 5.449			
	EARTH EXPLORATION-SATELLITE (active)				
	SPACE RESEARCH (active)				
	RADIOLOCATION 5.448D	RADIOLOCATION 5.448D			
	5 4400	5 4400	SRDs	European Legislation: Decision 2006/771/EC as amended. MCA Decision:	
5470 – 5570	5.448B MARITIME RADIONAVIGATION	5.448B MARITIME RADIONAVIGATION		MCA/D/22-4662.	
5470 - 5570					
	MOBILE except aeronautical mobile MOBILE except aeronautical mobile 5.446A 5.450A		SRDs	European Legislation: Decision 2006/771/EC as amended. MCA Decision: MCA/D/22-4662.	
		WAS/RLANs	European Legislation: Decision (EU) 2022/179 as amended. MCA Decision: MCA/D/22-4662.		
	EARTH EXPLORATION-SATELLITE (active)				
	SPACE RESEARCH (active)				
	RADIOLOCATION 5.450B	RADIOLOCATION 5.450B			
	5.448B	5.448B			

5570 - 5650 MARITIME RADIONAVIGATION MARITIME RADIONAVIGATION Intervent (Comparing the comparing the compari	Frequency Band (MHz)	ITU Allocations and Footnotes (Relevant to Malta)	National Allocations and Footnotes	Major Utilisation	National and European legal instrument	Relevant CEPT and ITU deliverables and Notes
5.446A 5.450A RADIOLOCATION 5.450B Meteorological radars Image: Company Legislation: Decision: 2006/771/EC as amended. NCA Decision: MCA Decision: MCAD224662. MCAD224662. WAS/RLANs WAS/RLANs MCA Decision: MCAD224662. WAS/RLANs MCA Decision: MCAD224662.	5570 - 5650	MARITIME RADIONAVIGATION	MARITIME RADIONAVIGATION			
SRDs European Legislation: Decision 2006/771/EC as amended. WAS/RLANs European Legislation: MCA/D/22-4662. WAS/RLANs European Legislation: Decision (EU) 2022/179 as amended. MCA Decision: MCA/D/22-4662. MCA Decision: MCA/D/22-4662.		MOBILE except aeronautical mobile 5.446A 5.450A	MOBILE except aeronautical mobile 5.446A 5.450A			
Decision 2006/77/EC as amended. WAS/RLANs European Legisiation: Decision (EU) 2022/179 as amended. MCA Decision: MCA/D/22-4662.		RADIOLOCATION 5.450B	RADIOLOCATION 5.450B	Meteorological radars		
Decision (EU) 2022/179 as amended. MCA/D/22-4662.				SRDs	Decision 2006/771/EC as amended.	
5 452				WAS/RLANs	European Legislation: Decision (EU) 2022/179 as amended. MCA Decision:	
		E 450	E 450			

Frequency Band (MHz)	ITU Allocations and Footnotes (Relevant to Malta)	National Allocations and Footnotes	Major Utilisation	National and European legal instrument	Relevant CEPT and ITU deliverables and Notes
5650 – 5725	RADIOLOCATION	RADIOLOCATION			
	MOBILE except aeronautical mobile 5.446A 5.450A	MOBILE except aeronautical mobile 5.446A 5.450A			
	Space research (deep space)				
	Amateur	Amateur	Amateur applications		
		Amateur-satellite (E-s)			Amateur-satellite applications limited within the band 5650-5670 MHz.
			SRDs	European Legislation: Decision 2006/771/EC as amended. MCA Decision: MCA/D/22-4662.	
			WAS/RLANs	European Legislation: Decision (EU) 2022/179 as amended. MCA Decision: MCA/D/22-4662.	
	5.282	5.282			

Frequency Band (MHz)	ITU Allocations and Footnotes (Relevant to Malta)	National Allocations and Footnotes	Major Utilisation	National and European legal instrument	Relevant CEPT and ITU deliverables and Notes
5725 – 5830	FIXED-SATELLITE (E-s)	FIXED-SATELLITE (E-s)			
	RADIOLOCATION	RADIOLOCATION			
	Amateur	Amateur	Amateur applications		
		Mobile			Earmarked for BFWA applications within the band 5725-5855 MHz (ECC Rec (06)04).
	5.150	5.150	SRDs	National Legislation: S.L.399.40. European Legislation: Decision 2006/771/EC as amended. MCA Decision: MCA/D/22-4662.	ISM applications (5725- 5875 MHz).
5830 - 5850	FIXED-SATELLITE (E-s)	FIXED-SATELLITE (E-s)			
	RADIOLOCATION	RADIOLOCATION			
	Amateur	Amateur	Amateur applications		
	Amateur-satellite (s-E)	Amateur-satellite (s-E)	Amateur applications		
		Mobile			Earmarked for BFWA applications within the band 5725-5855 MHz (ECC Rec (06)04).
			SRDs	National Legislation: S.L.399.40. European Legislation: Decision 2006/771/EC as amended. MCA Decision: MCA/D/22-4662.	ISM applications (5725- 5875 MHz).
	5.150	5.150			

ean Relevant CEPT and ITU deliverables and Notes
Earmarked for BFWA applications within the band 5725-5855 MHz (ECC Rec (06)04).
ISM applications (5725- 5875 MHz). IC as
Safety related applications of ITS within the band 5875-5925 MHz. The band 5855- 5875 MHz is earmarked for the non-safety related applications of ITS (ECC Rec (08)01).

Frequency Band (MHz)	ITU Allocations and Footnotes (Relevant to Malta)	National Allocations and Footnotes	Major Utilisation	National and European legal instrument	Relevant CEPT and ITU deliverables and Notes
5925 – 6700	FIXED	FIXED	Fixed links		No future assignments in the 6425-6700 MHz band. ERC Rec 14-01, ERC Rec 14-02 & ECC Rec (14)06.
	FIXED-SATELLITE (E-s) 5.457A 5.457B	FIXED-SATELLITE (E-s) 5.457A	FSS	MCA Decision: MCA/D/22-4662.	ECC Dec (05)09
	MOBILE 5.457E	MOBILE 5.457E			The band 6425- 7125 MHz is being considered for either IMT or WAS/RLANs or both (on a shared basis).
		Earth exploration-satellite (passive)			
			SRDs	European Legislation: Decision 2006/771/EC as amended. MCA Decision: MCA/D/22-4662.	ECC Dec (11)02 (limited to the band 6000- 6700 MHz).
			ITS	National Legislation: S.L.399.40. European Legislation: Decision (EU) 2020/1426.	The band 5925-5935MHz shall be designated to ITS depending on national circumstances
			WAS/RLANs	European Legislation: Decision (EU) 2021/1067 as amended. MCA Decision: MCA/D/22-4662.	WAS is limited to the 5945-6425 MHz band.
	5.149 5.440 5.458	5.149 5.440 5.458			

Frequency Band (MHz)	ITU Allocations and Footnotes (Relevant to Malta)	National Allocations and Footnotes	Major Utilisation	National and European legal instrument	Relevant CEPT and ITU deliverables and Notes
6700 – 7075	FIXED	FIXED	Fixed links		No future assignments in the band. ERC Rec 14-02.
	FIXED-SATELLITE (E-s) (s-E) 5.441	FIXED-SATELLITE (E-s) (s-E) 5.441			ITU RR Appendix 30B.
	MOBILE 5.457E	MOBILE 5.457E			The band 6425- 7125 MHz is being considered for either IMT or WAS/RLANs or both (on a shared basis).
		Earth exploration-satellite (passive)			
	5.458 5.458A 5.458B	5.458 5.458A 5.458B	SRDs	European Legislation: Decision 2006/771/EC as amended. MCA Decision: MCA/D/22-4662.	ECC Dec (11)02.
7075 – 7145	FIXED	5.436 5.436A 5.436B	Fixed links	MCA/D/22-4002.	
7075 - 7145	FIXED	FIXED			No future assignments in the 7075-7125 MHz band. ECC Rec (02)06 & ERC Rec 14-02.
	MOBILE 5.547E	MOBILE 5.457E			The band 6425- 7125 MHz is being considered for either IMT or WAS/RLANs or both (on a shared basis).
		Earth exploration-satellite (passive)			
			SRDs	European Legislation: Decision 2006/771/EC as amended. MCA Decision: MCA/D/22-4662.	ECC Dec (11)02.
	5.458	5.458			

Frequency Band (MHz)	ITU Allocations and Footnotes (Relevant to Malta)	National Allocations and Footnotes	Major Utilisation	National and European legal instrument	Relevant CEPT and ITU deliverables and Notes
7145 – 7190	FIXED	FIXED	Fixed links		ECC Rec (02)06.
	MOBILE	MOBILE			
	SPACE RESEARCH (deep space) (E-s)	SPACE RESEARCH (deep space) (E-s)			
		Earth exploration-satellite (passive)			
			SRDs	European Legislation: Decision 2006/771/EC as amended. MCA Decision:	ECC Dec (11)02.
	5.458	5.458		MCA/D/22-4662.	
7190 – 7235	EARTH EXPLORATION-SATELLITE (E-s) 5.460A 5.460B	EARTH EXPLORATION-SATELLITE (E-s) 5.460A 5.460B			
	FIXED	FIXED	Fixed links		ECC Rec (02)06.
	MOBILE	MOBILE			
	SPACE RESEARCH (E-s) 5.460				
	5.458	5.458	SRDs	European Legislation: Decision 2006/771/EC as amended. MCA Decision: MCA/D/22-4662.	ECC Dec (11)02.
7235 – 7250	FIXED	FIXED	Fixed links		ECC Rec (02)06.
	EARTH EXPLORATION-SATELLITE (E-s) 5.460A	EARTH EXPLORATION-SATELLITE (E-s) 5.460A			
	MOBILE				
		Space Research (E-s)			
			SRDs	European Legislation: Decision 2006/771/EC as amended. MCA Decision: MCA/D/22-4662.	ECC Dec (11)02.
	5.458	5.458			

Frequency Band (MHz)	ITU Allocations and Footnotes (Relevant to Malta)	National Allocations and Footnotes	Major Utilisation	National and European legal instrument	Relevant CEPT and ITU deliverables and Notes
7250 – 7300	FIXED	FIXED	Fixed links		ECC Rec (02)06.
	FIXED-SATELLITE (s-E)	FIXED-SATELLITE (s-E)			
	MOBILE	MOBILE			
	5.461	5.461	SRDs	European Legislation: Decision 2006/771/EC as amended. MCA Decision: MCA/D/22-4662.	ECC Dec (11)02.
7300 – 7375	FIXED	FIXED	Fixed links		ECC Rec (02)06.
	FIXED-SATELLITE (s-E)	FIXED-SATELLITE (s-E)			
	MOBILE except aeronautical mobile	MOBILE except aeronautical mobile			
	5.461	5.461	SRDs	European Legislation: Decision 2006/771/EC as amended. MCA Decision: MCA/D/22-4662.	ECC Dec (11)02.
7375 – 7450	FIXED	FIXED	Fixed links		ECC Rec (02)06.
	FIXED-SATELLITE (s-E)	FIXED-SATELLITE (s-E)			
	MOBILE except aeronautical mobile	MOBILE except aeronautical mobile			
	MARITIME MOBILE-SATELLITE (s-E) 5.461AA 5.461AB	MARITIME MOBILE-SATELLITE (s-E) 5.461AA 5.461AB			
			SRDs	European Legislation: Decision 2006/771/EC as amended. MCA Decision: MCA/D/22-4662.	ECC Dec (11)02.

Frequency Band (MHz)	ITU Allocations and Footnotes (Relevant to Malta)	National Allocations and Footnotes	Major Utilisation	National and European legal instrument	Relevant CEPT and ITU deliverables and Notes
7450 – 7550	FIXED	FIXED	Fixed links		ECC Rec (02)06.
	FIXED-SATELLITE (s-E)	FIXED-SATELLITE (s-E)			
	METEOROLOGICAL-SATELLITE (s-E)	METEOROLOGICAL-SATELLITE (s-E)			
	MOBILE except aeronautical mobile	MOBILE except aeronautical mobile			
	MARITIME MOBILE-SATELLITE (s-E) 5.461AA 5.461AB	MARITIME MOBILE-SATELLITE (s-E) 5.461AA 5.461AB			
	5.461A 5.461AC	5.461A 5.461AC	SRDs	Decision 2006/771/EC as amended. MCA Decision:	ECC Dec (11)02.
7550 – 7750	FIXED	FIXED	Fixed links		ECC Rec (02)06.
	FIXED-SATELLITE (s-E)	FIXED-SATELLITE (s-E)		legal instrument European Legislation: Decision 2006/771/EC as amended. MCA Decision: MCA/D/22-4662. European Legislation: Decision 2006/771/EC as amended. MCA/D/22-4662. European Legislation: Decision 2006/771/EC as amended. MCA Decision: MCA/D/22-4662. European Legislation: Decision 2006/771/EC as amended.	
	MOBILE except aeronautical mobile	MOBILE except aeronautical mobile			
	MARITIME MOBILE-SATELLITE (s-E) 5.461AA 5.461AB	MARITIME MOBILE-SATELLITE (s-E) 5.461AA 5.461AB			
	5.461AC	5.461AC	SRDs	Decision 2006/771/EC as amended. MCA Decision:	ECC Dec (11)02.
7750 – 7900	FIXED	FIXED	Fixed links		ECC Rec (02)06.
	METEOROLOGICAL-SATELLITE (s-E) 5.461B	METEOROLOGICAL-SATELLITE (s-E) 5.461B			
	MOBILE except aeronautical mobile	MOBILE except aeronautical mobile			
			SRDs	Decision 2006/771/EC as amended. MCA Decision: MCA/D/22-4662. European Legislation: Decision 2006/771/EC as amended. MCA Decision: MCA/D/22-4662. European Legislation: MCA/D/22-4662. European Legislation: MCA/D/22-4662. European Legislation: MCA/D/22-4662. MCA Decision 2006/771/EC as amended. MCA Decision 2006/771/EC as amended. MCA Decision:	ECC Dec (11)02.

Frequency Band (MHz)	ITU Allocations and Footnotes (Relevant to Malta)	National Allocations and Footnotes	Major Utilisation	National and European legal instrument	Relevant CEPT and ITU deliverables and Notes
7900 – 8025	FIXED	FIXED	Fixed links		ECC Rec (02)06.
	FIXED-SATELLITE (E-s)	FIXED-SATELLITE (E-s)			
	MOBILE	MOBILE			
	5.461	5.461	SRDs	MCA/D/22-4662.	ECC Dec (11)02.
8025 - 8175	EARTH EXPLORATION-SATELLITE (s-E)	EARTH EXPLORATION-SATELLITE (s-E)		legal instrument European Legislation: Decision 2006/771/EC as amended. MCA Decision:	
	FIXED	FIXED	Fixed links		ECC Rec (02)06.
	FIXED-SATELLITE (E-s)	FIXED-SATELLITE (E-s)			
	MOBILE 5.463	MOBILE 5.463			
	5.462A	5.462A	SRDs	Decision 2006/771/EC as amended. MCA Decision:	ECC Dec (11)02.
8175 – 8215	EARTH EXPLORATION-SATELLITE (s-E)	EARTH EXPLORATION-SATELLITE (s-E)			
	FIXED	FIXED	Fixed links		ECC Rec (02)06.
	FIXED-SATELLITE (E-s)	FIXED-SATELLITE (E-s)			
	METEOROLOGICAL-SATELLITE (E-s)	METEOROLOGICAL-SATELLITE (E-s)			
	MOBILE 5.463	MOBILE 5.463		Decision 2006/771/EC as amended. MCA Decision: MCA/D/22-4662. European Legislation: Decision 2006/771/EC as amended. MCA Decision: MCA/D/22-4662. European Legislation: Decision 2006/771/EC as amended. MCA Decision:	
			SRDs	Decision 2006/771/EC as amended. MCA Decision:	ECC Dec (11)02.
	5.462A	5.462A			

Frequency Band (MHz)	ITU Allocations and Footnotes (Relevant to Malta)	National Allocations and Footnotes	Major Utilisation	National and European legal instrument	Relevant CEPT and ITU deliverables and Notes
8215 - 8400	EARTH EXPLORATION SATELLITE (s-E)	EARTH EXPLORATION SATELLITE (s-E)			
	FIXED	FIXED	Fixed links		ECC Rec (02)06.
	FIXED-SATELLITE (E-s)	FIXED-SATELLITE (E-s)			
	MOBILE 5.463				
	5.462A	5.462A	SRDs	European Legislation: Decision 2006/771/EC as amended. MCA Decision: MCA/D/22-4662.	ECC Dec (11)02.
8400 - 8500	FIXED	FIXED	Fixed links		ECC Rec (02)06.
	MOBILE except aeronautical mobile				
			SRDs	European Legislation: Decision 2006/771/EC as amended. MCA Decision: MCA/D/22-4662.	ECC Dec (11)02.
	SPACE RESEARCH (s-E) 5.465	SPACE RESEARCH (s-E) 5.465			
8500 - 8550	RADIOLOCATION	RADIOLOCATION	Radiolocation applications		
			SRDs	European Legislation: Decision 2006/771/EC as amended. MCA Decision: MCA/D/22-4662.	

Frequency Band (MHz)	ITU Allocations and Footnotes (Relevant to Malta)	National Allocations and Footnotes	Major Utilisation	National and European legal instrument	Relevant CEPT and ITU deliverables and Notes
8550 – 8650	EARTH EXPLORATION-SATELLITE (active)	EARTH EXPLORATION-SATELLITE (active)			
	RADIOLOCATION	RADIOLOCATION	Radiolocation applications		
	SPACE RESEARCH (active)	SPACE RESEARCH (active)			
	5.469A	5.469A	SRDs	European Legislation: Decision 2006/771/EC as amended. MCA Decision: MCA/D/22-4662.	
8650 - 8750	RADIOLOCATION	RADIOLOCATION	Radiolocation applications		
			SRDs	European Legislation: Decision 2006/771/EC as amended. MCA Decision: MCA/D/22-4662.	
8750 - 8850	RADIOLOCATION	RADIOLOCATION	Radiolocation applications		
	AERONAUTICAL RADIONAVIGATION 5.470	AERONAUTICAL RADIONAVIGATION 5.470			
			SRDs	European Legislation: Decision 2006/771/EC as amended. MCA Decision: MCA/D/22-4662.	
8850 – 9000	RADIOLOCATION	RADIOLOCATION	Radiolocation applications		
	MARITIME RADIONAVIGATION 5.472	MARITIME RADIONAVIGATION 5.472	Radionavigation applications		
			SRDs	European Legislation: Decision 2006/771/EC as amended. MCA Decision: MCA/D/22-4662.	

Frequency Band (MHz)	ITU Allocations and Footnotes (Relevant to Malta)	National Allocations and Footnotes	Major Utilisation	National and European legal instrument	Relevant CEPT and ITU deliverables and Notes
9000 – 9200	AERONAUTICAL RADIONAVIGATION 5.337	AERONAUTICAL RADIONAVIGATION 5.337	Radionavigation applications		
	RADIOLOCATION	RADIOLOCATION	Radiolocation applications		
			SRDs	European Legislation: Decision 2006/771/EC as amended. MCA Decision: MCA/D/22-4662.	
9200 - 9300	RADIOLOCATION	RADIOLOCATION	Radiolocation applications		
	EARTH EXPLORATION-SATELLITE (active) 5.474A 5.474B 5.474C	EARTH EXPLORATION-SATELLITE (active) 5.474A 5.474B 5.474C			
	MARITIME RADIONAVIGATION 5.472	MARITIME RADIONAVIGATION5.472	Radionavigation applications		
			SRDs	European Legislation: Decision 2006/771/EC as amended.	
	5.474 5.474D	5.474 5.474D		MCA Decision: MCA/D/22-4662.	
9300 - 9500	RADIONAVIGATION 5.475	RADIONAVIGATION 5.475	Radionavigation applications	WCA/D/22-4002.	
0000 0000	EARTH EXPLORATION-SATELLITE (active)	EARTH EXPLORATION-SATELLITE (active)			
	SPACE RESEARCH (active)	SPACE RESEARCH (active)			
	RADIOLOCATION	RADIOLOCATION	Radiolocation applications		Weather radars.
			SRDs	European Legislation: Decision 2006/771/EC as amended. MCA Decision: MCA/D/22-4662.	
	5.427 5.474 5.475A 5.475B 5.476A	5.427 5.474 5.475A 5.475B 5.476A			

Frequency Band (MHz)	ITU Allocations and Footnotes (Relevant to Malta)	National Allocations and Footnotes	Major Utilisation	National and European legal instrument	Relevant CEPT and ITU deliverables and Notes
9500 - 9800	EARTH EXPLORATION-SATELLITE (active)	EARTH EXPLORATION-SATELLITE (active)			
	RADIOLOCATION	RADIOLOCATION	Radiolocation applications		
	RADIONAVIGATION				
	SPACE RESEARCH (active)	SPACE RESEARCH (active)			
	5.476A	5.476A	SRDs	European Legislation: Decision 2006/771/EC as amended. MCA Decision: MCA/D/22-4662.	
9800 - 9900	RADIOLOCATION	RADIOLOCATION		legal instrument European Legislation: Decision 2006/771/EC as amended. MCA Decision:	
	Earth exploration-satellite (active)	Earth exploration-satellite (active)			
	Space research (active)	Space research (active)			
	Fixed				
			SRDs	Decision 2006/771/EC as amended.	
	5.478A 5.478B	5.478A 5.478B		MCA/D/22-4662.	
9900 - 10000	RADIOLOCATION	RADIOLOCATION			
	EARTH EXPLORATION-SATELLITE (active) 5.474A 5.474B 5.474C	EARTH EXPLORATION-SATELLITE (active) 5.474A 5.474B 5.474C			
	Fixed	Fixed			
			SRDs	Decision 2006/771/EC as	
	5.479 5.474D	5.479 5.474D			

Part C:

Radio Spectrum from 10 GHz to 3 000 GHz

Frequency Band (GHz)	ITU Allocations and Footnotes (Relevant to Malta)	National Allocations and Footnotes	Major Utilisation	National and European legal instruments	Notes
10 – 10.4	FIXED	FIXED	Fixed links		ERC Rec 12-05.
	MOBILE	MOBILE			ERC Rec 25-10.
	RADIOLOCATION	RADIOLOCATION			
	EARTH EXPLORATION-SATELLITE (active) 5.474A 5.474B 5.474C	EARTH EXPLORATION-SATELLITE (active) 5.474A 5.474B 5.474C			
	Amateur	Amateur	Amateur applications		
			SRDs	National and European legal instruments European Legislation: Decision 2006/771/EC as amended. MCA Decision: MCA/D/22-4662. European Legislation: Decision (EU) 2024/340. MCA Decision: MCA/D/22-4662. European Legislation: Decision (EU) 2024/340. MCA Decision: MCA/D/22-4662. European Legislation: Decision 2006/771/EC as amended. MCA Decision: MCA/D/22-4662.	
	5.479 5.474D	MLT01 MLT04 5.479 5.474D	UWB	Decision (EU) 2024/340. MCA Decision:	ECC Dec (06)08.
10.4 – 10.45	FIXED	FIXED	Fixed links		ERC Rec 12-05.
	MOBILE	MOBILE		European Legislation: Decision (EU) 2024/340. MCA Decision: MCA/D/22-4662.	ERC Rec 25-10.
	RADIOLOCATION	RADIOLOCATION			
	Amateur	Amateur	Amateur applications		
				Decision 2006/771/EC as amended. MCA Decision:	
		MLT04			

((((

Frequency Band (GHz)	ITU Allocations and Footnotes (Relevant to Malta)	National Allocations and Footnotes	Major Utilisation	National and European legal instruments	Notes
10.45 – 10.5	RADIOLOCATION	RADIOLOCATION			
	Amateur	Amateur	Amateur applications	legal instruments	
	Amateur-satellite	Amateur-satellite			
			SRDs		
10.5 – 10.55	FIXED	FIXED	Fixed links	legal instruments European Legislation: Decision 2006/771/EC as amended. MCA Decision: MCA/D/22-4662. European Legislation: Decision 2006/771/EC as amended. MCA Decision: MCA/D/22-4662. European Legislation: Decision 2006/771/EC as amended. European Legislation: MCA/D/22-4662. European Legislation: MCA/D/22-4662. MCA Decision: MCA/D/22-4662. MCA Decision: Decision 2006/771/EC as amended. MCA Decision:	ERC Rec 12-05.
	MOBILE	MOBILE			ERC Rec 25-10.
	Radiolocation	Radiolocation			
			SRDs		
10.55 – 10.6	FIXED	FIXED	Fixed links		ERC Rec 12-05.
	MOBILE except aeronautical mobile	MOBILE except aeronautical mobile			
	Radiolocation	Radiolocation		Decision 2006/771/EC as amended. MCA Decision: MCA/D/22-4662. European Legislation: Decision 2006/771/EC as amended. MCA Decision: MCA/D/22-4662. European Legislation: Decision 2006/771/EC as amended. MCA Decision:	
			SRDs	Decision 2006/771/EC as amended. MCA Decision:	

Frequency Band (GHz)	ITU Allocations and Footnotes (Relevant to Malta)	National Allocations and Footnotes	Major Utilisation	National and European legal instruments	Notes
10.6 – 10.68	EARTH EXPLORATION-SATELLITE (passive)	EARTH EXPLORATION-SATELLITE (passive)			
	FIXED	FIXED	Fixed links		ERC Rec 12-05.
	MOBILE except aeronautical mobile	MOBILE except aeronautical mobile			ERC Rec 25-10.
	RADIO ASTRONOMY	RADIO ASTRONOMY			
	SPACE RESEARCH (passive)	SPACE RESEARCH (passive)			
	Radiolocation 5.149 5.482 5.482A	Radiolocation 5.149 5.482 5.482A			
10.68 – 10.7	EARTH EXPLORATION-SATELLITE (passive)	EARTH EXPLORATION-SATELLITE (passive)			All emissions prohibited
	RADIO ASTRONOMY	RADIO ASTRONOMY			
	SPACE RESEARCH (passive)	SPACE RESEARCH (passive)			
	5.340	5.340			
10.7 – 10.95	FIXED	FIXED	Fixed links		Fixed service limited to high-capacity fixed links (ERC Rec 12-06).
	FIXED-SATELLITE (s-E) 5.441 (E-s) 5.484	FIXED-SATELLITE (s-E) 5.441 (E-s) 5.484	FSS	National Legislation: S.L.399.40. MCA Decision: MCA/D/22-4662.	ITU RR Appendix 30B (10.7-10.95 GHz / 11.2- 11.45 GHz). ERC Dec (00)08. ECC Dec (06)03. ECC Dec (05)11. ECC Dec (05)10.
	MOBILE except aeronautical mobile	MOBILE except aeronautical mobile			

Frequency Band (GHz)	ITU Allocations and Footnotes (Relevant to Malta)	National Allocations and Footnotes	Major Utilisation	National and European legal instruments	Notes
10.95 – 11.2	FIXED	FIXED	Fixed links		Fixed service limited to high-capacity fixed links (ERC Rec 12-06).
	FIXED-SATELLITE (s-E) 5.484A 5.484B (E-s) 5.484	FIXED-SATELLITE (s-E) 5.484A 5.484B (E-s) 5.484	FSS	National Legislation: S.L.399.40. MCA Decision: MCA/D/22-4662.	ITU RR Appendix 30B (10.7-10.95 GHz / 11.2- 11.45 GHz). ERC Dec (00)08. ECC Dec (06)03. ECC Dec (05)11.
	MOBILE except aeronautical mobile	MOBILE except aeronautical mobile			
11.2 – 11.45	FIXED	FIXED	Fixed links		Fixed service limited to high-capacity fixed links (ERC Rec 12-06).
	FIXED-SATELLITE (s-E) 5.441 (E-s) 5.484	FIXED-SATELLITE (s-E) 5.441 (E-s) 5.484	FSS	National Legislation: S.L.399.40. MCA Decision: MCA/D/22-4662.	ITU RR Appendix 30B (10.7-10.95 GHz / 11.2- 11.45 GHz). ERC Dec (00)08. ECC Dec (06)03. ECC Dec (05)11.
	MOBILE except aeronautical mobile	MOBILE except aeronautical mobile			
11.45 – 11.7	FIXED	FIXED	Fixed links		Fixed service limited to high-capacity fixed links (ERC Rec 12-06).
	FIXED-SATELLITE (s-E) 5.484A 5.484B (E-s) 5.484	FIXED-SATELLITE (s-E) 5.484A 5.484B (E-s) 5.484	FSS	National Legislation: S.L.399.40. MCA Decision: MCA/D/22-4662.	ITU RR Appendix 30B (10.7-10.95 GHz / 11.2- 11.45 GHz). ERC Dec (00)08. ECC Dec (06)03. ECC Dec (05)11.
	MOBILE except aeronautical mobile	MOBILE except aeronautical mobile			

Frequency Band (GHz)	ITU Allocations and Footnotes (Relevant to Malta)	National Allocations and Footnotes	Major Utilisation	National and European legal instruments	Notes
11.7 – 12.5	FIXED	FIXED	Fixed links		No future assignments for fixed links in this band shall be considered
	MOBILE except aeronautical mobile	MOBILE except aeronautical mobile			
	BROADCASTING				
	BROADCASTING-SATELLITE 5.492	BROADCASTING-SATELLITE 5.492	Satellite broadcasting FSS	MCA Decision: MCA/D/22-4662.	ITU RR Appendix 30. ERC Dec (00)08. ECC Dec (06)03.
	5.487 5.487A	5.487 5.487A			
12.5 – 12.75	FIXED-SATELLITE (s-E) 5.484A 5.484B (E-s)	FIXED-SATELLITE (s-E) 5.484A (E-s)	FSS	National Legislation: S.L.399.40. MCA Decision: MCA/D/22-4662.	ECC Dec (06)03. ECC Dec (05)11. ECC Dec (05)10.
12.75 – 13.25	FIXED	FIXED	Fixed links		ERC Rec 12-02.
	FIXED-SATELLITE (E-s) 5.441 5.496A	FIXED-SATELLITE (E-s) 5.441 5.496A			ITU RR Appendix 30B.
	MOBILE				
	Space research (deep space) (s-E)				
13.25 – 13.4	EARTH EXPLORATION-SATELLITE (active)				
	AERONAUTICAL RADIONAVIGATION 5.497	AERONAUTICAL RADIONAVIGATION 5.497			Aeronautical radionavigation service limited to Doppler navigation aids.
	SPACE RESEARCH (active)	SPACE RESEARCH (active)			
	5.498A	5.498A			

Frequency Band (GHz)	ITU Allocations and Footnotes (Relevant to Malta)	National Allocations and Footnotes	Major Utilisation	National and European legal instruments	Notes
13.4 – 13.65	EARTH EXPLORATION-SATELLITE (active)	EARTH EXPLORATION-SATELLITE (active)			
	FIXED-SATELLITE (s-E) 5.499A 5.499B	FIXED-SATELLITE (s-E) 5.499A 5.499B			
	RADIOLOCATION	RADIOLOCATION			
	SPACE RESEARCH 5.499C 5.499D	SPACE RESEARCH 5.499C 5.499D			
	Standard frequency and time signal- satellite (E-s)				
	5.500 5.501B 5.499E	5.501B 5.499E	SRDs	MCA Decision: MCA/D/22-4662.	ERC Rec 70-03.
13.65 – 13.75	EARTH EXPLORATION-SATELLITE (active)	EARTH EXPLORATION-SATELLITE (active)			
	RADIOLOCATION	RADIOLOCATION			
	SPACE RESEARCH 5.501A	SPACE RESEARCH 5.501A			
	Standard frequency and time signal- satellite (E-s)				
	5.500 5.501B	5.501B	SRDs	MCA Decision: MCA/D/22-4662.	ERC Rec 70-03.
13.75 – 14.0	FIXED-SATELLITE (E-s) 5.484A	FIXED-SATELLITE (E-s) 5.484A	FSS		
	RADIOLOCATION	RADIOLOCATION			
	Earth exploration-satellite				
	Standard frequency and time signal- satellite (E-s)				
	Space research	Space research			
			SRDs	MCA Decision: MCA/D/22-4662.	ERC Rec 70-03.
	5.500 5.502 5.503	5.502 5.503			

Frequency Band (GHz)	ITU Allocations and Footnotes (Relevant to Malta)	National Allocations and Footnotes	Major Utilisation	National and European legal instruments	Notes
14.0 – 14.25	FIXED-SATELLITE (E-s) 5.457A 5.457B 5.484A 5.506 5.506B 5.484B	FIXED-SATELLITE (E-s) 5.457A 5.457B 5.484A 5.506 5.506B 5.484B	FSS	MCA Decision: MCA/D/22-4662.	ERC Rec 13-03. ECC Dec (06)03. ECC Dec (05)10.
	RADIONAVIGATION 5.504				
	Mobile-satellite (E-s) 5.504B 5.504C 5.506A	Mobile-satellite (E-s) 5.504B 5.504C 5.506A	MSS	National Legislation: S.L.399.40.	ECC Dec (05)11.
	Space research	Space research			
	5.504A	5.504A			
14.25 – 14.3	FIXED-SATELLITE (E-s) 5.457A 5.457B 5.484A 5.506 5.506B 5.484B	FIXED-SATELLITE (E-s) 5.457A 5.457B 5.484A 5.506 5.506B 5.484B	FSS	MCA Decision: MCA/D/22-4662.	ERC Rec 13-03. ECC Dec (05)10.
	RADIONAVIGATION 5.504				
	Mobile-satellite (E-s) 5.504B 5.506A 5.508A	Mobile-satellite (E-s) 5.504B 5.506A 5.508A	MSS	National Legislation: S.L.399.40.	ECC Dec (05)11.
	Space research	Space research			
	5.508 5.504A	5.504A			
14.3 – 14.4	FIXED				
	FIXED-SATELLITE (E-s) 5.457A 5.457B 5.484A 5.506 5.506B 5.484B	FIXED-SATELLITE (E-s) 5.457A 5.457B 5.484A 5.506 5.506B 5.484B	FSS	MCA Decision: MCA/D/22-4662.	ERC Rec 13-03. ECC Dec (05)10.
	MOBILE except aeronautical mobile				
	Mobile-satellite (E-s) 5.504B 5.506A 5.509A	Mobile-satellite (E-s) 5.504B 5.506A 5.509A	MSS	National Legislation: S.L.399.40.	ECC Dec (05)11.
	Radionavigation-satellite				
	5.504A	5.504A			

ITU Allocations and Footnotes (Relevant to Malta)	National Allocations and Footnotes	Major Utilisation	National and European legal instruments	Notes
FIXED				
FIXED-SATELLITE (E-s) 5.457A 5.457B 5.484A 5.506 5.506B 5.484B	FIXED-SATELLITE (E-s) 5.457A 5.457B 5.484A 5.506 5.506B 5.484B	FSS	MCA Decision: MCA/D/22-4662.	ERC Rec 13-03. ECC Dec (05)10.
MOBILE except aeronautical mobile				
Mobile-satellite (E-s) 5.504B 5.506A 5.509A	Mobile-satellite (E-s) 5.504B 5.506A 5.509A	MSS	National Legislation: S.L.399.40.	ECC Dec (05)11.
Space research (s-E)				
5.504A	5.504A			
FIXED				
FIXED-SATELLITE (E-s) 5.457A 5.457B 5.484A 5.506 5.506B	FIXED-SATELLITE (E-s) 5.457A 5.457B 5.484A 5.506 5.506B	FSS	MCA Decision: MCA/D/22-4662.	ERC Rec 13-03. ECC Dec (05)10.
MOBILE except aeronautical mobile				
Mobile-satellite (E-s) 5.504B 5.506A 5.509A	Mobile-satellite (E-s)	MSS	National Legislation: S.L.399.40.	ECC Dec (05)11.
Radio astronomy	Radio astronomy			
5.149 5.504A	5.149 5.504A			
FIXED	FIXED	Fixed links		ITU-R F.636-5.
FIXED-SATELLITE (E-s) 5.509B 5.509C 5.509D 5.509E 5.509F 5.510	FIXED-SATELLITE (E-s) 5.509B 5.509C 5.509D 5.509E 5.509F 5.510			
MOBILE	MOBILE			
Space research 5.509G				
FIXED	FIXED	Fixed links		ITU-R F.636-5.
FIXED-SATELLITE (E-s) 5.510				
MOBILE	MOBILE			
Space research 5.509G				
	(Relevant to Malta)FIXEDFIXED-SATELLITE (E-s) 5.457A 5.457B5.484A 5.506 5.506B 5.484BMOBILE except aeronautical mobileMobile-satellite (E-s) 5.504B 5.506A5.509ASpace research (s-E)5.504AFIXEDFIXED-SATELLITE (E-s) 5.457A 5.457B5.484A 5.506 5.506BMOBILE except aeronautical mobileMobile-satellite (E-s) 5.457A 5.457B5.484A 5.506 5.506BMOBILE except aeronautical mobileMobile-satellite (E-s) 5.504B 5.506A5.509ARadio astronomy5.149 5.504AFIXEDFIXED-SATELLITE (E-s) 5.509B 5.509C5.509D 5.509E 5.509F 5.510MOBILESpace research 5.509GFIXEDFIXEDFIXEDFIXEDSpace research 5.509GFIXEDFIXEDFIXEDFIXEDFIXEDFIXEDFIXEDSpace research 5.509GFIXED <td>(Relevant to Malta) FIXED FIXED-SATELLITE (E-s) 5.457A 5.457B 5.484A 5.506 5.506B 5.484B MOBILE except aeronautical mobile Mobile-satellite (E-s) 5.504B 5.506A 5.509A Space research (s-E) 5.504A FIXED-SATELLITE (E-s) 5.457A 5.457B 5.484A 5.506 5.504B 5.506A 5.504A FIXED FIXED-SATELLITE (E-s) 5.457A 5.457B 5.484A 5.506 5.506B MOBILE except aeronautical mobile Mobile-satellite (E-s) 5.457A 5.457B 5.484A 5.506 5.506B MOBILE except aeronautical mobile Mobile-satellite (E-s) 5.457A 5.457B 5.484A 5.506 5.506B MOBILE except aeronautical mobile Mobile-satellite (E-s) 5.504B 5.506A 5.509A Radio astronomy S.149 5.504A S.149 5.504A FIXED FI</td> <td>(Relevant to Malta)Image: Constraint of the second state of t</td> <td>Relevant to Malta)Image: Constraint of Market StateImage: Constraint of Market StateImage: Constraint of Market StateFIXEDFIXED-SATELLITE (E-s) 5.457A5.457B5.457A5.457B5.457A5.457A5.484A5.5065.506B5.484B5.5065.506B5.484A5.506MCA Decision: MCA/D22-4662.MOBILE except aeronautical mobileMobile-satellite (E-s) 5.504B5.504AMSSNational Legislation: S.1.399.40.Space research (s-E)S.504A5.504A5.504AS.504AS.504AFIXEDFIXED-SATELLITE (E-s) 5.457A5.457BS.505MCA Decision: MCA/D22-4662.MOBILE except aeronautical mobileFIXED-SATELLITE (E-s) 5.457A5.457BS.506S.504A5.506S.506BS.506BMCA Decision: MCA/D22-4662.FIXED-SATELLITE (E-s) 5.457A5.457BS.505MCA Decision: MCA/D22-4662.MOBILE except aeronautical mobileMSSMational Legislation: S.1.399.40.S.1.399.40.MOBILE except aeronautical mobileMSSNational Legislation: S.1.399.40.S.1.399.40.MOBILE except aeronautical mobileMobile-satellite (E-s) 5.504BS.506AMobile-satellite (E-s) 5.504BMobile-satellite (E-s) 5.504BS.504AS.149S.504AS.1499.40.S.149S.504AS.149S.504AS.1499.40.S.149S.504AS.149S.504AS.1499.40.S.149S.504AS.149S.504AS.1499.40.S.149S.504AS.149S.504A<</td>	(Relevant to Malta) FIXED FIXED-SATELLITE (E-s) 5.457A 5.457B 5.484A 5.506 5.506B 5.484B MOBILE except aeronautical mobile Mobile-satellite (E-s) 5.504B 5.506A 5.509A Space research (s-E) 5.504A FIXED-SATELLITE (E-s) 5.457A 5.457B 5.484A 5.506 5.504B 5.506A 5.504A FIXED FIXED-SATELLITE (E-s) 5.457A 5.457B 5.484A 5.506 5.506B MOBILE except aeronautical mobile Mobile-satellite (E-s) 5.457A 5.457B 5.484A 5.506 5.506B MOBILE except aeronautical mobile Mobile-satellite (E-s) 5.457A 5.457B 5.484A 5.506 5.506B MOBILE except aeronautical mobile Mobile-satellite (E-s) 5.504B 5.506A 5.509A Radio astronomy S.149 5.504A S.149 5.504A FIXED FI	(Relevant to Malta)Image: Constraint of the second state of t	Relevant to Malta)Image: Constraint of Market StateImage: Constraint of Market StateImage: Constraint of Market StateFIXEDFIXED-SATELLITE (E-s) 5.457A5.457B5.457A5.457B5.457A5.457A5.484A5.5065.506B5.484B5.5065.506B5.484A5.506MCA Decision: MCA/D22-4662.MOBILE except aeronautical mobileMobile-satellite (E-s) 5.504B5.504AMSSNational Legislation: S.1.399.40.Space research (s-E)S.504A5.504A5.504AS.504AS.504AFIXEDFIXED-SATELLITE (E-s) 5.457A5.457BS.505MCA Decision: MCA/D22-4662.MOBILE except aeronautical mobileFIXED-SATELLITE (E-s) 5.457A5.457BS.506S.504A5.506S.506BS.506BMCA Decision: MCA/D22-4662.FIXED-SATELLITE (E-s) 5.457A5.457BS.505MCA Decision: MCA/D22-4662.MOBILE except aeronautical mobileMSSMational Legislation: S.1.399.40.S.1.399.40.MOBILE except aeronautical mobileMSSNational Legislation: S.1.399.40.S.1.399.40.MOBILE except aeronautical mobileMobile-satellite (E-s) 5.504BS.506AMobile-satellite (E-s) 5.504BMobile-satellite (E-s) 5.504BS.504AS.149S.504AS.1499.40.S.149S.504AS.149S.504AS.1499.40.S.149S.504AS.149S.504AS.1499.40.S.149S.504AS.149S.504AS.1499.40.S.149S.504AS.149S.504A<

Frequency Band (GHz)	ITU Allocations and Footnotes (Relevant to Malta)	National Allocations and Footnotes	Major Utilisation	National and European legal instruments	Notes
14.8 – 15.35	FIXED	FIXED	Fixed links		ITU-R F.636-5.
	MOBILE	MOBILE			
	Space research 5.510A				
	5.339	5.339			
15.35 – 15.4	EARTH EXPLORATION-SATELLITE (passive)	EARTH EXPLORATION-SATELLITE (passive)			All emissions prohibited.
	RADIO ASTRONOMY	RADIO ASTRONOMY			
	SPACE RESEARCH (passive)	SPACE RESEARCH (passive)			
	5.340	5.340			
15.4 – 15.41	RADIOLOCATION 5.511E 5.511F	RADIOLOCATION 5.511E 5.511F			
	AERONAUTICAL RADIONAVIGATION	AERONAUTICAL RADIONAVIGATION			
15.41 – 15.43	RADIOLOCATION 5.511E 5.511F	RADIOLOCATION 5.511E 5.511F			
	AERONAUTICAL RADIONAVIGATION	AERONAUTICAL RADIONAVIGATION			
	Aeronautical mobile (OR) 5.511G	Aeronautical mobile (OR) 5.511G			
15.43 – 15.63	FIXED-SATELLITE (E-s) 5.511A	FIXED-SATELLITE (E-s) 5.511A			
	RADIOLOCATION 5.511E 5.511F	RADIOLOCATION 5.511E 5.511F			
	AERONAUTICAL RADIONAVIGATION	AERONAUTICAL RADIONAVIGATION			
	Aeronautical mobile (OR) 5.511G	Aeronautical mobile (OR) 5.511G			
	5.511C	5.511C			
15.63 – 15.7	RADIOLOCATION 5.511E 5.511F	RADIOLOCATION 5.511E 5.511F			
	AERONAUTICAL RADIONAVIGATION	AERONAUTICAL RADIONAVIGATION			
	Aeronautical mobile (OR) 5.511G	Aeronautical mobile (OR) 5.511G			
15.7 – 16.6	RADIOLOCATION	RADIOLOCATION			
16.6 – 17.1	RADIOLOCATION	RADIOLOCATION			
	Space research (deep space) (E-s)				

Frequency Band (GHz)	ITU Allocations and Footnotes (Relevant to Malta)	National Allocations and Footnotes	Major Utilisation	National and European legal instruments	Notes
17.1 – 17.2	RADIOLOCATION	RADIOLOCATION			
			SRDs	European Legislation: Decision 2006/771/EC as amended. MCA Decision: MCA/D/22-4662.	
17.2 – 17.3	EARTH EXPLORATION-SATELLITE (active)	EARTH EXPLORATION-SATELLITE (active)			
	RADIOLOCATION	RADIOLOCATION			
	SPACE RESEARCH (active)	SPACE RESEARCH (active)			
	5.513A	5.513A	SRDs	European Legislation: Decision 2006/771/EC as amended. MCA Decision: MCA/D/22-4662.	
17.3 – 17.7	FIXED-SATELLITE (E-s) 5.516 (s-E) 5.516A 5.516B	FIXED-SATELLITE (E-s) 5.516 (s-E) 5.516A 5.516B	FSS	MCA Decision: MCA/D/22-4662.	ITU RR Appendix 30A. ECC Dec (05)08. ECC Dec (13)01. ECC Dec (15)04.
	Radiolocation	Radiolocation			
7.7 – 18.1	FIXED	FIXED	Fixed links		ERC Rec 12-03.
	FIXED-SATELLITE (s-E) 5.484A 5.517A 5.517B (E-s) 5.516	FIXED-SATELLITE (s-E) 5.484A 5.517A 5.517B (E-s) 5.516	FSS	MCA Decision: MCA/D/22-4662.	ITU RR Appendix 30A. ECC Dec (13)01. EC /Dec (15)04.
	MOBILE				

Frequency Band (GHz)	ITU Allocations and Footnotes (Relevant to Malta)	National Allocations and Footnotes	Major Utilisation	National and European legal instruments	Notes
18.1 – 18.4	FIXED	FIXED	Fixed links		ERC Rec 12-03.
	FIXED-SATELLITE (s-E) 5.484A 5.516B 5.517A 5.517B (E-s) 5.520	FIXED-SATELLITE (s-E) 5.484A 5.516B 5.517A 5.517B (E-s) 5.520	FSS	MCA Decision: MCA/D/22-4662.	ECC Dec (13)01. ECC Dec (15)04.
	INTER-SATELLITE 5.521A				
	MOBILE				
		METEOROLOGICAL-SATELLITE (s-E)			
	5.519	5.519			
18.4 –18.6	FIXED	FIXED	Fixed links		ERC Rec 12-03.
	FIXED-SATELLITE (s-E) 5.484A 5.516B 5.517A	FIXED-SATELLITE (s-E) 5.484A 5.516B 5.517A	FSS	MCA Decision: MCA/D/22-4662.	ECC Dec (13)01. ECC Dec (15)04.
	INTER-SATELLITE 5.521A				
	MOBILE				
18.6 – 18.8	EARTH EXPLORATION-SATELLITE (passive)				
	FIXED	FIXED	Fixed links		ERC Rec 12-03.
	FIXED-SATELLITE (s-E) 5.517A 5.522B	FIXED-SATELLITE (s-E) 5.522B	FSS	MCA Decision: MCA/D/22-4662.	ECC Dec (13)01. ECC Dec (15)04.
	MOBILE except aeronautical mobile				
	Space research (passive)				
	5.522A	5.522A			
8.8 – 19.3	FIXED	FIXED	Fixed links		ERC Rec 12-03.
	FIXED-SATELLITE (s-E) 5.516B 5.517A 5.517B 5.523A	FIXED-SATELLITE (s-E) 5.516B 5.517A 5.517B 5.523A	FSS	MCA Decision: MCA/D/22-4662.	ECC Dec (13)01. ECC Dec (15)04.
	INTER-SATELLITE 5.521A				
	MOBILE				

Frequency Band (GHz)	ITU Allocations and Footnotes (Relevant to Malta)	National Allocations and Footnotes	Major Utilisation	National and European legal instruments	Notes
19.3 – 19.7	FIXED	FIXED	Fixed links		ERC Rec 12-03.
	FIXED-SATELLITE (s-E) (E-s) 5.517A 5.517B 5.523B 5.523C 5.523D 5.523E	FIXED-SATELLITE (s-E) (E-s) 5.517A 5.517B 5.523B 5.523C 5.523D 5.523E	FSS	MCA Decision: MCA/D/22-4662.	ECC Dec (13)01. ECC Dec (15)04.
	INTER-SATELLITE 5.521A 5.523DA				
	MOBILE				
19.7 – 20.1	FIXED-SATELLITE (s-E) 5.484A 5.516B 5.517B 5.484B 5.527A	FIXED-SATELLITE (s-E) 5.484A 5.516B 5.517B 5.484B 5.527A	FSS	National Legislation: S.L.399.40.	ECC Dec (05)08. ECC Dec (06)03. ECC Dec (13)01. ECC Dec (15)04.
	INTER-SATELLITE 5.521A				
	Mobile-satellite (s-E)	Mobile-satellite (s-E)			
20.1 – 20.2	FIXED-SATELLITE (s-E) 5.484A 5.516B 5.517B 5.484B 5.527A	FIXED-SATELLITE (s-E) 5.484A 5.516B 5.517B 5.484B 5.527A	FSS	National Legislation: S.L.399.40.	ECC Dec (05)08. ECC Dec (06)03. ECC Dec (13)01. ECC Dec (15)04.
	INTER-SATELLITE 5.521A				
	MOBILE-SATELLITE (s-E)	MOBILE-SATELLITE (s-E)			
	5.525 5.526 5.527 5.528	5.525 5.526 5.527 5.528			
20.2 – 21.2	FIXED-SATELLITE (s-E)	FIXED-SATELLITE (s-E)			
	MOBILE-SATELLITE (s-E)	MOBILE-SATELLITE (s-E)			
	Standard frequency and time signal- satellite (s-E)				
	5.529A	5.529A			
21.2 – 21.4	EARTH EXPLORATION-SATELLITE (passive)	EARTH EXPLORATION-SATELLITE (passive)			
	FIXED	FIXED			
	MOBILE	MOBILE			Designated for SAP / SAB applications (ERC Rec 25-10).
	SPACE RESEARCH (passive)	SPACE RESEARCH (passive)			

Frequency Band (GHz)	ITU Allocations and Footnotes (Relevant to Malta)	National Allocations and Footnotes	Major Utilisation	National and European legal instruments	Notes
21.4 – 22	FIXED				
	MOBILE				
	BROADCASTING-SATELLITE 5.208B	BROADCASTING-SATELLITE			
	5.530A 5.530B	MLT09 5.530A 5.530B	SRR	National Legislation: S.L.399.40. European Legislation: Decision 2005/50/EC as amended.	In the band 21.65 – 22 GHz.
22 – 22.2	FIXED	FIXED	Fixed links		ERC Rec T/R 13-02.
	MOBILE except aeronautical mobile 5.531A 5.531B 5.531C 5.531D 5.531F	MOBILE except aeronautical mobile 5.531A 5.531B 5.531C 5.531D 5.531F			
	5.149	MLT09 5.149	SRR	National Legislation: S.L.399.40. European Legislation: Decision 2005/50/EC as amended.	
22.2 – 22.21	FIXED	FIXED	Fixed links		ERC Rec T/R 13-02.
	MOBILE except aeronautical mobile	MOBILE except aeronautical mobile			
			SRR	National Legislation: S.L.399.40. European Legislation: Decision 2005/50/EC as amended.	
	5.149	MLT09 5.149			

Frequency Band (GHz)	ITU Allocations and Footnotes (Relevant to Malta)	National Allocations and Footnotes	Major Utilisation	National and European legal instruments	Notes
22.21 – 22.5	EARTH EXPLORATION-SATELLITE (passive)				
	FIXED	FIXED	Fixed links		ERC Rec T/R 13-02.
	MOBILE except aeronautical mobile	MOBILE except aeronautical mobile			
	RADIO ASTRONOMY				
	SPACE RESEARCH (passive)				
	5.149 5.532	MLT09 5.149 5.532	SRR	National Legislation: S.L.399.40. European Legislation: Decision 2005/50/EC as amended.	
22.5 – 22.55	FIXED	FIXED	Fixed links		ERC Rec T/R 13-02.
	MOBILE	MOBILE			
		MLT09		S.L.399.40.	
22.55 – 23.15	FIXED	FIXED	Fixed links		ERC Rec T/R 13-02.
	INTER-SATELLITE 5.338A				
	MOBILE	MOBILE			The band 22.6-23 GHz is designated for SAP / SAB applications (ERC Rec 25-10).
	SPACE RESEARCH (E-s) 5.532A	SPACE RESEARCH (passive)			
	5.149	MLT09 5.149	SRR	National Legislation: S.L.399.40. European Legislation: Decision 2005/50/EC as amended.	

Frequency Band (GHz)	ITU Allocations and Footnotes (Relevant to Malta)	National Allocations and Footnotes	Major Utilisation	National and European legal instruments	Notes
23.15 – 23.55	FIXED	FIXED	Fixed links		ERC Rec T/R 13-02.
	INTER-SATELLITE 5.338A	INTER-SATELLITE 5.338A			
	MOBILE	MOBILE			
		MLT09	SRR	National Legislation: S.L.399.40. European Legislation: Decision 2005/50/EC as amended.	
23.55 – 23.6	FIXED	FIXED	Fixed links		ERC Rec T/R 13-02.
	MOBILE	MOBILE			
		MLT09	SRR	National Legislation: S.L.399.40. European Legislation: Decision 2005/50/EC as amended.	
23.6 – 24	EARTH EXPLORATION-SATELLITE (passive)	EARTH EXPLORATION-SATELLITE (passive)			All emissions prohibited
	RADIO ASTRONOMY	RADIO ASTRONOMY			
	SPACE RESEARCH (passive)	SPACE RESEARCH (passive)			
	5.340	MLT09 5.340			

Frequency Band (GHz)	ITU Allocations and Footnotes (Relevant to Malta)	National Allocations and Footnotes	Major Utilisation	National and European legal instruments	Notes
24 – 24.05	AMATEUR	AMATEUR	Amateur applications		
	AMATEUR-SATELLITE	AMATEUR-SATELLITE			
			SRDs	National Legislation: S.L.399.40.	ISM applications. ERC Rec 70-03.
	5.150 MLT09 5.150	5.150	SRR	National Legislation: S.L.399.40. European Legislation: Decision 2005/50/EC as amended.	
24.05 – 24.25	RADIOLOCATION	RADIOLOCATION			
	Amateur	Amateur	Amateur applications		
	Earth exploration-satellite (active)	Earth exploration-satellite (active)			
			SRDs	National Legislation: S.L.399.40. European Legislation: Decision 2006/771/EC as amended. MCA Decision: MCA/D/22-4662.	ISM applications. ERC Rec 70-03. ECC Dec (11)02.
			SRR	National Legislation: S.L.399.40. European Legislation: Decision 2005/50/EC as amended.	
	5.150	MLT09 5.150			

Frequency Band (GHz)	ITU Allocations and Footnotes (Relevant to Malta)	National Allocations and Footnotes	Major Utilisation	National and European legal instruments	Notes
24.25 – 24.45	FIXED	FIXED			Limited to SAP / SAB applications on a temporary basis (ERC Rec 25-10).
	MOBILE except aeronautical mobile 5.338A 5.532AB	MOBILE except aeronautical mobile 5.338A 5.532AB		European Legislation: Decision (EU) 2019/784 as amended. MCA Decision: MCA/D/21-4177.	Band earmarked for TRA- ECS.
			SRDs	European Legislation: Decision 2006/771/EC as amended. MCA Decision: MCA/D/22-4662.	ECC Dec (11)02.
			SRR	National Legislation: S.L.399.40. European Legislation: Decision 2005/50/EC as amended.	
		MLT08 MLT09			

Frequency Band (GHz)	ITU Allocations and Footnotes (Relevant to Malta)	National Allocations and Footnotes	Major Utilisation	National and European legal instruments	Notes
24.45 – 24.5	FIXED	FIXED			Limited to SAP / SAB applications on a temporary basis (ERC Rec 25-10).
	MOBILE except aeronautical mobile 5.338A 5.532AB	MOBILE except aeronautical mobile 5.338A 5.532AB		European Legislation: Decision (EU) 2019/784 as amended. MCA Decision:	Band earmarked for TRA- ECS.
				MCA/D/21-4177.	
	INTER-SATELLITE		SRDs	European Legislation: Decision 2006/771/EC as amended. MCA Decision: MCA/D/22-4662.	ECC Dec (11)02.
			SRR	National Legislation: S.L.399.40. European Legislation: Decision 2005/50/EC as amended.	
		MLT08 MLT09			

Frequency Band (GHz)	ITU Allocations and Footnotes (Relevant to Malta)	National Allocations and Footnotes	Major Utilisation	National and European legal instruments	Notes
24.5 - 24.65	FIXED				
	INTER-SATELLITE				
	MOBILE except aeronautical mobile 5.338A 5.532AB	MOBILE except aeronautical mobile 5.338A 5.532AB		European Legislation: Decision (EU) 2019/784 as amended. MCA Decision: MCA/D/21-4177.	Band earmarked for TRA- ECS.
			SRDs	European Legislation: Decision 2006/771/EC as amended. MCA Decision: MCA/D/22-4662.	ECC Dec (11)02.
			SRR	National Legislation: S.L.399.40. European Legislation: Decision 2005/50/EC as amended.	
		MLT08 MLT09			

Frequency Band (GHz)	ITU Allocations and Footnotes (Relevant to Malta)	National Allocations and Footnotes	Major Utilisation	National and European legal instruments	Notes
24.65 – 24.75	FIXED				ERC Rec T/R 13-02.
	INTER-SATELLITE				
	FIXED-SATELLITE (E-s) 5.532B	FIXED-SATELLITE (E-s) 5.532B			
	MOBILE except aeronautical mobile 5.338A 5.532AB	MOBILE except aeronautical mobile 5.338A 5.532AB		European Legislation: Decision (EU) 2019/784 as amended. MCA Decision: MCA/D/21-4177.	Band earmarked for TR/ ECS.
			SRDs	European Legislation: Decision 2006/771/EC as amended. MCA Decision: MCA/D/22-4662.	
			SRR	National Legislation: S.L.399.40. European Legislation: Decision 2005/50/EC as amended.	
		MLT08 MLT09			

Frequency Band (GHz)	ITU Allocations and Footnotes (Relevant to Malta)	National Allocations and Footnotes	Major Utilisation	National and European legal instruments	Notes
24.75 – 25.25	FIXED				
	FIXED-SATELLITE (E-s) 5.532B	FIXED-SATELLITE (E-s) 5.532B			
	MOBILE except aeronautical mobile 5.338A 5.532AB	MOBILE except aeronautical mobile 5.338A 5.532AB		European Legislation: Decision (EU) 2019/784 as amended. MCA Decision:	Band earmarked for TRA- ECS.
				MCA/D/21-4177.	
			SRDs	European Legislation: Decision 2006/771/EC as amended. MCA Decision: MCA/D/22-4662.	
			SRR	National Legislation: S.L.399.40. European Legislation: Decision 2005/50/EC as amended.	
		MLT08 MLT09			

Frequency Band (GHz)	ITU Allocations and Footnotes (Relevant to Malta)	National Allocations and Footnotes	Major Utilisation	National and European legal instruments	Notes
25.25 – 25.5	FIXED				
	INTER-SATELLITE 5.536	INTER-SATELLITE 5.536			
	MOBILE 5.338A 5.532AB	MOBILE 5.338A 5.532AB		European Legislation: Decision (EU) 2019/784 as amended.	Band earmarked for TRA- ECS.
				MCA Decision: MCA/D/21-4177.	
	Standard frequency and time signal- satellite (E-s)				
			SRDs	European Legislation: Decision 2006/771/EC as amended.	ECC Dec (11)02.
				MCA Decision: MCA/D/22-4662.	
			SRR	National Legislation: S.L.399.40.	
				European Legislation: Decision 2005/50/EC as amended.	
		MLT08 MLT09			

Frequency Band (GHz)	ITU Allocations and Footnotes (Relevant to Malta)	National Allocations and Footnotes	Major Utilisation	National and European legal instruments	Notes
25.5 – 26.5	EARTH EXPLORATION-SATELLITE (s-E)	Earth exploration-satellite (s-E)			
	FIXED				
	INTER-SATELLITE 5.536	INTER-SATELLITE 5.536			
	MOBILE 5.538A 5.532AB	MOBILE 5.538A 5.532AB		European Legislation: Decision (EU) 2019/784 as amended. MCA Decision: MCA/D/21-4177.	Band earmarked for TRA- ECS.
	SPACE RESEARCH (s-E)	SPACE RESEARCH (s-E)			
	Standard frequency and time signal- satellite (E-s)				
			SRDs	European Legislation: Decision 2006/771/EC as amended. MCA Decision: MCA/D/22-4662.	ECC Dec (11)02.
			SRR	National Legislation: S.L.399.40. European Legislation: Decision 2005/50/EC as amended.	
	5.536A	MLT08 MLT09 5.536A			

Frequency Band (GHz)	ITU Allocations and Footnotes (Relevant to Malta)	National Allocations and Footnotes	Major Utilisation	National and European legal instruments	Notes
26.5 – 27	EARTH EXPLORATION-SATELLITE (s-E) 5.536B	Earth exploration-satellite (s-E) 5.536B			
	FIXED				
	INTER-SATELLITE 5.536	INTER-SATELLITE 5.536			
	MOBILE 5.538A 5.532AB	MOBILE 5.538A 5.532AB		European Legislation: Decision (EU) 2019/784 as amended. MCA Decision: MCA/D/21-4177.	Band earmarked for TRA- ECS.
	SPACE RESEARCH (s-E)	SPACE RESEARCH (s-E)			
	Standard frequency and time signal- satellite (E-s)				
			SRDs	European Legislation: Decision 2006/771/EC as amended. MCA Decision: MCA/D/22-4662.	
			SRR	National Legislation: S.L.399.40. European Legislation: Decision 2005/50/EC as amended.	In the 26.5-26.65 GHz band.
	5.536A	MLT08 MLT09 5.536A			

Frequency Band (GHz)	ITU Allocations and Footnotes (Relevant to Malta)	National Allocations and Footnotes	Major Utilisation	National and European legal instruments	Notes
27 – 27.5	FIXED				
	INTER-SATELLITE 5.536	INTER-SATELLITE 5.536			
	MOBILE 5.538A 5.532AB	MOBILE 5.538A 5.532AB		European Legislation: Decision (EU) 2019/784 as amended. MCA Decision: MCA/D/21-4177.	Band earmarked for TRA- ECS.
		Earth exploration-satellite (s-E)			
27.5 – 28.5	FIXED	FIXED			ECC Dec (05)01 & ERC Rec T/R 13-02.
	FIXED-SATELLITE (E-s) 5.484A 5.516B 5.517A 5.517B 5.539	FIXED-SATELLITE (E-s) 5.484A 5.516B 5.517A 5.517B 5.539	FSS	MCA Decision: MCA/D/22-4662.	ECC Dec (13)01 (limited to the bands 27.5- 27.8285 GHz and 28.4445-28.5 GHz). ECC Dec (15)04.
	INTER-SATELLITE 5.521A				
	MOBILE				
	5.538 5.540	5.538 5.540`			
28.5 – 29.1	FIXED	FIXED			ECC Dec (05)01 & ERC Rec T/R 13-02.
	FIXED-SATELLITE (E-s) 5.484A 5.516B 5.517A 5.517B 5.523A 5.539	FIXED-SATELLITE (E-s) 5.484A 5.516B 5.517A 5.517B 5.523A 5.539	FSS	MCA Decision: MCA/D/22-4662.	ECC Dec (13)01 (limited to the band 28.5-28.8365 GHz). ECC Dec (15)04.
	INTER-SATELLITE 5.521A				
	MOBILE				
	Earth exploration-satellite (E-s) 5.541	Earth exploration-satellite (E-s) 5.541			
	5.540	5.540			

Frequency Band (GHz)	ITU Allocations and Footnotes (Relevant to Malta)	National Allocations and Footnotes	Major Utilisation	National and European legal instruments	Notes
29.1 – 29.5	FIXED	FIXED			ECC Dec (05)01 & ERC Rec T/R 13-02.
	FIXED-SATELLITE (E-s) 5.516B 5.517A 5.517B 5.523C 5.523E 5.535A 5.539 5.541A	FIXED-SATELLITE (E-s) 5.516B 5.517A 5.517B 5.523C 5.523E 5.535A 5.539 5.541A	FSS	MCA Decision: MCA/D/22-4662.	ECC Dec (13)01 (limited to 29.4525-29.5 GHz).
	INTER-SATELLITE 5.521A				
	MOBILE				
	Earth exploration-satellite (E-s) 5.541	Earth exploration-satellite (E-s) 5.541			
	5.540	5.540			
29.5 – 29.9	FIXED-SATELLITE (E-s) 5.484A 5.516B 5.517B 5.539 5.484B 5.527A	FIXED-SATELLITE (E-s) 5.484A 5.516B 5.517B 5.539 5.484B 5.527A	FSS	MCA Decision: MCA/D/22-4662.	ECC Dec (05)08. ECC Dec (06)03. ECC Dec (13)01. ECC Dec (15)04.
	INTER-SATELLITE 5.521A				
	Earth exploration-satellite (E-s) 5.541	Earth exploration-satellite (E-s) 5.541			
	Mobile-satellite (E-s)	Mobile-satellite (E-s)			
	5.540	5.540			
29.9 – 30	FIXED-SATELLITE (E-s) 5.484A 5.516B 5.539 5.484B 5.527A	FIXED-SATELLITE (E-s) 5.484A 5.516B 5.539 5.484B 5.527A		MCA Decision: MCA/D/22-4662.	ECC Dec (05)08. ECC Dec (06)03. ECC Dec (13)01. ECC Dec (15)04.
	MOBILE-SATELLITE (E-s)	MOBILE-SATELLITE (E-s)			
	INTER-SATELLITE 5.521A				
	Earth exploration-satellite (E-s) 5.541 5.543	Earth exploration-satellite (E-s) 5.541 5.543			
	5.525 5.526 5.527 5.538 5.540	5.525 5.526 5.527 5.538 5.540			

Frequency Band (GHz)	ITU Allocations and Footnotes (Relevant to Malta)	National Allocations and Footnotes	Major Utilisation	National and European legal instruments	Notes
30 – 31	FIXED-SATELLITE (E-s) 5.338A	FIXED-SATELLITE (E-s)			ECC Dec (10)02.
	MOBILE-SATELLITE (E-s)	MOBILE-SATELLITE (E-s)			
	Standard frequency and time signal- satellite (s-E)				
	5.529A	5.529A			
31 – 31.3	FIXED 5.338A 5.543B	FIXED 5.338A 5.543B			ECC Rec(02)02.
	MOBILE	MOBILE			
	Standard frequency and time signal- satellite (s-E)				
	Space research 5.544				
	5.149	5.149			
31.3 – 31.5	EARTH EXPLORATION-SATELLITE (passive)	EARTH EXPLORATION-SATELLITE (passive)			All emissions prohibited,
	RADIO ASTRONOMY	RADIO ASTRONOMY			
	SPACE RESEARCH (passive)	SPACE RESEARCH (passive)			
	5.340	5.340			
31.5 – 31.8	EARTH EXPLORATION-SATELLITE (passive)	EARTH EXPLORATION-SATELLITE (passive)			
	RADIO ASTRONOMY	RADIO ASTRONOMY			
	SPACE RESEARCH (passive)	SPACE RESEARCH (passive)	-		
	Fixed	Fixed			
	Mobile except aeronautical mobile	Mobile except aeronautical mobile			
	5.149	5.149			
31.8 – 32	FIXED 5.547A	FIXED 5.547A			ERC Rec (01)02.
	RADIONAVIGATION	RADIONAVIGATION			
	SPACE RESEARCH (deep space) (s-E)	SPACE RESEARCH (deep space) (s-E)			
	5.547 5.548	5.547 5.548			

Frequency Band (GHz)	ITU Allocations and Footnotes (Relevant to Malta)	National Allocations and Footnotes	Major Utilisation	National and European legal instruments	Notes
32 – 32.3	FIXED 5.547A	FIXED 5.547A			ERC Rec (01)02.
	RADIONAVIGATION	RADIONAVIGATION			
	SPACE RESEARCH (deep space) (s-E)	SPACE RESEARCH (deep space) (s-E)			
	5.547 5.548	5.547 5.548			
32.3 – 33	FIXED 5.547A	FIXED 5.547A			ERC Rec (01)02.
	INTER-SATELLITE	INTER-SATELLITE			
	RADIONAVIGATION	RADIONAVIGATION			
	5.547 5.548	5.547 5.548			
33 – 33.4	FIXED 5.547A	FIXED 5.547A			ERC Rec (01)02.
	RADIONAVIGATION	RADIONAVIGATION			
	5.547	5.547			
33.4 – 34.2	RADIOLOCATION	RADIOLOCATION			
34.2 – 34.7	RADIOLOCATION	RADIOLOCATION			
	SPACE RESEARCH (deep space) (E-s)	SPACE RESEARCH (deep space) (E-s)			
34.7 – 35.2	RADIOLOCATION	RADIOLOCATION			
	Space research	Space research			
35.2 – 35.5	METEOROLOGICAL AIDS	METEOROLOGICAL AIDS			
	RADIOLOCATION	RADIOLOCATION			
35.5 – 36	METEOROLOGICAL AIDS	METEOROLOGICAL AIDS			
	EARTH EXPLORATION-SATELLITE (active)	EARTH EXPLORATION-SATELLITE (active)			
	RADIOLOCATION	RADIOLOCATION			
	SPACE RESEARCH (active)	SPACE RESEARCH (active)			
	5.549A	5.549A			

Frequency Band (GHz)	ITU Allocations and Footnotes (Relevant to Malta)	National Allocations and Footnotes	Major Utilisation	National and European legal instruments	Notes
36 – 37	EARTH EXPLORATION-SATELLITE (passive)	EARTH EXPLORATION-SATELLITE (passive)			
	FIXED	FIXED			
	MOBILE	MOBILE			
	SPACE RESEARCH (passive) 5.149 5.550A	SPACE RESEARCH (passive)			
07 07 5	5.149 5.550A FIXED	5.149 5.550A FIXED			
37 – 37.5					ERC Rec T/R 12-01
	MOBILE except aeronautical mobile 5.550B	MOBILE except aeronautical mobile 5.550B			
	SPACE RESEARCH (s-E)	SPACE RESEARCH (s-E)			
	5.547	5.547			
37.5 – 38	FIXED	FIXED			ERC Rec T/R 12-01 & ERC Dec (00)02.
	FIXED-SATELLITE (s-E) 5.550C 5.550CA	FIXED-SATELLITE (s-E) 5.550C 5.550CA			ERC Dec (00)02.
	MOBILE except aeronautical mobile 5.550B				
	SPACE RESEARCH (s-E)	SPACE RESEARCH (s-E)			
	Earth exploration-satellite (s-E)				
	5.547	5.547			
38 – 39.5	FIXED 5.550D	FIXED 5.550D			ERC Rec T/R 12-01 & ERC Dec (00)02.
	FIXED-SATELLITE (s-E) 5.550C	FIXED-SATELLITE (s-E) 5.550C			ERC Dec (00)02.
	MOBILE 5.550B				
	Earth exploration-satellite (s-E)				
	5.547	5.547			

Frequency Band (GHz)	ITU Allocations and Footnotes (Relevant to Malta)	National Allocations and Footnotes	Major Utilisation	National and European legal instruments	Notes
Band (GHz) 39.5 – 40 40 – 40.5	FIXED	FIXED			
	FIXED-SATELLITE (s-E) 5.516B 5.550C	FIXED-SATELLITE (s-E) 5.516B 5.550C			ERC Dec (00)02.
	MOBILE 5.550B	MOBILE 5.550B			
	MOBILE-SATELLITE (s-E)	MOBILE-SATELLITE (s-E)			
	Earth exploration-satellite (s-E)	Earth exploration-satellite (s-E)			
	5.547 5.550E	5.547 5.550E			
40 – 40.5	EARTH EXPLORATION-SATELLITE (E-s)				
	FIXED	FIXED			
	FIXED-SATELLITE (s-E) 5.516B 5.550C	FIXED-SATELLITE (s-E) 5.516B 5.550C			ERC Dec (00)02.
	MOBILE 5.550B	MOBILE 5.550B			
	MOBILE-SATELLITE (s-E)	MOBILE-SATELLITE (s-E)			
	SPACE RESEARCH (E-s)	SPACE RESEARCH (E-s)			
	Earth exploration-satellite (s-E)	Earth exploration-satellite (s-E)			
	5.550E	5.550E			
40.5 – 41	FIXED	FIXED			ECC Rec (01)04. Fixed services permitted on a temporary basis only.
	FIXED-SATELLITE (s-E) 5.550C			European Legislation: Decision (EU) 2024/1983	
	LAND MOBILE 5.550B	LAND MOBILE 5.550B		European Legislation: Decision (EU) 2024/1983	Band earmarked for TRA- ECS.
	BROADCASTING	BROADCASTING			
	BROADCASTING-SATELLITE	BROADCASTING-SATELLITE			ECC Dec (02)04.
	Aeronautical mobile				
	Maritime mobile				
	5.547	5.547			

Frequency Band (GHz)	ITU Allocations and Footnotes (Relevant to Malta)	National Allocations and Footnotes	Major Utilisation	National and European legal instruments	Notes
41 – 42.5	FIXED	FIXED			ECC Rec (01)04.
					Fixed services permitted on a temporary basis only.
	FIXED-SATELLITE (s-E) 5.516B 5.550C				
	LAND MOBILE 5.550B	LAND MOBILE 5.550B		European Legislation: Decision (EU) 2024/1983	Band earmarked for TRA- ECS.
	BROADCASTING	BROADCASTING			
	BROADCASTING-SATELLITE	BROADCASTING-SATELLITE			ECC Dec (02)04.
	Aeronautical mobile				
	Maritime mobile				
	5.547 5.551H 5.551I	5.547			
42.5 - 43.5	FIXED	FIXED			ECC Rec (01)04.
					Fixed services permitted on a temporary basis only.
	FIXED-SATELLITE (E-s) 5.552	FIXED-SATELLITE (E-s) 5.552			
	MOBILE except aeronautical mobile 5.550B	MOBILE except aeronautical mobile 5.550B		European Legislation: Decision (EU) 2024/1983	Band earmarked for TRA- ECS.
	RADIO ASTRONOMY	RADIO ASTRONOMY			
	5.149 5.547	5.149 5.547			
43.5 – 45.5	MOBILE 5.553	MOBILE 5.553			
	MOBILE-SATELLITE	MOBILE-SATELLITE			
	RADIONAVIGATION				
	RADIONAVIGATION-SATELLITE				
	5.554	5.554			

Frequency Band (GHz)	ITU Allocations and Footnotes (Relevant to Malta)	National Allocations and Footnotes	Major Utilisation	National and European legal instruments	Notes
45.5 – 47	MOBILE 5.553	MOBILE 5.553			
	MOBILE-SATELLITE	MOBILE-SATELLITE			
	RADIONAVIGATION	RADIONAVIGATION			
	RADIONAVIGATION-SATELLITE	RADIONAVIGATION-SATELLITE			
	5.554	5.554			
47 – 47.2	AMATEUR	AMATEUR	Amateur applications		
	AMATEUR-SATELLITE AMATEUR-SATELLITE				
47.2 – 47.5	FIXED	FIXED			
	FIXED-SATELLITE (E-s) 5.550C 5.552	FIXED-SATELLITE (E-s) 5.550C 5.552			
	MOBILE	MOBILE			Designated for SAP / SAB applications (ERC
	5.552A	5.552A			Rec 25-10).
47.5 – 47.9	FIXED	FIXED			
	FIXED-SATELLITE (E-s) 5.550C 5.552 (s-E) 5.516B 5.554A	FIXED-SATELLITE (E-s) 5.550C 5.552 (s-E) 5.516B 5.554A			
	MOBILE	MOBILE			Designated for SAP / SAB applications (ERC Rec 25-10).
47.9 – 48.2	FIXED	FIXED			
	FIXED-SATELLITE (E-s) 5.550C 5.552	FIXED-SATELLITE (E-s) 5.550C 5.552			
	MOBILE 5.552A	MOBILE 5.552A			Designated for SAP / SAB applications (ERC Rec 25-10).
48.2 – 48.54	FIXED	FIXED			ERC Rec 12-11.
40.2 – 40.04	FIXED FIXED-SATELLITE (E-s) 5.550C 5.552 (s-E) 5.516B 5.554A 5.555B	FIXED FIXED-SATELLITE (E-s) 5.550C 5.552 (s-E) 5.516B 5.554A 5.555B			
	MOBILE	MOBILE			Designated for SAP / SAB applications (ERC Rec 25-10).

Frequency Band (GHz)	ITU Allocations and Footnotes (Relevant to Malta)	National Allocations and Footnotes	Major Utilisation	National and European legal instruments	Notes
48.54 - 49.44	FIXED	FIXED			ERC Rec 12-11.
	FIXED-SATELLITE (E-s) 5.550C 5.552	FIXED-SATELLITE (E-s) 5.550C 5.552			
	MOBILE 5.149 5.340 5.555	MOBILE 5.149 5.340 5.555			All emissions prohibited from airborne stations in the band 48.94-49.04. Designated for SAP / SAB applications (ERC Rec 25-10).
49.44 - 50.2	FIXED	FIXED			ERC Rec 12-11.
	FIXED-SATELLITE (E-s) 5.338A 5.550C 5.552 (s-E) 5.516B 5.554A 5.555B	FIXED-SATELLITE (E-s) 5.338A 5.550C 5.552 (s-E) 5.516B 5.554A 5.555B			
	MOBILE	MOBILE			Designated for SAP / SAB applications (ERC Rec 25-10).
50.2 - 50.4	EARTH EXPLORATION-SATELLITE (passive)	EARTH EXPLORATION-SATELLITE (passive)			All emissions prohibited.
	SPACE RESEARCH (passive)	SPACE RESEARCH (passive)			
	5.340	5.340			
50.4 – 51.4	FIXED	FIXED			
	FIXED-SATELLITE (E-s) 5.338A 5.550C	FIXED-SATELLITE (E-s) 5.338A 5.550C			
	MOBILE				
	Mobile-satellite (E-s)	Mobile-satellite (E-s)			
51.4 – 52.4	FIXED 5.338A	FIXED 5.338A			ERC Rec 12-11.
	FIXED-SATELLITE (E-s) 5.555C	FIXED-SATELLITE (E-s) 5.555C			
	MOBILE	MOBILE			
	5.338A 5.547 5.556	5.338A 5.547 5.556			
52.4 - 52.6	FIXED 5.338A	FIXED 5.338A			ERC Rec 12-11.
	MOBILE	MOBILE			
	5.547 5.556	5.547 5.556			

Frequency Band (GHz)	ITU Allocations and Footnotes (Relevant to Malta)	National Allocations and Footnotes	Major Utilisation	National and European legal instruments	Notes
52.6 - 54.25	EARTH EXPLORATION-SATELLITE (passive)	EARTH EXPLORATION-SATELLITE (passive)			All emissions prohibited.
	SPACE RESEARCH (passive)	SPACE RESEARCH (passive)			
	5.340 5.556	5.340 5.556			
54.25 - 55.78	EARTH EXPLORATION-SATELLITE (passive)	EARTH EXPLORATION-SATELLITE (passive)			
	INTER-SATELLITE 5.556A				
	SPACE RESEARCH (passive)	SPACE RESEARCH (passive)			
55.78 - 56.9	EARTH EXPLORATION-SATELLITE (passive)	EARTH EXPLORATION-SATELLITE (passive)			
	FIXED 5.557A	FIXED 5.557A			ERC Rec 12-12.
	INTER-SATELLITE 5.556A	INTER-SATELLITE 5.556A			
	MOBILE 5.558				
	SPACE RESEARCH (passive)	SPACE RESEARCH (passive)			
	5.547	5.547			
56.9 – 57	EARTH EXPLORATION-SATELLITE (passive)	EARTH EXPLORATION-SATELLITE (passive)			
	FIXED	FIXED			ERC Rec 12-12.
	INTER-SATELLITE 5.558A				
	MOBILE 5.558	MOBILE 5.558			
	SPACE RESEARCH (passive)	SPACE RESEARCH (passive)			
	5.547	5.547			

Frequency Band (GHz)	ITU Allocations and Footnotes (Relevant to Malta)	National Allocations and Footnotes	Major Utilisation	National and European legal instruments	Notes
57 – 58.2	EARTH EXPLORATION-SATELLITE (passive)	EARTH EXPLORATION-SATELLITE (passive)			
	FIXED	FIXED			ECC Rec (09)01.
	INTER-SATELLITE 5.556A	INTER-SATELLITE 5.556A			
	MOBILE 5.558	MOBILE 5.558			
	SPACE RESEARCH (passive)	SPACE RESEARCH (passive)			
	5.547	5.547	SRDs	European Legislation: Decision 2006/771/EC as amended. MCA Decision: MCA/D/22-4662.	
58.2 – 59	EARTH EXPLORATION-SATELLITE	EARTH EXPLORATION-SATELLITE		MCA/D/22-4082.	
56.2 – 59	(passive)	(passive)			
	FIXED	FIXED			ECC Rec (09)01.
	MOBILE				
	SPACE RESEARCH (passive)	SPACE RESEARCH (passive)			
			SRDs	European Legislation: Decision 2006/771/EC as amended. MCA Decision: MCA/D/22-4662.	
	5.547 5.556	5.547 5.556			

Frequency Band (GHz)	ITU Allocations and Footnotes (Relevant to Malta)	National Allocations and Footnotes	Major Utilisation	National and European legal instruments	Notes
59 – 59.3	EARTH EXPLORATION-SATELLITE (passive)	EARTH EXPLORATION-SATELLITE (passive)			
	FIXED	FIXED			ECC Rec (09)01.
	INTER-SATELLITE 5.556A	INTER-SATELLITE 5.556A			
	MOBILE 5.558	MOBILE 5.558			
	RADIOLOCATION 5.559	RADIOLOCATION 5.559			
	SPACE RESEARCH (passive)	SPACE RESEARCH (passive)			
			SRDs	Decision 2006/771/EC as amended. MCA Decision:	
59.3 – 62	FIXED	FIXED		MCA/D/22-4662.	ECC Rec (09)01.
	INTER-SATELLITE	INTER-SATELLITE			
	MOBILE 5.558	MOBILE 5.558			
	RADIOLOCATION 5.559	RADIOLOCATION 5.559			
	5.138	5.138	SRDs	Decision 2006/771/EC as amended. MCA Decision:	ISM applications (61-61.5 GHz).
62 – 63	FIXED	FIXED		NICA/D/22-4002.	ECC Rec (09)01.
02 - 03	INTER-SATELLITE	INTER-SATELLITE		European Legislation: Decision 2006/771/EC as amended. MCA Decision: MCA/D/22-4662. European Legislation: Decision 2006/771/EC as amended. MCA Decision:	
	MOBILE 5.558	MOBILE 5.558			
	RADIOLOCATION 5.559	RADIOLOCATION 5.559			
			SRDs	Decision 2006/771/EC as amended. MCA Decision:	

Frequency Band (GHz)	ITU Allocations and Footnotes (Relevant to Malta)	National Allocations and Footnotes	Major Utilisation	National and European legal instruments	Notes
63 – 64	FIXED	FIXED			ECC Rec (09)01.
	INTER-SATELLITE	INTER-SATELLITE		n National and European legal instruments National Legislation: S.L.399.40. European Legislation: Decision 2006/771/EC as amended. MCA Decision: MCA/D/22-4662. National Legislation: S.L.399.40. European Legislation: Decision 2006/771/EC as amended. MCA Decision: MCA/D/22-4662.	
	MOBILE 5.558	MOBILE 5.558			
	RADIOLOCATION 5.559	RADIOLOCATION 5.559			
			SRDs	S.L.399.40. European Legislation: Decision 2006/771/EC as amended. MCA Decision:	ECC Dec (09)01.
04 05	FINED			MCA/D/22-4662.	F00 D (05)00
64 – 65		FIXED			ECC Rec (05)02.
	INTER-SATELLITE MOBILE except aeronautical mobile	INTER-SATELLITE MOBILE except aeronautical mobile			
			SRDs	S.L.399.40. European Legislation: Decision 2006/771/EC as amended. MCA Decision:	
	5.547 5.556	5.547 5.556			

Frequency Band (GHz)	ITU Allocations and Footnotes (Relevant to Malta)	National Allocations and Footnotes	Major Utilisation	National and European legal instruments	Notes
65 – 66	EARTH EXPLORATION-SATELLITE	EARTH EXPLORATION-SATELLITE			
	FIXED	FIXED			ECC Rec (05)02.
	INTER-SATELLITE	INTER-SATELLITE			
	MOBILE except aeronautical mobile	MOBILE except aeronautical mobile			
	SPACE RESEARCH	SPACE RESEARCH			
66 – 71	5.547 INTER-SATELLITE MOBILE 5.553 5.558 5.559AA	5.547 INTER-SATELLITE MOBILE 5.553 5.558 5.559AA	SRDs	National Legislation: S.L.399.40. European Legislation: Decision 2006/771/EC as amended. MCA Decision: MCA/D/22-4662.	This band is earmarked
					for terrestrial systems capable of providing wireless broadband electronic communications service
	MOBILE-SATELLITE	MOBILE-SATELLITE			
	RADIONAVIGATION	RADIONAVIGATION			
	RADIONAVIGATION-SATELLITE	RADIONAVIGATION-SATELLITE			
				European Legislation: Decision 2006/771/EC as amended. MCA Decision: MCA/D/22-4662.	
	5.554	5.554			

Frequency Band (GHz)	ITU Allocations and Footnotes (Relevant to Malta)	National Allocations and Footnotes	Major Utilisation	National and European legal instruments	Notes
71 – 74	FIXED	FIXED			ECC Rec (05)07.
	FIXED-SATELLITE (s-E)	FIXED-SATELLITE (s-E)			
	MOBILE	MOBILE			
	MOBILE-SATELLITE (s-E)	MOBILE-SATELLITE (s-E)			
74 – 76	FIXED	FIXED			ECC Rec (05)07.
	FIXED-SATELLITE (s-E)	FIXED-SATELLITE (s-E)			
	MOBILE	MOBILE			
	BROADCASTING	BROADCASTING			
	BROADCASTING-SATELLITE	BROADCASTING-SATELLITE			
	Space research (s-E)	Space research (s-E)			
			SRDs	European Legislation: Decision 2006/771/EC as amended. MCA Decision: MCA/D/22-4662.	ECC Dec (11)02 (limited to the band 75-76 GHz).
	5.561	5.561			

Frequency Band (GHz)	ITU Allocations and Footnotes (Relevant to Malta)	National Allocations and Footnotes	Major Utilisation	National and European legal instruments	Notes
76 – 77.5	RADIO ASTRONOMY	RADIO ASTRONOMY			
	RADIOLOCATION	RADIOLOCATION			
	Amateur	Amateur	Amateur applications		
	Amateur-satellite	Amateur-satellite			
	Space research (s-E)	Space research (s-E)			
			SRDs	National Legislation: S.L.399.40. European Legislation: Decision 2006/771/EC as amended. MCA Decision: MCA/D/22-4662.	ECC Dec (11)02.
			SRR	National Legislation: S.L.399.40. European Legislation: Decision 2004/545/EC.	In the band 77-77.5 GHz
	5.149	5.149			

Frequency Band (GHz)	ITU Allocations and Footnotes (Relevant to Malta)	National Allocations and Footnotes	Major Utilisation	National and European legal instruments	Notes
77.5 – 78	AMATEUR	AMATEUR	Amateur applications		
	AMATEUR-SATELLITE AMATEUR-SATELLITE RADIOLOCATION 5.559B RADIOLOCATION 5.559B Radio astronomy Radio astronomy Space research (s-E) Space research (s-E) SRDs European Legislation MCA Decision: MCADecision: MCA/D/22-4662. SRR SIL19 5.149				
	RADIOLOCATION 5.559B	RADIOLOCATION 5.559B			
	Radio astronomy	Radio astronomy			
	Space research (s-E)) Space research (s-E)			
			SRDs	MCA Decision:	ECC Dec (11)02.
	5.440	5.440	SRR	European Legislation:	
70 70				Decision 2004/545/EC.	
78 – 79					
	Amateur	Amateur	Amateur applications		
	Amateur-satellite	Amateur-satellite			
	Radio astronomy	Radio astronomy			
	Space research (s-E)	Space research (s-E)			
		SRDs	European Legislation: Decision 2006/771/EC as amended. MCA Decision: MCA/D/22-4662.	ECC Dec (11)02.	
			SRR	National Legislation: S.L.399.40. European Legislation: Decision 2004/545/EC.	
	5.149 5.560	5.149 5.560			

Frequency Band (GHz)	ITU Allocations and Footnotes (Relevant to Malta)	National Allocations and Footnotes	Major Utilisation	National and European legal instruments	Notes
79 – 81	RADIO ASTRONOMY	RADIO ASTRONOMY			
	RADIOLOCATION	RADIOLOCATION			
	Amateur	Amateur	Amateur applications		
	Amateur-satellite	Amateur-satellite			
	Space research (s-E)				
			SRDs	European Legislation: Decision 2006/771/EC as amended. MCA Decision: MCA/D/22-4662.	ECC Dec (11)02.
	5.149	5.149	SRR	National Legislation: S.L.399.40. European Legislation: Decision 2004/545/EC.	
81 – 84	FIXED 5.338A	FIXED 5.338A			ECC Rec (05)07.
01 04	FIXED-SATELLITE (E-s)	FIXED-SATELLITE (E-s)			
	MOBILE	MOBILE			
	MOBILE-SATELLITE (E-s)	MOBILE-SATELLITE (E-s)			
	RADIO ASTRONOMY	RADIO ASTRONOMY			
	Space research (s-E)	Space research (s-E)			
		Amateur			Amateur applications are
		Amateur-satellite			limited within the band 81 – 81.5 GHz.
			SRDs	European Legislation: Decision 2006/771/EC as amended. MCA Decision: MCA/D/22-4662.	ECC Dec (11)02.
	5.149 5.561A	5.149 5.561A			

Frequency Band (GHz)	ITU Allocations and Footnotes (Relevant to Malta)	National Allocations and Footnotes	Major Utilisation	National and European legal instruments	Notes
84 – 86	FIXED 5.338A	FIXED 5.338A			ECC Rec (05)07.
	FIXED-SATELLITE (E-s) 5.561B	FIXED-SATELLITE (E-s) 5.516B			
	MOBILE	MOBILE			
	RADIO ASTRONOMY	RADIO ASTRONOMY			
	5.149	5.149	SRDs	European Legislation: Decision 2006/771/EC as amended. MCA Decision: MCA/D/22-4662.	Limited to 85 GHz.
86 – 92	EARTH EXPLORATION-SATELLITE (passive)	EARTH EXPLORATION-SATELLITE (passive)			All emissions prohibited.
	RADIO ASTRONOMY	RADIO ASTRONOMY			
	SPACE RESEARCH (passive)	SPACE RESEARCH (passive)			
	5.340	5.340			
92 - 94	FIXED 5.338A	FIXED 5.338A			ECC Rec(14)01.
	MOBILE	MOBILE			
	RADIO ASTRONOMY	RADIO ASTRONOMY			
	RADIOLOCATION	RADIOLOCATION			
	5.149	5.149			
94 – 94.1	EARTH EXPLORATION-SATELLITE (active)	EARTH EXPLORATION-SATELLITE (active)			
	RADIOLOCATION	RADIOLOCATION			
	SPACE RESEARCH (active)	SPACE RESEARCH (active)			
	Radio astronomy	Radio astronomy			
	5.562 5.562A	5.562 5.562A			

Frequency Band (GHz)	ITU Allocations and Footnotes (Relevant to Malta)	National Allocations and Footnotes	Major Utilisation	National and European legal instruments	Notes
94.1 – 95	FIXED	FIXED			ECC Rec(14)01.
	MOBILE	MOBILE			
	RADIO ASTRONOMY	RADIO ASTRONOMY			
	RADIOLOCATION	RADIOLOCATION			
	5.149	5.149			
95 – 100	FIXED	FIXED			
	MOBILE	MOBILE			
	RADIO ASTRONOMY	RADIO ASTRONOMY			
	RADIOLOCATION	RADIOLOCATION			
	RADIONAVIGATION	RADIONAVIGATION			
	RADIONAVIGATION-SATELLITE	RADIONAVIGATION-SATELLITE			
	5.149 5.554				
100 – 102	EARTH EXPLORATION-SATELLITE (passive)	EARTH EXPLORATION-SATELLITE (passive)			All emissions prohibited.
	RADIO ASTRONOMY	RADIO ASTRONOMY			
	SPACE RESEARCH (passive) 5.340 5.341	DFIXEDImage: state s			
102 – 105	FIXED				
102 - 103	MOBILE				
	RADIO ASTRONOMY				
	5.149 5.341	5.149 5.341			
105 – 109.5	FIXED	FIXED			
	MOBILE	MOBILE			
	RADIO ASTRONOMY	RADIO ASTRONOMY			
	SPACE RESEARCH (passive) 5.562B	SPACE RESEARCH (passive) 5.562B			
	5.149 5.341	5.149 5.341			

Frequency Band (GHz)	ITU Allocations and Footnotes (Relevant to Malta)	National Allocations and Footnotes	Major Utilisation	National and European legal instruments	Notes
109.5 – 111.8	EARTH EXPLORATION-SATELLITE (passive)	EARTH EXPLORATION-SATELLITE (passive)			All emissions prohibited.
	RADIO ASTRONOMY	RADIO ASTRONOMY			
	SPACE RESEARCH (passive)	SPACE RESEARCH (passive)			
	5.340 5.341	5.340 5.341			
111.8 – 114.25	FIXED	FIXED			
	MOBILE	MOBILE			
	RADIO ASTRONOMY	RADIO ASTRONOMY			
	SPACE RESEARCH (passive) 5.562B	SPACE RESEARCH (passive) 5.562B			
	5.149 5.341	5.149 5.341			
114.25 – 116	EARTH EXPLORATION-SATELLITE (passive)	EARTH EXPLORATION-SATELLITE (passive)			All emissions prohibited.
	RADIO ASTRONOMY	RADIO ASTRONOMY			
	SPACE RESEARCH (passive)	SPACE RESEARCH (passive)			
	5.340 5.341	5.340 5.341			
116 – 119.98	EARTH EXPLORATION-SATELLITE (passive)	EARTH EXPLORATION-SATELLITE (passive)			
	INTER-SATELLITE 5.562C	INTER-SATELLITE 5.562C			
	SPACE RESEARCH (passive)				
	5.341	5.341			
119.98 – 120.02	EARTH EXPLORATION-SATELLITE (passive)	EARTH EXPLORATION-SATELLITE (passive)			
	INTER-SATELLITE 5.562C	INTER-SATELLITE 5.562C			
	SPACE RESEARCH (passive)				
	5.341	5.341			

Frequency Band (GHz)	ITU Allocations and Footnotes (Relevant to Malta)	National Allocations and Footnotes	Major Utilisation	National and European legal instruments	Notes
120.02 – 122.25	EARTH EXPLORATION-SATELLITE (passive)	EARTH EXPLORATION-SATELLITE (passive)			
	INTER-SATELLITE 5.562C	INTER-SATELLITE 5.562C		legal instruments European Legislation: Decision 2006/771/EC as amended. MCA Decision: MCA/D/22-4662. European Legislation: Decision 2006/771/EC as amended. MCA/D/22-4662. MCA Decision: MCA Decision: MCA Decision: MCA/D/22-4662.	
	SPACE RESEARCH (passive)	SPACE RESEARCH (passive)			
	5.138 5.341	5.138 5.341	SRDs	Decision 2006/771/EC as amended. MCA Decision:	ISM applications (122- 123 GHz).
122.25 – 123	FIXED	FIXED			
	INTER-SATELLITE	INTER-SATELLITE			
	MOBILE 5.558	MOBILE 5.558			
	Amateur	Amateur			
	5.138	5.138	SRDs	European Legislation: Decision 2006/771/EC as amended. MCA Decision:	ISM applications (122- 123 GHz).
123 – 130	FIXED-SATELLITE (s-E)	FIXED-SATELLITE (s-E)			
	MOBILE-SATELLITE (s-E)	MOBILE-SATELLITE (s-E)			
	RADIONAVIGATION	RADIONAVIGATION			
	RADIONAVIGATION-SATELLITE	RADIONAVIGATION-SATELLITE		Decision 2006/771/EC as amended. MCA Decision: MCA/D/22-4662. European Legislation: Decision 2006/771/EC as amended. MCA Decision:	
	Radio astronomy	Radio astronomy			
	5.149 5.554	5.149 5.554			

Frequency Band (GHz)	ITU Allocations and Footnotes (Relevant to Malta)	National Allocations and Footnotes	Major Utilisation	National and European legal instruments	Notes
130 – 134	EARTH EXPLORATION-SATELLITE (active) 5.562E	EARTH EXPLORATION-SATELLITE (active) 5.562E			
	FIXED	FIXED			
	INTER-SATELLITE	INTER-SATELLITE			
	MOBILE 5.558	MOBILE 5.558			
	RADIO ASTRONOMY	RADIO ASTRONOMY			
	5.149 5.562A	5.149 5.562A			
134 – 136	AMATEUR	AMATEUR	Amateur applications		
	AMATEUR-SATELLITE	AMATEUR-SATELLITE			
	Radio astronomy	Radio astronomy			
136 – 141	RADIO ASTRONOMY	RADIO ASTRONOMY			
	RADIOLOCATION	RADIOLOCATION			
	Amateur	Amateur	Amateur applications		
	Amateur-satellite	Amateur-satellite			
	5.149	5.149			
141 – 148.5	FIXED	FIXED			
	MOBILE	MOBILE			
	RADIO ASTRONOMY	RADIO ASTRONOMY			
	RADIOLOCATION	RADIOLOCATION			
	5.149	5.149			
148.5 – 151.5	EARTH EXPLORATION-SATELLITE (passive)	EARTH EXPLORATION-SATELLITE (passive)			All emissions prohibited.
	RADIO ASTRONOMY	RADIO ASTRONOMY			
	SPACE RESEARCH (passive)	SPACE RESEARCH (passive)			
	5.040	5.040			
	5.340	5.340			

Frequency Band (GHz)	ITU Allocations and Footnotes (Relevant to Malta)	National Allocations and Footnotes	Major Utilisation	National and European legal instruments	Notes
Band (GHz) 151.5 - 155.5 155.5 - 158.5 158.5 - 164 164 - 167	FIXED	FIXED			
	MOBILE	MOBILE			
	RADIO ASTRONOMY	RADIO ASTRONOMY			
	RADIOLOCATION	RADIOLOCATION			
	5.149	5.149			
155.5 – 158.5	FIXED	FIXED			
	MOBILE	MOBILE			
	RADIO ASTRONOMY	RADIO ASTRONOMY			
	5.149	5.149			
158.5 – 164	FIXED	FIXED			
	FIXED-SATELLITE (s-E)	FIXED-SATELLITE (s-E)			
	MOBILE	MOBILE			
	MOBILE-SATELLITE (s-E)	MOBILE-SATELLITE (s-E)			
164 – 167	EARTH EXPLORATION-SATELLITE (passive)	EARTH EXPLORATION-SATELLITE (passive)			All emissions prohibited.
	RADIO ASTRONOMY	RADIO ASTRONOMY			
	SPACE RESEARCH (passive)	SPACE RESEARCH (passive)			
	5.340	5.340			
167 – 174.5	FIXED	FIXED			
	FIXED-SATELLITE (s-E)	FIXED-SATELLITE (s-E)			
	INTER-SATELLITE	INTER-SATELLITE			
	MOBILE 5.558	MOBILE 5.558			
	5.149	5.149			

Frequency Band (GHz)	ITU Allocations and Footnotes (Relevant to Malta)	National Allocations and Footnotes	Major Utilisation	National and European legal instruments	Notes
174.5 – 174.8	FIXED	FIXED			
	INTER-SATELLITE	INTER-SATELLITE			
	MOBILE 5.558	MOBILE 5.558			
174.8 – 182	EARTH EXPLORATION-SATELLITE (passive)	EARTH EXPLORATION-SATELLITE (passive)			
	INTER-SATELLITE 5.562H	INTER-SATELLITE 5.562H			
	SPACE RESEARCH (passive)	SPACE RESEARCH (passive)			
182 – 185	EARTH EXPLORATION-SATELLITE (passive)	EARTH EXPLORATION-SATELLITE (passive)			All emissions prohibited.
	RADIO ASTRONOMY	RADIO ASTRONOMY			
	SPACE RESARCH (passive)	SPACE RESARCH (passive)			
	5.340	5.340			
185 – 190	EARTH EXPLORATION-SATELLITE (passive)	EARTH EXPLORATION-SATELLITE (passive)			
	INTER-SATELLITE 5.562H	INTER-SATELLITE 5.562H			
	SPACE RESEARCH (passive)	SPACE RESEARCH (passive)			
190 – 191.8	EARTH EXPLORATION-SATELLITE (passive)	EARTH EXPLORATION-SATELLITE (passive)			All emissions prohibited.
	SPACE RESEARCH (passive)	SPACE RESEARCH (passive)			
	5.340	5.340			
191.8 – 200	FIXED	FIXED			
	INTER-SATELLITE	INTER-SATELLITE			
	MOBILE 5.558	MOBILE 5.558			
	MOBILE-SATELLITE	MOBILE-SATELLITE			
	RADIONAVIGATION	RADIONAVIGATION			
	RADIONAVIGATION-SATELLITE	RADIONAVIGATION-SATELLITE			
	5.149 5.341 5.554	5.149 5.341 5.554			

Frequency Band (GHz)	ITU Allocations and Footnotes (Relevant to Malta)	National Allocations and Footnotes	Major Utilisation	National and European legal instruments	Notes
200 – 209	EARTH EXPLORATION-SATELLITE (passive)	EARTH EXPLORATION-SATELLITE (passive)			All emissions prohibited.
	RADIO ASTRONOMY	RADIO ASTRONOMY			
	SPACE RESEARCH (passive)	SPACE RESEARCH (passive)			
	5.340 5.341 5.563A	5.340 5.341 5.563A			
209 – 217	FIXED	FIXED			
	FIXED-SATELLITE (E-s)	FIXED-SATELLITE (E-s)			
	MOBILE	MOBILE			
	RADIO ASTRONOMY	RADIO ASTRONOMY			
	5.149 5.341	5.149 5.341			
217 – 226	FIXED	FIXED			
	FIXED-SATELLITE (E-s)	FIXED-SATELLITE (E-s)			
	MOBILE	MOBILE			
	RADIO ASTRONOMY	RADIO ASTRONOMY			
	SPACE RESEARCH (passive) 5.562B	SPACE RESEARCH (passive) 5.562B			
	5.149 5.341	5.149 5.341			
226 – 231.5	EARTH EXPLORATION-SATELLITE (passive)	EARTH EXPLORATION-SATELLITE (passive)			All emissions prohibited.
	RADIO ASTRONOMY	RADIO ASTRONOMY			
	SPACE RESEARCH (passive)	SPACE RESEARCH (passive)			
	5.340	5.340			
231.5 – 232	FIXED	FIXED			
	MOBILE	MOBILE			
	Radiolocation	Radiolocation			

Frequency Band (GHz)	ITU Allocations and Footnotes (Relevant to Malta)	National Allocations and Footnotes	Major Utilisation	National and European legal instruments	Notes
Band (GHz) 232 – 235 235 – 238	FIXED	FIXED			
	FIXED-SATELLITE (s-E)	FIXED-SATELLITE (s-E)			
	MOBILE	MOBILE			
	Radiolocation	Radiolocation			
235 – 238	EARTH EXPLORATION-SATELLITE (passive) 5.563AA	EARTH EXPLORATION-SATELLITE (passive) 5.563AA			
	FIXED-SATELLITE (s-E)	FIXED-SATELLITE (s-E)			
	SPACE RESEARCH (passive)	SPACE RESEARCH (passive)			
	5.563A 5.563B	5.563A 5.563B			
238 – 239.2	FIXED	FIXED			
238 – 239.2 239.2 – 240	FIXED-SATELLITE (s-E)	FIXED-SATELLITE (s-E)			
	MOBILE	MOBILE			
	RADIOLOCATION	RADIOLOCATION			
	RADIONAVIGATION	RADIONAVIGATION			
	RADIONAVIGATION-SATELLITE	RADIONAVIGATION-SATELLITE			
239.2 – 240	EARTH EXPLORATION-SATELLITE (passive)	EARTH EXPLORATION-SATELLITE (passive)			
	FIXED-SATELLITE (s-E)	FIXED-SATELLITE (s-E)			
	RADIOLOCATION	RADIOLOCATION			
	RADIONAVIGATION	RADIONAVIGATION			
	RADIONAVIGATION-SATELLITE	RADIONAVIGATION-SATELLITE			
240 – 241	EARTH EXPLORATION-SATELLITE (passive)	EARTH EXPLORATION-SATELLITE (passive)			
	RADIOLOCATION	RADIOLOCATION			

Frequency Band (GHz)	ITU Allocations and Footnotes (Relevant to Malta)	National Allocations and Footnotes	Major Utilisation	National and European legal instruments	Notes
241 – 242.2	EARTH EXPLORATION-SATELLITE (passive)	EARTH EXPLORATION-SATELLITE (passive)			
	RADIO ASTRONOMY	RADIO ASTRONOMY			
	RADIOLOCATION	RADIOLOCATION			
	Amateur	Amateur	Amateur applications		
	Amateur-satellite	Amateur-satellite			
	5.149	5.138 5.149	SRDs	legal instruments European Legislation: Decision 2006/771/EC as amended. MCA Decision: MCA/D/22-4662. European Legislation: Decision 2006/771/EC as amended. MCA/D/22-4662. MCA/D/22-4662. MCA Decision: MCA/D/22-4662.	ISM applications (244- 246 GHz).
242.2 – 244.2	EARTH EXPLORATION-SATELLITE (passive)	EARTH EXPLORATION-SATELLITE (passive)			
	RADIO ASTRONOMY	RADIO ASTRONOMY			
	RADIOLOCATION	RADIOLOCATION			
	Amateur	Amateur	Amateur applications		
	Amateur-satellite	Amateur-satellite			
			SRDs	Decision 2006/771/EC as amended. MCA Decision:	ISM applications (244- 246 GHz).
	5.138 5.149	5.138 5.149			

Frequency Band (GHz)	ITU Allocations and Footnotes (Relevant to Malta)	National Allocations and Footnotes	Major Utilisation	National and European legal instruments	Notes
244.2 – 247.2	EARTH EXPLORATION-SATELLITE (passive)	EARTH EXPLORATION-SATELLITE (passive)			
	RADIO ASTRONOMY	RADIO ASTRONOMY			
	RADIOLOCATION	RADIOLOCATION			
	Amateur	Amateur	Amateur applications		
	Amateur-satellite	Amateur-satellite			
	5.138 5.149	5.138 5.149	SRDs	European Legislation: Decision 2006/771/EC as amended. MCA Decision:	ISM applications (244- 246 GHz).
0.17.0 0.10				MCA/D/22-4662.	
247.2 – 248	EARTH EXPLORATION-SATELLITE (passive)	EARTH EXPLORATION-SATELLITE (passive)			
	RADIOLOCATION	RADIOLOCATION			
	Amateur	Amateur	Amateur applications		
	Amateur-satellite	Amateur-satellite			
	5.149	5.138 5.149	SRDs	European Legislation: Decision 2006/771/EC as amended. MCA Decision: MCA/D/22-4662.	ISM applications (244- 246 GHz).
248 – 250	AMATEUR	AMATEUR	Amateur applications		
	AMATEUR-SATELLITE	AMATEUR-SATELLITE			
	Radio astronomy	Radio astronomy			
	5.149	5.149			

Frequency Band (GHz)	ITU Allocations and Footnotes (Relevant to Malta)	National Allocations and Footnotes	Major Utilisation	National and European legal instruments	Notes
250 – 252	EARTH EXPLORATION-SATELLITE (passive)	EARTH EXPLORATION-SATELLITE (passive)			All emissions prohibited.
	RADIO ASTRONOMY	RADIO ASTRONOMY			
	SPACE RESEARCH (passive)	SPACE RESEARCH (passive)			
	5.340 5.563A	5.340 5.563A			
252 – 265	FIXED	FIXED			
	MOBILE	MOBILE			
	MOBILE-SATELLITE (E-s)	MOBILE-SATELLITE (E-s)			
	RADIO ASTRONOMY	RADIO ASTRONOMY			
	RADIONAVIGATION	RADIONAVIGATION			
	RADIONAVIGATION-SATELLITE	RADIONAVIGATION-SATELLITE			
	5.149 5.554	5.149 5.554			
265 – 275	FIXED	FIXED			
	FIXED-SATELLITE (E-s)	FIXED-SATELLITE (E-s)			
	MOBILE	MOBILE			
	RADIO ASTRONOMY	RADIO ASTRONOMY			
	5.149 5.563A	5.149 5.563A			
275 – 3000	(Not allocated) 5.564A 5.565	(Not allocated) 5.564A 5.565			

Annex 01:

Acronyms, terms and definitions

Acronyms

Acronym	Description
AGA	Air-Ground-Air
AIS	Universal Shipborne Automatic Identification System
AMRD	Autonomous Maritime Radio Device
Appendix 17	Appendix 17 of the Radio Regulations: Frequencies and channelling arrangements in the high-frequency bands for the maritime mobile service
Appendix 18	Appendix 18 of the Radio Regulations: Table of transmitting frequencies in the VHF maritime mobile band
Appendix 25	Appendix 25 of the Radio Regulations: Provisions and associated frequency allotment plan for coast radiotelephone stations operating in the exclusive maritime mobile bands between 4 000 kHz and 27 500 kHz
Appendix 26	Appendix 26 of the Radio Regulations: Provisions and associated frequency allotment plan for the Aeronautical Mobile (OR) service in the bands allocated exclusively to that service between 3 025 kHz and 18 030 kHz
Appendix 27	Appendix 27 of the Radio Regulations: Frequency allotment plan for the Aeronautical Mobile (R) service and related information
Appendix 30	Appendix 30B of the Radio Regulations: Provisions for all services and associated plans and list for the broadcasting-satellite service in the frequency bands 11.7-12.2 GHz (in Region 3), 11.7-12.5 GHz (in Region 1) and 12.2-12.7 GHz (in Region 2)
Appendix 30A	Appendix 30A of the Radio Regulations: Provisions and associated plans and list for feeder links for the broadcasting-satellite service (11.7-12.5 GHz in Region 1, 12.2-12.7 GHz in Region 2 and 11.7-12.2 GHz in Region 3) in the frequency bands 14.5-14.8 GHz and 17.3-18.1 GHz in Regions 1 and 3, and 17.3-17.8 GHz in Region 2

Acronym	Description
Appendix 30B	Appendix 30B of the Radio Regulations: Provisions and associated plan for the fixed-satellite service in the frequency bands 4 500- 4 800 MHz, 6 725-7 025 MHz, 10.70-10.95 GHz, 11.20-11.45 GHz and 12.75-13.25 GHz
Article 12	Article 12 of the Radio Regulations: Seasonal planning of the high frequency bands allocated to the broadcasting service between 5 900 kHz and 26 100 kHz
BBDR	Broad Band Disaster Relief
BFWA	Broadband Fixed Wireless Access
BWA	Broadband Wireless Access
СВ	Citizens' Band
CEPT	European Conference of Postal and Telecommunications Administrations
DECT	Digital Enhanced Cordless Telecommunications
DME	Distance Measuring Equipment
DMO	Direct Mode Operation
DSC	Digital Selective Calling
DTT	Digital Terrestrial Television
e.i.r.p.	Equivalent isotropically radiated power - the product of the power supplied to the antenna and the antenna gain in a given direction relative to an isotropic antenna (absolute or isotropic gain)

Acronym	Description
e.r.p.	Equivalent radiated power - (in a given direction) the product of the power supplied to the antenna and its gain relative to a half-wave dipole in a given direction
ECC	Electronic Communications Committee: A committee of CEPT responsible for radio and telecommunication matters
ECC Dec	ECC Decision
ECC Rec	ECC Recommendation
ENG	Electronic News Gathering
epfd	Equivalent power flux-density
EPIRB	Emergency Position-Indicating Radio Beacon
ERC	European Radiocommunications Committee: A committee of CEPT responsible for io matters - ERC merged into the ECC and is no longer in existence
ERC Dec	ERC Decision
ERC Rec	ERC Recommendation
E-s	Earth-to-space direction of transmission
FDD	Frequency Division Duplex
FM	Frequency Modulation
FWA	Fixed Wireless Access

Acronym	Description
GHz	Gigahertz (1 000 000 Hz)
GMDSS	Global Maritime Distress and Safety System
Hz	Hertz, the unit of frequency measurement
ILS	Instrument Landing System
IMT	International Mobile Telecommunications
ISM	Industrial, Scientific and Medical applications
ITU	International Telecommunication Union
ITU Geneva 1975 plan	Plan for the assignment of frequencies to broadcasting stations in the medium frequency bands in Regions 1 and 3 and in the low frequency bands in Region 1
ITU Geneva 1984 Agreement	Frequency assignment plan for FM sound broadcasting stations in Region 1 and part of Region 3 in the band 87.5-108 MHz
ITU Geneva 1985 plan	Regional agreements concerning:
	- the planning of the maritime radionavigation service (Radiobeacons) in the European maritime area, and
	- the medium frequency maritime mobile and aeronautical radionavigation services (Region 1)
ITU Geneva 2006 Agreement	Regional agreement concerning the planning of terrestrial broadcasting services
ITU RR	The Radio Regulations of the International Telecommunication Union

Acronym	Description
ITU-R	The Radiocommunication Sector of the ITU
JTIDS	Joint Technical Information Distribution System
kHz	Kilohertz (1 000 Hz)
MCA services	Mobile communication services on aircraft
MCV services	Mobile communication services on board vessels
MHz	Megahertz (1 000 000 Hz)
MIDS	Multifunctional Information Distribution System
MSI	Maritime Service Identity
MWS	Multimedia Wireless system
NAVTEX	Navigation Text Messaging system
ОВ	Outside Broadcasting
PAMR	Public Access Mobile Radio
PMR	Private Mobile Radio
PMSE	Programme Making and Special Events
RACON	Radar Beacon

Acronym	Description
RLAN	Radio Local Area Network
SAB	Services Ancillary to Broadcasting
SAP	Services Ancillary to Programming
s-E	Space-to-Earth direction of transmission
S-PCS	Satellite Personal Communications System
SRD	Short Range Device
SRR	Short Range Radar
S-S	Space-space direction of transmission
SSR	Secondary Surveillance Radar
TACAN	Tactical Air Navigation System
TDD	Time Division Duplex
TRA-ECS	Terrestrial Radio Applications capable of providing Electronic Communications Services
UMTS	Universal Mobile Telecommunications Systems
UWB	Ultra-Wideband
VOR	VHF Omnidirectional Range

Acronym	Description
VSAT	Very Small Aperture Terminal
WARC	World Administrative Radio Conference
WAS	Wireless Access System
WRC	World Radiocommunication Conference

Terms and Definitions

Term	Definition
Allocation	Entry in the Table of Frequency Allocations of a given frequency band for the purpose of its use by one or more terrestrial or space radiocommunication services or the radio astronomy service under specified conditions. This term shall also be applied to the frequency band concerned.
Aeronautical mobile (OR)** service	An aeronautical mobile service intended for communications, including those relating to flight coordination, primarily outside national or international civil air routes.
Aeronautical mobile (R)* service	An aeronautical mobile service reserved for communications relating to safety and regularity of flight, primarily along national or international civil air routes.

** (OR): off-route.

* (R): route.

((((

209 | The Radio Frequency Plan for Malta

Term	Definition
Aeronautical mobile service	A mobile service between aeronautical stations and aircraft stations, or between aircraft stations, in which survival craft stations may participate; emergency position-indicating radiobeacon stations may also participate in this service on designated distress and emergency frequencies.
Aeronautical mobile- satellite (OR)** service	An aeronautical mobile-satellite service intended for communications, including those relating to flight coordination, primarily outside national and international civil air routes.
Aeronautical mobile- satellite (R)* service	An aeronautical mobile-satellite service reserved for communications relating to safety and regularity of flights, primarily along national or international civil air routes.
Aeronautical mobile- satellite service	A mobile-satellite service in which mobile earth stations are located on board aircraft; survival craft stations and emergency position- indicating radiobeacon stations may also participate in this service.
Aeronautical radionavigation service	A radionavigation service intended for the benefit and for the safe operation of aircraft.
Aeronautical radionavigation-satellite service	A radionavigation-satellite service in which earth stations are located on board aircraft.
Amateur service	A radiocommunication service for the purpose of self-training, intercommunication and technical investigations carried out by amateurs, that is, by duly authorized persons interested in radio technique solely with a personal aim and without pecuniary interest.
Amateur-satellite service	A radiocommunication service using space stations on earth satellites for the same purposes as those of the amateur service.
Broadcasting service	A radiocommunication service in which the transmissions are intended for direct reception by the general public. This service may include sound transmissions, television transmissions or other types of transmission.

Term	Definition
Broadcasting-satellite service	A radiocommunication service in which signals transmitted or retransmitted by space stations are intended for direct reception by the general public.
	In the broadcasting-satellite service, the term "direct reception" shall encompass both individual reception and community reception.
Deep space	Space at distances from the Earth equal to, or greater than, 2 × 106 km.
Earth exploration-satellite service	A radiocommunication service between earth stations and one or more space stations, which may include links between space stations, in which:
	 information relating to the characteristics of the Earth and its natural phenomena, including data relating to the state of the environment, is obtained from active sensors or passive sensors on Earth satellites;
	 similar information is collected from airborne or Earth-based platforms;
	 such information may be distributed to earth stations within the system concerned;
	 platform interrogation may be included.
	This service may also include feeder links necessary for its operation.
Fixed service	A radiocommunication service between specified fixed points.
Fixed-satellite service	A radiocommunication service between earth stations at given positions, when one or more satellites are used; the given position may be a specified fixed point or any fixed point within specified areas; in some cases this service includes satellite-to-satellite links, which may also be operated in the inter-satellite service; the fixed-satellite service may also include feeder links for other space radiocommunication services.
Harmful interference	Interference which endangers the functioning of a radionavigation service or of other safety services or which otherwise seriously degrades, obstructs or repeatedly interrupts a radiocommunication service operating in accordance with the applicable international, European or national regulations.

Term	Definition			
Industrial, scientific and medical (ISM) applications (of radio frequency energy)	Operation of equipment or appliances designed to generate and use locally radio frequency energy for industrial, scientific, medical, domestic or similar purposes, excluding applications in the field of telecommunications.			
Instrument landing system	A radionavigation system which provides aircraft with horizontal and vertical guidance just before and during landing and, at certain fixed points, indicates the distance to the reference point of landing.			
Instrument landing system glide path	A system of vertical guidance embodied in the instrument landing system which indicates the vertical deviation of the aircraft from its optimum path of descent.			
Interference	The effect of unwanted energy due to one or a combination of emissions, radiations, or inductions upon reception in a radiocommunication system, manifested by any performance degradation, misinterpretation, or loss of information which could be extracted in the absence of such unwanted energy.			
Land mobile service	A mobile service between base stations and land mobile stations, or between land mobile stations.			
Land mobile-satellite A mobile-satellite service in which mobile earth stations are located on land. service				
Maritime mobile service	A mobile service between coast stations and ship stations, or between ship stations, or between associated on-board communication stations; survival craft stations and emergency position-indicating radiobeacon stations may also participate in this service.			
Maritime mobile-satellite service	A mobile-satellite service in which mobile earth stations are located on board ships; survival craft stations and emergency position- indicating radiobeacon stations may also participate in this service.			
Maritime radionavigation service	tion A radionavigation service intended for the benefit and for the safe operation of ships.			

Term	Definition
Maritime radionavigation- satellite service	A radionavigation-satellite service in which earth stations are located on board ships.
Meteorological aids service	A radiocommunication service used for meteorological, including hydrological, observations and exploration.
Meteorological-satellite service	An earth exploration-satellite service for meteorological purposes.
Mobile service	A radiocommunication service between mobile and land stations, or between mobile stations.
Mobile-satellite service	A radiocommunication service:
	 between mobile earth stations and one or more space stations, or between space stations used by this service; or
	 between mobile earth stations by means of one or more space stations.
	This service may also include feeder links necessary for its operation.
Public correspondence	Any telecommunication which the offices and stations must, by reason of their being at the disposal of the public, accept for transmission.
Radar	A radiodetermination system based on the comparison of reference signals with radio signals reflected, or retransmitted, from the position to be determined.
Radar beacon (racon)	A transmitter-receiver associated with a fixed navigational mark which, when triggered by a radar, automatically returns a distinctive signal which can appear on the display of the triggering radar, providing range, bearing and identification information.
Radio astronomy	Astronomy based on the reception of radio waves of cosmic origin.
Radio astronomy service	A service involving the use of radio astronomy.

Term	Definition
Radio waves or Hertzian waves	Electromagnetic waves of frequencies arbitrarily lower than 3 000 GHz, propagated in space without artificial guide.
Radiocommunication service	A service involving the transmission, emission and/or reception of radio waves for specific telecommunication purposes.
Radiodetermination	The determination of the position, velocity and/or other characteristics of an object, or the obtaining of information relating to these parameters, by means of the propagation properties of radio waves.
Radiodetermination service	A radiocommunication service for the purpose of radiodetermination.
Radiodetermination- satellite service	A radiocommunication service for the purpose of radiodetermination involving the use of one or more space stations. This service may also include feeder links necessary for its own operation.
Radiolocation	Radiodetermination used for purposes other than those of radionavigation.
Radiolocation service	A radiodetermination service for the purpose of radiolocation.
Radiolocation-satellite	A radiodetermination-satellite service used for the purpose of radiolocation.
service	This service may also include the feeder links necessary for its operation.
Radionavigation	Radiodetermination used for the purposes of navigation, including obstruction warning.
Radionavigation service	A radiodetermination service for the purpose of radionavigation.
Radionavigation-satellite service	A radiodetermination-satellite service used for the purpose of radionavigation. This service may also include feeder links necessary for its operation.
Safety service	Any radiocommunication service used permanently or temporarily for the safeguarding of human life and property.

((()

((((

Term	Definition		
Secondary service	Unless national norms state otherwise, stations of a secondary service:		
	 (a) shall not cause harmful interference to stations of primary services to which frequencies are already assigned or to which frequencies maybe assigned at a later date; 		
	(b) cannot claim protection from harmful interference from stations of a primary service to which frequencies are already assigned or may be assigned at a later date; and		
	(c) can claim protection, however from harmful interference from stations of the same or other secondary service(s) to which frequencies may be assigned at a later date.		
Ship movement service	A safety service in the maritime mobile service other than a port operations service, between coast stations and ship stations, o between ship stations, in which messages are restricted to those relating to the movement of ships.		
	Messages which are of a public correspondence nature shall be excluded from this service.		
Space research service	A radiocommunication service in which spacecraft or other objects in space are used for scientific or technological research purposes		
Space telemetry	The use of telemetry for the transmission from a space station of results of measurements made in a spacecraft, including those relating to the functioning of the spacecraft.		
Special service	A radiocommunication service, not otherwise defined in this Section, carried on exclusively for specific needs of general utility, an not open to public correspondence.		
Standard frequency and time signal service	A radiocommunication service for scientific, technical and other purposes, providing the transmission of specified frequencies, tim signals, or both, of stated high precision, intended for general reception.		
Standard frequency and time signal-satellite service	A radiocommunication service using space stations on earth satellites for the same purposes as those of the standard frequency and time signal service. This service may also include feeder links necessary for its operation.		
Telecommand	The use of telecommunication for the transmission of signals to initiate, modify or terminate functions of equipment at a distance.		

Term	Definition
Telecommunication	Any transmission, emission or reception of signs, signals, writings, images and sounds or intelligence of any nature by wire, radio, optical or other electromagnetic systems.
Telemetry	The use of telecommunication for automatically indicating or recording measurements at a distance from the measuring instrument.

Annex 02:

Relevant footnotes from the ITU Radio Regulations

5.53 Administrations authorizing the use of frequencies below 8.3 kHz shall ensure that no harmful interference is caused to services to which the bands above 8.3 kHz are allocated. (WRC-12)

5.54 Administrations conducting scientific research using frequencies below 8.3 kHz are urged to advise other administrations that may be concerned in order that such research may be afforded all practicable protection from harmful interference. (WRC-12)

5.54A Use of the 8.3-11.3 kHz frequency band by stations in the meteorological aids service is limited to passive use only. In the band 9-11.3 kHz, meteorological aids stations shall not claim protection from stations of the radionavigation service submitted for notification to the Bureau prior to 1 January 2013. For sharing between stations of the meteorological aids service and stations in the radionavigation service submitted for notification after this date, the most recent version of Recommendation ITU-R RS.1881 should be applied. (WRC-12)

5.56 The stations of services to which the bands 14-19.95 kHz and 20.05-70 kHz and in Region 1 also the bands 72-84 kHz and 86-90 kHz are allocated may transmit standard frequency and time signals. Such stations shall be afforded protection from harmful interference. In Armenia, Azerbaijan, Belarus, the Russian Federation, Georgia, Kyrgyzstan, Tajikistan and Turkmenistan, the frequencies 25 kHz and 50 kHz will be used for this purpose under the same conditions. (WRC-23)

5.57 The use of the bands 14-19.95 kHz, 20.05-70 kHz and 70-90 kHz (72-84 kHz and 86-90 kHz in Region 1) by the maritime mobile service is limited to coast radiotelegraph stations (A1A and F1B only). Exceptionally, the use of class J2B or J7B emissions is authorized subject to the necessary bandwidth not exceeding that normally used for class A1A or F1B emissions in the band concerned.

5.60 In the bands 70-90 kHz (70-86 kHz in Region 1) and 110-130 kHz (112-130 kHz in Region 1), pulsed radionavigation systems may be used on condition that they do not cause harmful interference to other services to which these bands are allocated.

5.62 Administrations which operate stations in the radionavigation service in the band 90-110 kHz are urged to coordinate technical and operating characteristics in such a way as to avoid harmful interference to the services provided by these stations.

5.64 Only classes A1A or F1B, A2C, A3C, F1C or F3C emissions are authorized for stations of the fixed service in the bands allocated to this service between 90 kHz and 160 kHz (148.5 kHz in Region 1) and for stations of the maritime mobile service in the bands allocated to this service between 110 kHz and 160 kHz (148.5 kHz in Region 1). Exceptionally, class J2B or J7B emissions are also authorized in the bands between 110 kHz and 160 kHz (148.5 kHz in Region 1) for stations of the maritime mobile service.

5.67 *Additional allocation:* in Mongolia, Kyrgyzstan and Turkmenistan, the band 130-148.5 kHz is also allocated to the radionavigation service on a secondary basis. Within and between these countries this service shall have an equal right to operate. (WRC-07)

5.67A Stations in the amateur service using frequencies in the band 135.7-137.8 kHz shall not exceed a maximum radiated power of 1 W (e.i.r.p.) and shall not cause harmful interference to stations of the radionavigation service operating in countries listed in No. **5.67**. (WRC-07)

5.73 The band 285-325 kHz (283.5-325 kHz in Region 1) in the maritime radionavigation service may be used to transmit supplementary navigational information using narrow-band techniques, on condition that no harmful interference is caused to radiobeacon stations operating in the radionavigation service. (WRC-97)

5.74 *Additional Allocation:* in Region 1, the frequency band 285.3-285.7 kHz is also allocated to the maritime radionavigation service (other than radiobeacons) on a primary basis.

5.76 The frequency 410 kHz is designated for radio direction-finding in the maritime radionavigation service. The other radionavigation services to which the band 405-415 kHz is allocated shall not cause harmful interference to radio direction-finding in the band 406.5-413.5 kHz.

5.79 In the maritime mobile service, the frequency bands 415-495 kHz and 505-526.5 kHz are limited to radiotelegraphy and may also be used for the NAVDAT system in accordance with the most recent version of Recommendation ITU-R M.2010, subject to agreement between interested and affected administrations. NAVDAT transmitting stations are limited to coast stations. (WRC-19)

5.79A When establishing coast stations in the NAVTEX service on the frequencies 490 kHz, 518 kHz and 4 209.5 kHz, administrations are strongly recommended to coordinate the operating characteristics in accordance with the procedures of the International Maritime Organization (IMO) (see Resolution **339** (**Rev.WRC-07**)). (WRC-07)

5.80A The maximum equivalent isotopically radiated power (e.i.r.p.) of stations in the amateur service using frequencies in the band 472-479 kHz shall not exceed 1 W. Administrations may increase this limit of e.i.r.p. to 5 W in portions of their territory which are at a distance of over 800 km from the borders of Algeria, Saudi Arabia, Azerbaijan, Bahrain, Belarus, China, Comoros, Djibouti, Egypt, United Arab Emirates, the Russian Federation, Iran (Islamic Republic of), Iraq, Jordan, Kazakhstan, Kuwait, Lebanon, Libya, Morocco, Mauritania, Oman, Uzbekistan, Qatar, Syrian Arab Republic, Kyrgyzstan, Somalia, Sudan, Tunisia, Ukraine and Yemen. In this frequency band, stations in the amateur service shall not cause harmful interference to, or claim protection from, stations of the aeronautical radionavigation service. (WRC-12)

5.82 In the maritime mobile service, the frequency 490 kHz is to be used exclusively for the transmission by coast stations of navigational and meteorological warnings and urgent information to ships, by means of narrow-band direct-printing telegraphy. The conditions for use of the frequency 490 kHz are prescribed in Articles **31** and **52**. In using the frequency band 415-495 kHz for the aeronautical radionavigation service, administrations are requested to ensure that no harmful interference is caused to the frequency 490 kHz. In using the frequency band 472-479 kHz for the amateur service, administrations shall ensure that no harmful interference is caused to the frequency 490 kHz. (WRC-12)

5.82C The frequency band 495-505 kHz is used for the international NAVDAT system as described in the most recent version of Recommendation ITU-R M.2010. NAVDAT transmitting stations are limited to coast stations. (WRC-19)

5.82D When establishing coast stations in the NAVDAT system on the frequencies 500 kHz and 4 226 kHz, the conditions for the use of the frequencies 500 kHz and 4 226 kHz are prescribed in Articles 31 and 52. Administrations are strongly recommended to coordinate the NAVDAT systems operating characteristics in accordance with the procedures of the International Maritime Organization (IMO) (see Resolution 364 (WRC-23)). (WRC-23)

5.84 The conditions for the use of the frequency 518 kHz by the maritime mobile service are prescribed in Articles 31 and 52. (WRC-07)

5.90 In the band 1 605-1 705 kHz, in cases where a broadcasting station of Region 2 is concerned, the service area of the maritime mobile stations in Region 1 shall be limited to that provided by ground-wave propagation.

5.92 Some countries of Region 1 use radiodetermination systems in the bands 1 606.5-1 625 kHz, 1 635-1 800 kHz, 1 850-2 160 kHz, 2 194-2 300 kHz, 2 502-2 850 kHz and 3 500-3 800 kHz, subject to agreement obtained under No. 9.21. The radiated mean power of these stations shall not exceed 50 W.

5.96 In Germany, Armenia, Austria, Azerbaijan, Belarus, Croatia, Denmark, Estonia, the Russian Federation, Finland, Georgia, Hungary, Ireland, Iceland, Israel, Kazakhstan, Latvia, Liechtenstein, Lithuania, Malta, Moldova, Norway, Uzbekistan, Poland, Kyrgyzstan, Slovakia, the Czech Rep., the United Kingdom, Sweden, Switzerland, Tajikistan, Turkmenistan and Ukraine, administrations may allocate up to 200 kHz to their amateur service in the bands 1715-1800 kHz and 1850-2000 kHz. However, when allocating the bands within this range to their amateur service, administrations shall, after prior consultation with administrations of neighbouring countries, take such steps as may be necessary to prevent harmful interference from their amateur service to the fixed and mobile services of other countries. The mean power of any amateur station shall not exceed 10 W. (WRC-15)

5.98 *Alternative allocation*: in Armenia, Azerbaijan, Belarus, Belgium, Cameroon, Congo (Rep. of the), Denmark,, Eritrea, Spain, Ethiopia, the Russian Federation, Georgia, Greece, Italy, Kazakhstan, Lebanon, Lithuania, the Syrian Arab Republic, Türkiye, Kyrgyzstan, Somalia, Tajikistan, Tunisia, and Turkmenistan, , the band 1 810-1 830 kHz is allocated to the fixed and mobile, except aeronautical mobile, services on a primary basis. (WRC-23)

5.99 *Additional allocation:* in Saudi Arabia, Austria, Egypt, Iraq, Libya, Uzbekistan, , Romania, Slovakia, Slovenia, Chad, and Togo, the band 1 810-1 830 kHz is also allocated to the fixed and mobile, except aeronautical mobile, services on a primary basis. (WRC-23)

5.100 In Region 1, the authorization to use the band 1 810-1 830 kHz by the amateur service in countries situated totally or partially north of 40° N shall be given only after consultation with the countries mentioned in Nos. **5.98** and **5.99** to define the necessary steps to be taken to prevent harmful interference between amateur stations and stations of other services operating in accordance with Nos. **5.98** and **5.99**.

5.103 In Region 1, in making assignments to stations in the fixed and mobile services in the bands 1 850-2 045 kHz, 2 194-2 498 kHz, 2 502-2 625 kHz and 2 650-2 850 kHz, administrations should bear in mind the special requirements of the maritime mobile service.

5.104 In Region 1, the use of the band 2025-2045 kHz by the meteorological aids service is limited to oceanographic buoy stations.

5.108 The carrier frequency 2 182 kHz is an international distress and calling frequency for radiotelephony. The conditions for the use of the band 2 173.5-2 190.5 kHz are prescribed in Articles **31** and **52**. (WRC-07)

5.109 The frequencies 2 187.5 kHz, 4 207.5 kHz, 6 312 kHz, 8 414.5 kHz, 12 577 kHz and 16 804.5 kHz are international distress frequencies for digital selective calling. The conditions for the use of these frequencies are prescribed in Article **31**.

5.110 The frequencies 2 174.5 kHz, 4 177.5 kHz, 6 268 kHz, 8 376.5 kHz, 12 520 kHz and 16 695 kHz are are used for the automatic connection system (ACS), as described in the most recent version of Recommendation ITU-R M.541. (WRC-23)

5.111 The carrier frequencies 2 182 kHz, 3 023 kHz, 5 680 kHz, 8 364 kHz and the frequencies 121.5 MHz, 156.525 MHz, 156.8 MHz and 243 MHz may also be used, in accordance with the procedures in force for terrestrial radiocommunication services, for search and rescue operations concerning manned space vehicles. The conditions for the use of the frequencies are prescribed in Article **31**.

The same applies to the frequencies 10 003 kHz, 14 993 kHz and 19 993 kHz, but in each of these cases emissions must be confined in a band of ± 3 kHz about the frequency. (WRC-07)

5.113 For the conditions for the use of the bands 2300-2495 kHz (2498 kHz in Region 1), 3200-3400 kHz, 4750-4995 kHz and 5005-5060 kHz by the broadcasting service, see Nos. 5.16 to 5.20, 5.21 and 23.3 to 23.10.

5.115 The carrier (reference) frequencies 3 023 kHz and 5 680 kHz may also be used, in accordance with Article **31**, by stations of the maritime mobile service engaged in coordinated search and rescue operations. (WRC-07)

5.116 Administrations are urged to authorize the use of the band 3 155-3 195 kHz to provide a common worldwide channel for low power wireless hearing aids. Additional channels for these devices may be assigned by administrations in the bands between 3 155 kHz and 3 400 kHz to suit local needs.

It should be noted that frequencies in the range 3 000 kHz to 4 000 kHz are suitable for hearing aid devices which are designed to operate over short distances within the induction field.

5.127 The use of the band 4 000-4 063 kHz by the maritime mobile service is limited to ship stations using radiotelephony (see No. 52.220 and Appendix 17).

5.128 Frequencies in the frequency bands 4 063-4 123 kHz and 4 130-4 438 kHz may be used exceptionally by stations in the fixed service, communicating only within the boundary of the country in which they are located, with a mean power not exceeding 50 W, on condition that harmful interference is not caused to the maritime mobile service. In addition, in Afghanistan, Argentina, Armenia, Belarus, Botswana, Burkina Faso, the Central African Rep., China, the Russian Federation, Georgia, India, Kazakhstan, Mali, Niger, Pakistan, Kyrgyzstan, Tajikistan, Chad, Turkmenistan and Ukraine, in the frequency bands 4 063-4 123 kHz, 4 130-4 133 kHz and 4 408-4 438 kHz, stations in the fixed service, with a mean power not exceeding 1 kW, can be operated on condition that they are situated at least 600 km from the coast and that harmful interference is not caused to the maritime mobile service. (WRC-19)

((((((((

5.130 The conditions for the use of the carrier frequencies 4 125 kHz and 6 215 kHz are prescribed in Articles 31 and 52. (WRC-07)

5.131 The frequency 4 209.5 kHz is used exclusively for the transmission by coast stations of meteorological and navigational warnings and urgent information to ships by means of narrow-band direct-printing techniques. (WRC-97)

5.132 The frequencies 4210 kHz, 6314 kHz, 8416.5 kHz, 12579 kHz, 16806.5 kHz, 19680.5 kHz, 22376 kHz and 26100.5 kHz are the international frequencies for the transmission of maritime safety information (MSI) (see Appendix 15 and **17**). (WRC-23)

5.132A Stations in the radiolocation service shall not cause harmful interference to, or claim protection from, stations operating in the fixed or mobile services. Applications of the radiolocation service are limited to oceanographic radars operating in accordance with Resolution **612 (Rev.WRC-12)**. (WRC-12)

5.133B Stations in the amateur service using the frequency band 5 351.5-5 366.5 kHz shall not exceed a maximum radiated power of 15 W (e.i.r.p.). However, in Region 2 in Mexico, stations in the amateur service using the frequency band 5 351.5-5 366.5 kHz shall not exceed a maximum radiated power of 20 W (e.i.r.p.). In the following Region 2 countries: Antigua and Barbuda, Argentina, Bahamas, Barbados, Belize, Bolivia, Brazil, Chile, Colombia, Costa Rica, Cuba, Dominican Republic, Dominica, El Salvador, Ecuador, Grenada, Guatemala, Guyana, Haiti, Honduras, Jamaica, Nicaragua, Panama, Paraguay, Peru, Saint Lucia, Saint Kitts and Nevis, Saint Vincent and the Grenadines, Suriname, Trinidad and Tobago, Uruguay, Venezuela, as well as the overseas countries and territories within the Kingdom of the Netherlands in Region 2, stations in the amateur service using the frequency band 5 351.5-5 366.5 kHz shall not exceed a maximum radiated power of 25 W (e.i.r.p.). (WRC-19)

5.134 The use of the frequency bands 5 900-5 950 kHz, 7 300-7 350 kHz, 9 400-9 500 kHz, 11 600-11 650 kHz, 12 050-12 100 kHz, 13 570-13 600 kHz, 13 800-13 870 kHz, 15 600-15 800 kHz, 17 480-17 550 kHz and 18 900-19 020 kHz by the broadcasting service is subject to the application of the procedure of Article **12**. Administrations are encouraged to use these frequency bands to facilitate the introduction of digitally modulated emissions in accordance with the provisions of Resolution 517 (Rev.WRC-19). (WRC-19)

5.136 Additional allocation: frequencies in the band 5 900-5 950 kHz may be used by stations in the following services, communicating only within the boundary of the country in which they are located: fixed service (in all three Regions), land mobile service (in Region 1), mobile except aeronautical mobile (R) service (in Regions 2 and 3), on condition that harmful interference is not caused to the broadcasting service. When using frequencies for these services, administrations are urged to use the minimum power required and to take account of the seasonal use of frequencies by the broadcasting service published in accordance with the Radio Regulations. (WRC-07)

5.137 On condition that harmful interference is not caused to the maritime mobile service, the bands 6 200-6 213.5 kHz and 6 220.5-6 525 kHz may be used exceptionally by stations in the fixed service, communicating only within the boundary of the country in which they are located, with a mean power not exceeding 50 W. At the time of notification of these frequencies, the attention of the Bureau will be drawn to the above conditions.

((((((((

5.137A The frequencies 6 337.5 kHz, 8 443 kHz, 12 663.5 kHz, 16 909.5 kHz and 22 450.5 kHz are the regional frequencies for the transmission of maritime safety information (MSI) by means of the NAVDAT system (see Appendices 15 and 17). (WRC-23)

5.138 The following bands:

6 765-6 795 kHz	(centre frequency 6 780 kHz),
433.05-434.79 MHz	(centre frequency 433.92 MHz) in Region 1 except in the countries mentioned in No. 5.280 ,
61-61.5 GHz	(centre frequency 61.25 GHz),
122-123 GHz	(centre frequency 122.5 GHz), and
244-246 GHz	(centre frequency 245 GHz)

are designated for industrial, scientific and medical (ISM) applications. The use of these frequency bands for ISM applications shall be subject to special authorization by the administration concerned, in agreement with other administrations whose radiocommunication services might be affected. In applying this provision, administrations shall have due regard to the latest relevant ITU-R Recommendations.

5.143 In Region 1, frequencies in the band 7 350-7 450 kHz may be used by stations in the fixed and land mobile services communicating only within the boundary of the country in which they are located on condition that harmful interference is not caused to the broadcasting service. The total radiated power of each station shall not exceed 24 dBW. (WRC-12)

5.143B In Region 1, the band 7 350-7 450 kHz is allocated, until 29 March 2009, to the fixed service on a primary basis and to the land mobile service on a secondary basis. After 29 March 2009, on condition that harmful interference is not caused to the broadcasting service, frequencies in the band 7 350-7 450 kHz may be used by stations in the fixed and land mobile services communicating only within the boundary of the country in which they are located, each station using a total radiated power that shall not exceed 24 dBW. (WRC-03)

5.145 The conditions for the use of the carrier frequencies 8 291 kHz, 12 290 kHz and 16 420 kHz are prescribed in Articles 31 and 52. (WRC-07)

5.145A Stations in the radiolocation service shall not cause harmful interference to, or claim protection from, stations operating in the fixed service. Applications of the radiolocation service are limited to oceanographic radars operating in accordance with Resolution **612 (Rev.WRC-12)**. (WRC-12)

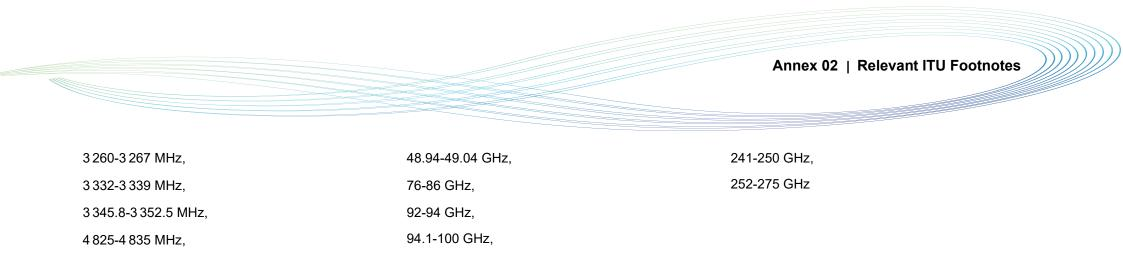
(((((

5.146 *Additional allocation:* frequencies in the bands 9 400-9 500 kHz, 11 600-11 650 kHz, 12 050-12 100 kHz, 15 600-15 800 kHz, 17 480-17 550 kHz and 18 900-19 020 kHz may be used by stations in the fixed service, communicating only within the boundary of the country in which they are located, on condition that harmful interference is not caused to the broadcasting service. When using frequencies in the fixed service, administrations are urged to use the minimum power required and to take account of the seasonal use of frequencies by the broadcasting service published in accordance with the Radio Regulations. (WRC-07)

5.147 On condition that harmful interference is not caused to the broadcasting service, frequencies in the bands 9 775-9 900 kHz, 11 650-11 700 kHz and 11 975-12 050 kHz may be used by stations in the fixed service communicating only within the boundary of the country in which they are located, each station using a total radiated power not exceeding 24 dBW.

5.149 In making assignments to stations of other services to which the bands:

13 360-13 410 kHz,	4 950-4 990 MHz,	102-109.5 GHz,
25 550-25 670 kHz,	4 990-5 000 MHz,	111.8-114.25 GHz,
37.5-38.25 MHz,	6 650-6 675.2 MHz,	128.33-128.59 GHz,
73-74.6 MHz in Regions 1 and 3,	10.6-10.68 GHz,	129.23-129.49 GHz,
150.05-153 MHz in Region 1,	14.47-14.5 GHz,	130-134 GHz,
322-328.6 MHz,	22.01-22.21 GHz,	136-148.5 GHz,
406.1-410 MHz,	22.21-22.5 GHz,	151.5-158.5 GHz,
608-614 MHz in Regions 1 and 3,	22.81-22.86 GHz,	168.59-168.93 GHz,
1 330-1 400 MHz,	23.07-23.12 GHz,	171.11-171.45 GHz,
1 610.6-1 613.8 MHz,	31.2-31.3 GHz,	172.31-172.65 GHz,
1 660-1 670 MHz,	31.5-31.8 GHz in Regions 1 and 3,	173.52-173.85 GHz,
1 718.8-1 722.2 MHz,	36.43-36.5 GHz,	195.75-196.15 GHz,
2 655-2 690 MHz,	42.5-43.5 GHz,	209-226 GHz,



are allocated, administrations are urged to take all practicable steps to protect the radio astronomy service from harmful interference. Emissions from spaceborne or airborne stations can be particularly serious sources of interference to the radio astronomy service (see Nos. **4.5** and **4.6** and Article **29**). (WRC-07)

5.150 The following bands:

13 553-13 567 kHz	(centre frequency 13 560 kHz),
26 957-27 283 kHz	(centre frequency 27 120 kHz),
40.66-40.70 MHz	(centre frequency 40.68 MHz),
902-928 MHz	in Region 2 (centre frequency 915 MHz),
2 400-2 500 MHz	(centre frequency 2 450 MHz),
5 725-5 875 MHz	(centre frequency 5 800 MHz), and
24-24.25 GHz	(centre frequency 24.125 GHz)

are also designated for industrial, scientific and medical (ISM) applications. Radiocommunication services operating within these bands must accept harmful interference which may be caused by these applications. ISM equipment operating in these bands is subject to the provisions of No. **15.13**.

5.151 Additional allocation: frequencies in the bands 13 570-13 600 kHz and 13 800-13 870 kHz may be used by stations in the fixed service and in the mobile except aeronautical mobile (R) service, communicating only within the boundary of the country in which they are located, on the condition that harmful interference is not caused to the broadcasting service. When using frequencies in these services, administrations are urged to use the minimum power required and to take account of the seasonal use of frequencies by the broadcasting service published in accordance with the Radio Regulations. (WRC-07)

5.155B The band 21 870-21 924 kHz is used by the fixed service for provision of services related to aircraft flight safety.

5.156A The use of the band 23 200-23 350 kHz by the fixed service is limited to provision of services related to aircraft flight safety.

5.157 The use of the band 23 350-24 000 kHz by the maritime mobile service is limited to inter-ship radiotelegraphy.

5.159A The use of the frequency band 40-50 MHz by the Earth exploration-satellite service (active) shall be in accordance with the geographical area restrictions and the operational and technical conditions defined in Resolution 677 (WRC-23). The provisions of this footnote in no way diminish the obligation of the Earth exploration satellite service (active) to operate as a secondary service in accordance with Nos. **5.29** and **5.30**. (WRC-23)

5.161B *Alternative allocation*: in Albania, Germany, Armenia, Austria, Belarus, Belgium, Bosnia and Herzegovina, Cyprus, Vatican, Croatia, Denmark, Spain, Estonia, Finland, France, Greece, Hungary, Ireland, Iceland, Italy, Latvia, Liechtenstein, Lithuania, Luxembourg, North Macedonia, Malta, Moldova, Monaco, Montenegro, Norway, Uzbekistan, Netherlands, Portugal, Kyrgyzstan, Slovakia, Czech Rep., Romania, United Kingdom, San Marino, Slovenia, Sweden, Switzerland, Turkey and Ukraine, the frequency band 42-42.5 MHz is allocated to the fixed and mobile services on a primary basis. (WRC-19)

5.162A Additional allocation: in Germany, Australia, Austria, Belgium, Bosnia and Herzegovina, China, Vatican, Korea (Rep. of), Denmark, Spain, Estonia, the Russian Federation, Finland, France, Indonesia, Ireland, Iceland, Italy, Japan, Latvia, Liechtenstein, Lithuania, Luxembourg, North Macedonia, Monaco, Montenegro, Norway, the Netherlands, Poland, Portugal, the Dem. People's Rep. of Korea, the Czech Rep., the United Kingdom, Serbia, Slovenia, Sweden and Switzerland, the frequency band 46-68 MHz is also allocated to the radiolocation service on a secondary basis. This use is limited to the operation of wind profiler radars in accordance with Resolution 217 (Rev.WRC-23). (WRC-23)

5.164 Additional allocation: in Albania, Algeria, Germany, Austria, Belgium, Bosnia and Herzegovina, Botswana, Bulgaria, Côte d'Ivoire, Croatia, Denmark, Spain, Estonia, Eswatini, Finland, France, Gabon, Greece, Hungary, Ireland, Israel, Italy, Jordan, Lebanon, Libya, Liechtenstein, Lithuania, Luxembourg, Madagascar, Mali, Malta, Morocco, Mauritania, Monaco, Montenegro, Nigeria, Norway, the Netherlands, Poland, Syrian Arab Republic, Slovakia, Czech Rep., Romania, the United Kingdom, Serbia, Slovenia, Sweden, Switzerland, Chad, Togo, Tunisia and Turkey, the frequency band 47-68 MHz, in South Africa the frequency band 47-50 MHz, and in Latvia the frequency bands 48.5-56.5 MHz and 58-68 MHz, are also allocated to the land mobile service on a primary basis. However, stations of the land mobile service in the countries mentioned in connection with each frequency band referred to in this footnote shall not cause harmful interference to, or claim protection from, existing or planned broadcasting stations of countries other than those mentioned in connection with the frequency band. (WRC-19)

5.166B In Region 1, stations in the amateur service operating on a secondary basis shall not cause harmful interference to, or claim protection from, stations of the broadcasting service. The field strength generated by an amateur station in Region 1 in the frequency band 50-52 MHz shall not exceed a calculated value of $+6 \text{ dB}(\mu\text{V/m})$ at a height of 10 m above ground for more than 10% of time along the border of a country with operational analogue broadcasting stations in Region 1 and of neighbouring countries with broadcasting stations in Region 3 listed in Nos. **5.167** and **5.168**. (WRC-19)

5.169 *Alternative allocation*: in Botswana, Eswatini, Lesotho, Malawi, Namibia, Rwanda, South Africa, Zambia and Zimbabwe, the frequency band 50-54 MHz is allocated to the amateur service on a primary basis. In Senegal, the frequency band 50-51 MHz is allocated to the amateur service on a primary basis. (WRC-19)

5.169B Except countries listed under No. **5.169**, stations in the amateur service used in Region 1, in all or part of the 50-54 MHz frequency band, shall not cause harmful interference to, or claim protection from, stations of other services used in accordance with the Radio Regulations in Algeria, Armenia, Azerbaijan, Belarus, Egypt, Russian Federation, Iran (Islamic Republic of), Iraq, Kazakhstan, Kyrgyzstan, Libya, Uzbekistan, Palestine*, the Syrian Arab Republic, Sudan, Tunisia and Ukraine. The field strength generated by an amateur station in the frequency band 50-54 MHz shall not exceed a value of +6 dB(μ V/m) at a height of 10 m above ground for more than 10% of time along the borders of the countries listed in this provision. (WRC-19)

5.180 The frequency 75 MHz is assigned to marker beacons. Administrations shall refrain from assigning frequencies close to the limits of the guardband to stations of other services which, because of their power or geographical position, might cause harmful interference or otherwise place a constraint on marker beacons.

Every effort should be made to improve further the characteristics of airborne receivers and to limit the power of transmitting stations close to the limits 74.8 MHz and 75.2 MHz.

5.197A Additional allocation: the frequency band 108-117.975 MHz is also allocated on a primary basis to the aeronautical mobile (R) service, limited to systems operating in accordance with recognized international aeronautical standards. Such use shall be in accordance with Resolution **413** (**Rev.WRC-23**)^{*}. The use of the band 108-112 MHz by the aeronautical mobile (R) service shall be limited to systems composed of ground-based transmitters and associated receivers that provide navigational information in support of air navigation functions in accordance with recognized international aeronautical standards. (WRC-23)

5.198A The use of the frequency band 117.975-137 MHz by the aeronautical mobile-satellite (R) service is subject to coordination under No. 9.11A.No. 9.16 does not apply. Such use shall be limited to non-geostationary-satellite systems operated in accordance with international aeronautical standards. Resolution 406 (WRC-23) applies. (WRC-23)


5.198B The use of the frequency band 117.975-137 MHz by the aeronautical mobile (R) service shall have priority over use by the aeronautical mobile-satellite (R) service. (WRC-23)

5.200 In the frequency band 117.975-137 MHz, the frequency 121.5 MHz is the aeronautical emergency frequency and, where required, the frequency 123.1 MHz is the aeronautical frequency auxiliary to 121.5 MHz. Mobile stations of the maritime mobile service may communicate on these frequencies under the conditions laid down in Article **31** for distress and safety purposes with stations of the aeronautical mobile service and the aeronautical mobile-satellite service. (WRC-23)

5.203C The use of the space operation service (space-to-Earth) with non-geostationary satellite short-duration mission systems in the frequency band 137-138 MHz is subject to Resolution 660 (WRC-19). Resolution 32 (WRC-19) applies. These systems shall not cause harmful interference to, or claim protection from, the existing services to which the frequency band is allocated on a primary basis. (WRC-19)

Note by the Secretariat: This Resolution was revised by WRC-12.

^{**} This provision was previously numbered as No. 5.347A. It was renumbered to preserve the sequential order.



5.208 The use of the band 137-138 MHz by the mobile-satellite service is subject to coordination under No. 9.11A. (WRC-97)

5.208A In making assignments to space stations in the mobile-satellite service in the frequency bands 137-138 MHz, 387-390 MHz and 400.15-401 MHz and in the maritime mobile-satellite service (space-to-Earth) in the frequency bands 157.1875-157.3375 MHz and 161.7875-161.9375 MHz, administrations shall take all practicable steps to protect the radio astronomy service in the frequency bands 150.05-153 MHz, 322-328.6 MHz, 406.1-410 MHz and 608-614 MHz from harmful interference from unwanted emissions as shown in the most recent version of Recommendation ITU-R RA.769. (WRC-19)

5.208B^{**} In the frequency bands:

137-138 MHz, 157.1875-157.3375 MHz, 161.7875-161.9375 MHz, 387-390 MHz, 400.15-401 MHz, 1 452-1 492 MHz, 1 525-1 610 MHz, 1 613.8-1 626.5 MHz, 2 655-2 690 MHz, 21.4-22 GHz,

Resolution 739 (Rev.WRC-19) applies. (WRC-19)

5.209 The use of the bands 137-138 MHz, 148-150.05 MHz, 399.9-400.05 MHz, 400.15-401 MHz, 454-456 MHz and 459-460 MHz by the mobile-satellite service is limited to non-geostationary-satellite systems. (WRC-97)

5.209A The use of the frequency band 137.175-137.825 MHz by non-geostationary-satellite systems in the space operation service identified as short-duration mission in accordance with Appendix 4 is not subject to No. 9.11A. (WRC-19)

5.211 Additional allocation: in Germany, Saudi Arabia, Austria, Bahrain, Belgium, Denmark, the United Arab Emirates, Spain, Finland, Greece, Guinea, Ireland, Israel, Kenya, Kuwait, Lebanon, Liechtenstein, Luxembourg, North Macedonia, Mali, Malta, Montenegro, Norway, the Netherlands, Qatar, Slovakia, the United Kingdom, Serbia, Slovenia, Somalia, Sweden, Switzerland, Tanzania, Tunisia and Turkey, the frequency band 138-144 MHz is also allocated to the maritime mobile and land mobile services on a primary basis (WRC-19) **5.218** *Additional allocation:* the band 148-149.9 MHz is also allocated to the space operation service (Earth-to-space) on a primary basis, subject to agreement obtained under No. **9.21**. The bandwidth of any individual transmission shall not exceed ±25 kHz.

((((((

5.218A The frequency band 148-149.9 MHz in the space operation service (Earth-to-space) may be used by non-geostationary-satellite systems with short-duration missions. Non-geostationary-satellite systems in the space operation service used for a short-duration mission in accordance with Resolution **32 (WRC-19)** of the Radio Regulations are not subject to agreement under No. **9.21**. At the stage of coordination, the provisions of Nos. **9.17** and **9.18** also apply. In the frequency band 148-149.9 MHz, non-geostationary-satellite systems with short-duration missions shall not cause unacceptable interference to, or claim protection from, existing primary services within this frequency band, or impose additional constraints on the space operation and mobile-satellite services. In addition, earth stations in non-geostationary-satellite systems in the frequency band 148-149.9 MHz shall ensure that the power flux-density does not exceed $-149 \text{ dB}(W/(m^2 \cdot 4 \text{ kHz}))$ for more than 1% of time at the border of the territory of the following countries: Armenia, Azerbaijan, Belarus, China, Korea (Rep. of), Cuba, Russian Federation, India, Iran (Islamic Republic of), Japan, Kazakhstan, Malaysia, Uzbekistan, Kyrgyzstan, Thailand and Viet Nam. In case this power flux-density limit is exceeded, agreement under No. **9.21** is required to be obtained from countries mentioned in this footnote. (WRC-19)

5.219 The use of the frequency band 148-149.9 MHz by the mobile-satellite service is subject to coordination under No. **9.11A**. The mobile-satellite service shall not constrain the development and use of the fixed, mobile and space operation services in the frequency band 148-149.9 MHz. The use of the frequency band 148-149.9 MHz by non-geostationary-satellite systems in the space operation service identified as short-duration mission is not subject to No. **9.11A**. (WRC-19)

5.220 The use of the frequency bands 149.9-150.05 MHz and 399.9-400.05 MHz by the mobile-satellite service is subject to coordination under No. **9.11A**. (WRC-15)

5.221 Stations of the mobile-satellite service in the frequency band 148-149.9 MHz shall not cause harmful interference to, or claim protection from, stations of the fixed or mobile services operating in accordance with the Table of Frequency Allocations in the following countries: Albania, Algeria, Germany, Saudi Arabia, Australia, Austral, Bahrain, Bangladesh, Barbados, Belarus, Belgium, Benin, Bosnia and Herzegovina, Botswana, Brunei Darussalam, Bulgaria, Cameroon, China, Cyprus, Congo (Rep. of the), Korea (Rep. of), Côte d'Ivoire, Croatia, Cuba, Denmark, Djibouti, Egypt, the United Arab Emirates, Eritrea, Spain, Estonia, Eswatini, Ethiopia, the Russian Federation, Finland, France, Gabon, Georgia, Ghana, Greece, Guinea, Guinea Bissau, Hungary, India, Iran (Islamic Republic of), Ireland, Iceland, Israel, Italy, Jamaica, Japan, Jordan, Kazakhstan, Kenya, Kuwait, Lesotho, Latvia, Lebanon, Libya, Liechtenstein, Lithuania, Luxembourg, North Macedonia, Malaysia, Mali, Malta, Mauritania, Moldova, Mongolia, Montenegro, Mozambique, Namibia, Norway, New Zealand, Oman, Uganda, Uzbekistan, Panama, Papua New Guinea, Paraguay, the Netherlands, the Philippines, Poland, Portugal, Qatar, the Syrian Arab Republic, Türkiye, Kyrgyzstan, Dem. People's Rep. of Korea, Slovakia, Romania, the United Kingdom, Senegal, Serbia, Sierra Leone, Singapore, Slovenia, Somalia, Sudan, Sri Lanka, South Africa, Sweden, Switzerland, Tanzania, Chad, Togo, Tonga, Trinidad and Tobago, Tunisia, Ukraine, Viet Nam, Yemen, Zambia and Zimbabwe. (WRC-23)

5.226 The frequency 156.525 MHz is the international distress, safety and calling frequency for the maritime mobile VHF radiotelephone service using digital selective calling (DSC). The conditions for the use of this frequency and the band 156.4875-156.5625 MHz are contained in Articles **31** and **52**, and in Appendix **18**.

The frequency 156.8 MHz is the international distress, safety and calling frequency for the maritime mobile VHF radiotelephone service. The conditions for the use of this frequency and the band 156.7625-156.8375 MHz are contained in Article **31** and Appendix **18**.

(((((((((

In the bands 156-156.4875 MHz, 156.5625-156.7625 MHz, 156.8375-157.45 MHz, 160.6-160.975 MHz and 161.475-162.05 MHz, each administration shall give priority to the maritime mobile service on only such frequencies as are assigned to stations of the maritime mobile service by the administration (see Articles **31** and **52**, and Appendix **18**).

Any use of frequencies in these bands by stations of other services to which they are allocated should be avoided in areas where such use might cause harmful interference to the maritime mobile VHF radiocommunication service.

However, the frequencies 156.8 MHz and 156.525 MHz and the frequency bands in which priority is given to the maritime mobile service may be used for radiocommunications on inland waterways subject to agreement between interested and affected administrations and taking into account current frequency usage and existing agreements. (WRC-07)

5.227 *Additional allocation:* the bands 156.4875-156.5125 MHz and 156.5375-156.5625 MHz are also allocated to the fixed and land mobile services on a primary basis. The use of these bands by the fixed and land mobile services shall not cause harmful interference to nor claim protection from the maritime mobile VHF radiocommunication service. (WRC-07)

5.228 The use of the frequency bands 156.7625-156.7875 MHz and 156.8125-156.8375 MHz by the mobile-satellite service (Earth-to-space) is limited to the reception of automatic identification system (AIS) emissions of long-range AIS broadcast messages (Message 27, see the most recent version of Recommendation ITU-R M.1371). With the exception of AIS emissions, emissions in these frequency bands by systems operating in the maritime mobile service for communications shall not exceed 1 W. (WRC-12)

5.228A The frequency bands 161.9625-161.9875 MHz and 162.0125-162.0375 MHz may be used by aircraft stations for the purpose of search and rescue operations and other safety-related communications. (WRC-12)

5.228AA The use of the frequency bands 161.9375-161.9625 MHz and 161.9875-162.0125 MHz by the maritime mobile-satellite (Earth-to-space) service is limited to the systems which operate in accordance with Appendix **18**. (WRC-15)

5.228AB The use of the frequency bands 157.1875-157.3375 MHz and 161.7875-161.9375 MHz by the maritime mobile-satellite service (Earth-to-space) is limited to non-geostationary-satellite systems operating in accordance with Appendix **18**. (WRC-19)

5.228AC The use of the frequency bands 157.1875-157.3375 MHz and 161.7875-161.9375 MHz by the maritime mobile-satellite service (space-to-Earth) is limited to non-geostationary-satellite systems operating in accordance with Appendix **18**. Such use is subject to agreement obtained under No. **9.21** with respect to the terrestrial services in Azerbaijan, Belarus, China, Korea (Rep. of), Cuba, the Russian Federation, the Syrian Arab Republic, the Dem. People's Rep. of Korea, South Africa and Viet Nam. (WRC-19)

5.228B The use of the frequency bands 161.9625-161.9875 MHz and 162.0125-162.0375 MHz by the fixed and land mobile services shall not cause harmful interference to, or claim protection from, the maritime mobile service. (WRC-12)

5.228F The use of the frequency bands 161.9625-161.9875 MHz and 162.0125-162.0375 MHz by the mobile-satellite service (Earth-to-space) is limited to the reception of automatic identification system emissions from stations operating in the maritime mobile service. (WRC-12)

5.235 *Additional allocation:* in Germany, Austria, Belgium, Denmark, Spain, Finland, France, Israel, Italy, Liechtenstein, Malta, Monaco, Norway, the Netherlands, the United Kingdom, Sweden and Switzerland, the band 174-223 MHz is also allocated to the land mobile service on a primary basis. However, the stations of the land mobile service shall not cause harmful interference to, or claim protection from, broadcasting stations, existing or planned, in countries other than those listed in this footnote.

5.254 The bands 235-322 MHz and 335.4-399.9 MHz may be used by the mobile-satellite service, subject to agreement obtained under No. **9.21**, on condition that stations in this service do not cause harmful interference to those of other services operating or planned to be operated in accordance with the Table of Frequency Allocations except for the additional allocation made in footnote No. **5.256A**. (WRC-03)

5.255 The bands 312-315 MHz (Earth-to-space) and 387-390 MHz (space-to-Earth) in the mobile-satellite service may also be used by non-geostationary-satellite systems. Such use is subject to coordination under No. **9.11A**.

5.256 The frequency 243 MHz is the frequency in this band for use by survival craft stations and equipment used for survival purposes. (WRC-07)

5.256A Additional allocation: in China, the Russian Federation, and Kazakhstan, the band 258-261 MHz is also allocated to the space research service (Earth-to-space) and space operation service (Earth-to-space) shall not cause harmful interference to, nor claim protection from, nor constrain the use and development of, the mobile service systems and mobile-satellite service systems operating in the band. Stations in space research service (Earth-to-space) and space operation service (Earth-to-space) shall not constrain the future development of fixed service systems of other countries. (WRC-03)

5.257 The band 267-272 MHz may be used by administrations for space telemetry in their countries on a primary basis, subject to agreement obtained under No. **9.21**.

5.258 The use of the band 328.6-335.4 MHz by the aeronautical radionavigation service is limited to Instrument Landing Systems (glide path).

5.260A In the frequency band 399.9-400.05 MHz, the maximum e.i.r.p. of any emission of earth stations in the mobile-satellite service shall not exceed 5 dBW in any 4 kHz band and the maximum e.i.r.p. of each earth station in the mobile-satellite service shall not exceed 5 dBW in the whole 399.9-400.05 MHz frequency band. Until 22 November 2022, this limit shall not apply to satellite systems for which complete notification information has been received by the Radiocommunication Bureau by 22 November 2019 and that have been brought into use by that date. After 22 November 2022, these limits shall apply to all systems within the mobile-satellite service operating in this frequency band.

In the frequency band 399.99-400.02 MHz, the e.i.r.p. limits as specified above shall apply after 22 November 2022 to all systems within the mobilesatellite service. Administrations are requested that their mobile-satellite service satellite links in the 399.99-400.02 MHz frequency band comply with the e.i.r.p. limits as specified above, after 22 November 2019. (WRC-19)

5.260B In the frequency band 400.02-400.05 MHz, the provisions of No. **5.260A** are not applicable for telecommand uplinks within the mobile-satellite service. (WRC-19)

5.261 Emissions shall be confined in a band of ± 25 kHz about the standard frequency 400.1 MHz.

5.263 The band 400.15-401 MHz is also allocated to the space research service in the space-to-space direction for communications with manned space vehicles. In this application, the space research service will not be regarded as a safety service.

5.264 The use of the band 400.15-401 MHz by the mobile-satellite service is subject to coordination under No. **9.11A**. The power flux-density limit indicated in Annex 1 of Appendix **5** shall apply until such time as a competent world radiocommunication conference revises it.

5.264A In the frequency band 401-403 MHz, the maximum e.i.r.p. of any emission of each earth station in the meteorological-satellite service and the Earth exploration-satellite service shall not exceed 22 dBW in any 4 kHz band for geostationary-satellite systems and non-geostationary-satellite systems with an orbit of apogee equal or greater than 35 786 km.

The maximum e.i.r.p. of any emission of each earth station in the meteorological-satellite service and the Earth exploration-satellite service shall not exceed 7 dBW in any 4 kHz band for non-geostationary-satellite systems with an orbit of apogee lower than 35 786 km.

The maximum e.i.r.p. of each earth station in the meteorological-satellite service and the Earth exploration-satellite service shall not exceed 22 dBW for geostationary-satellite systems and non-geostationary-satellite systems with an orbit of apogee equal or greater than 35 786 km in the whole 401-403 MHz frequency band. The maximum e.i.r.p. of each earth station in the meteorological-satellite service and the Earth exploration-satellite service shall not exceed 7 dBW for non-geostationary-satellite systems with an orbit of apogee lower than 35 786 km in the whole 401-403 MHz frequency band.

Until 22 November 2029, these limits shall not apply to satellite systems for which complete notification information has been received by the Radiocommunication Bureau by 22 November 2019 and that have been brought into use by that date. After 22 November 2029, these limits shall apply to all systems within the meteorological-satellite service and the Earth exploration-satellite service operating in this frequency band. (WRC-19)

5.264B Non-geostationary-satellite systems in the meteorological-satellite service and the Earth exploration-satellite service for which complete notification information has been received by the Radiocommunication Bureau no later 28 April 2007 are exempt from provisions of No. **5.264A** and may continue to operate in the frequency band 401.898-402.522 MHz on a primary basis without exceeding a maximum e.i.r.p. level of 12 dBW. (WRC-23)

5.265 In the frequency band 403-410 MHz, Resolution 205 (Rev.WRC-19) applies. (WRC-19)

.((((((((

5.266 The use of the band 406-406.1 MHz by the mobile-satellite service is limited to low power satellite emergency position-indicating radiobeacons (see also Article **31**). (WRC-07)

5.267 Any emission capable of causing harmful interference to the authorized uses of the band 406-406.1 MHz is prohibited.

5.268 Use of the band 410-420 MHz by the space research service is limited to communications within 5 km of an orbiting, manned space vehicle. The power flux-density at the surface of the Earth produced by emissions from extra-vehicular activities shall not exceed -153 dB(W/m²) for $0^{\circ} \le \delta \le 5^{\circ}$, -153 + 0.077 ($\delta - 5$) dB(W/m²) for $5^{\circ} \le \delta \le 70^{\circ}$ and -148 dB(W/m²) for $70^{\circ} \le \delta \le 90^{\circ}$, where δ is the angle of arrival of the radio-frequency wave and the reference bandwidth is 4 kHz. In this frequency band, stations of the space research service (space-to-space) shall not claim protection from, nor constrain the use and development of, stations of the fixed and mobile services. No. 4.10 does not apply. (WRC-15)

5.279A The use of the frequency band 432-438 MHz by sensors in the Earth exploration-satellite service (active) shall be in accordance with Recommendation ITU-R RS.1260-2. Additionally, the Earth exploration-satellite service (active) in the frequency band 432-438 MHz shall not cause harmful interference to the aeronautical radionavigation service in China. The provisions of this footnote in no way diminish the obligation of the Earth exploration-satellite service (active) to operate as a secondary service in accordance with Nos. **5.29** and **5.30**. (WRC-19)

5.282 In the bands 435-438 MHz, 1 260-1 270 MHz, 2 400-2 450 MHz, 3 400-3 410 MHz (in Regions 2 and 3 only) and 5 650-5 670 MHz, the amateur-satellite service may operate subject to not causing harmful interference to other services operating in accordance with the Table (see No. **5.43**). Administrations authorizing such use shall ensure that any harmful interference caused by emissions from a station in the amateur-satellite service is immediately eliminated in accordance with the provisions of No. **25.11**. The use of the bands 1 260-1 270 MHz and 5 650-5 670 MHz by the amateur-satellite service is limited to the Earth-to-space direction.

5.286 The band 449.75-450.25 MHz may be used for the space operation service (Earth-to-space) and the space research service (Earth-to-space), subject to agreement obtained under No. **9.21**.

5.286A The use of the bands 454-456 MHz and 459-460 MHz by the mobile-satellite service is subject to coordination under No. 9.11A. (WRC-97)

5.286AA The frequency band 450-470 MHz is identified for use by administrations wishing to implement International Mobile Telecommunications (IMT) - see Resolution **224 (Rev.WRC-19)**. This identification does not preclude the use of this frequency band by any application of the services to which it is allocated and does not establish priority in the Radio Regulations. (WRC-19)

5.287 Use of the frequency bands 457.5125-457.5875 MHz and 467.5125-467.5875 MHz by the maritime mobile service is limited to on-board communication stations. The characteristics of the equipment and the channelling arrangement shall be in accordance with Recommendation ITU-R M.1174-4. The use of these frequency bands in territorial waters is subject to the national regulations of the administration concerned. (WRC-19)

5.289 Earth exploration-satellite service applications, other than the meteorological-satellite service, may also be used in the bands 460-470 MHz and 1 690-1710 MHz for space-to-Earth transmissions subject to not causing harmful interference to stations operating in accordance with the Table.

5.295A Additional allocation: in Albania, Germany, Andorra, Austria, Belgium, Bosnia and Herzegovina, Bulgaria, Cyprus, Vatican, Croatia, Denmark, Estonia, Finland, France, Georgia, Greece, Hungary, Ireland, Iceland, Latvia, Liechtenstein, Lithuania, Luxembourg, North Macedonia, Malta, Moldova, Monaco, Montenegro, Norway, Uzbekistan, Kingdom of the Netherlands, Poland, Portugal, Türkiye, Slovakia, the Czech Republic, Romania, the United Kingdom, San Marino, Serbia, Slovenia, Sweden, Switzerland and Ukraine, the frequency band 470-694 MHz is allocated to the mobile, except aeronautical mobile, service on a secondary basis, subject to agreement obtained under **No. 9.21**. For the protection of the broadcasting service, stations in the mobile service shall not create a field strength for more than 1% of the time at the highest of the clutter height or 10 m above ground level at the border of the territory of any other administration that exceeds the field strength value as calculated using § 4.1.3.2 of Annex 2 to the GE06 Agreement with regard to allowance for multiple interference, Table A.1.10 and the methodology given in the GE06 Agreement. These limits may be exceeded on the territory of any country whose administration has so agreed. This allocation shall in no way adversely affect the broadcast development or undermine new entries of the broadcasting service to the GE06 Plan. (WRC-23)

5.296 *Additional allocation:* in Albania, Algeria, Germany, Angola, Saudi Arabia, Austria, Bahrain, Belgium, Benin, Bosnia and Herzegovina, Botswana, Bulgaria, Burkina Faso, Burundi, Cameroon, Vatican, Congo (Rep. of the), Côte d'Ivoire, Croatia, Denmark, Djibouti, Egypt, United Arab Emirates, Spain, Estonia, Eswatini, Finland, France, Gabon, Gambia, Georgia, Ghana, Hungary, Iraq, Ireland, Iceland, Israel, Italy, Jordan, Kenya, Kuwait, Lesotho, Latvia, Lebanon, Libya, Liechtenstein, Lithuania, Luxembourg, North Macedonia, Malawi, Mali, Malta, Morocco, Mauritius, Mauritania, Moldova, Monaco, Mozambique, Namibia, Niger, Nigeria, Norway, Oman, Uganda, Palestine** the Netherlands, Poland, Portugal, Qatar, the Syrian Arab Republic, Türkiye, Slovakia, the Czech Republic, Romania, the United Kingdom, Rwanda, San Marino, Senegal, Serbia, Sudan, South Africa, Sweden, Switzerland, Tanzania, Chad, Togo, Tunisia, Ukraine, Zambia and Zimbabwe, the frequency band 470-694 MHz is also allocated on a secondary basis to the land mobile service, intended for applications ancillary to broadcasting and programme-making. Stations of the land mobile service in the countries listed in this footnote shall not cause harmful interference to existing or planned stations operating in accordance with the Table in countries other than those listed in this footnote. (WRC-23)

5.306 *Additional allocation:* in Region 1, except in the African Broadcasting Area (see Nos. **5.10** to **5.13**), and in Region 3, the band 608-614 MHz is also allocated to the radio astronomy service on a secondary basis.

5.312 Additional allocation: in Armenia, Azerbaijan, Belarus, the Russian Federation, Georgia, Kazakhstan, Uzbekistan, Kyrgyzstan, Tajikistan, Turkmenistan and Ukraine, the frequency band 645-862 MHz, and in Bulgaria the frequency bands 726-753 MHz, 778-811 MHz and 822-852 MHz, are also allocated to the aeronautical radionavigation service on a primary basis. (WRC-23)

5.312A In Region 1, the use of the frequency band 694-790 MHz by the mobile, except aeronautical mobile, service is subject to the provisions of Resolution 760 (Rev.WRC-23). See also Resolution 224 (Rev.WRC-23). (WRC-23)

5.312B The frequency band 698-960 MHz, or portions thereof, in Region 2, and the frequency band 694-960 MHz, or portions thereof, in Region 1, are identified for use by high-altitude platform stations as International Mobile Telecommunications (IMT) base stations (HIBS). This identification does not preclude the use of these

^{*} Pursuant to Resolution 99 (Rev. Dubai, 2018) of the Plenipotentiary Conference, and taking into account the Israeli-Palestinian Interim Agreement of 28 September 1995.

frequency bands by any application of the services to which they are allocated and does not establish priority in the Radio Regulations.Resolution **213 (WRC-23)** shall apply. HIBS shall not claim protection from existing primary services. **No. 5.43A** does not apply, see resolves 2 of Resolution **213 (WRC-23)**. Such use of HIBS in the frequency bands 694-728 MHz, 830-835 MHz and 805.3-806.9 MHz is limited to reception by HIBS. (WRC-23)

5.316B In Region 1, the allocation to the mobile, except aeronautical mobile, service in the frequency band 790-862 MHz is subject to agreement obtained under No. **9.21** with respect to the aeronautical radionavigation service in countries mentioned in No. **5.312**. For countries party to the GE06 Agreement, the use of stations of the mobile service is also subject to the successful application of the procedures of that Agreement. Resolutions **224 (Rev.WRC-23)** and **749 (Rev.WRC-23)** shall apply, as appropriate. (WRC-23)

5.317A The parts of the frequency band 698-960 MHz in Region 2 and the frequency bands 694-790 MHz in Region 1 and 790-960 MHz in Regions 1 and 3 which are allocated to the mobile service on a primary basis are identified for use by administrations wishing to implement International Mobile Telecommunications (IMT) – see Resolutions **224 (Rev.WRC-23)**, **760 (Rev.WRC-23)** and **749 (Rev.WRC-23)**, where applicable. This identification does not preclude the use of these frequency bands by any application of the services to which they are allocated and does not establish priority in the Radio Regulations. (WRC-23)

5.322 In Region 1, in the frequency band 862-960 MHz, stations of the broadcasting service shall be operated only in the African Broadcasting Area (see Nos.
5.10 to 5.13) excluding Algeria, Burundi, Djibouti, Egypt, Spain, Lesotho, Libya, Morocco, Malawi, Namibia, Nigeria, South Africa, Tanzania, Zimbabwe and Zambia, subject to agreement obtained under No. 9.21. (WRC-23)

5.327A The use of the frequency band 960-1 164 MHz by the aeronautical mobile (R) service is limited to systems that operate in accordance with recognized international aeronautical standards. Such use shall be in accordance with Resolution **417 (Rev.WRC-15)**. (WRC-15)

5.328 The use of the band 960-1 215 MHz by the aeronautical radionavigation service is reserved on a worldwide basis for the operation and development of airborne electronic aids to air navigation and any directly associated ground-based facilities. (WRC-2000)

5.328A Stations in the radionavigation-satellite service in the band 1164-1215 MHz shall operate in accordance with the provisions of Resolution **609** (**Rev.WRC-07**) and shall not claim protection from stations in the aeronautical radionavigation service in the band 960-1215 MHz. No. **5.43A** does not apply. The provisions of No. **21.18** shall apply. (WRC-07)

5.328AA The frequency band 1 087.7-1 092.3 MHz is also allocated to the aeronautical mobile-satellite (R) service (Earth-to-space) on a primary basis, limited to the space station reception of Automatic Dependent Surveillance-Broadcast (ADS-B) emissions from aircraft transmitters that operate in accordance with recognized international aeronautical standards. Stations operating in the aeronautical mobile-satellite (R) service shall not claim protection from stations operating in the aeronautical radionavigation service. Resolution **425 (Rev.WRC-19)** shall apply. (WRC-19)

5.328B The use of the bands 1 164-1 300 MHz, 1 559-1 610 MHz and 5 010-5 030 MHz by systems and networks in the radionavigation-satellite service for which complete coordination or notification information, as appropriate, is received by the Radiocommunication Bureau after 1 January 2005 is subject to the application of the provisions of Nos. **9.12**, **9.12A** and **9.13**. Resolution **610 (WRC-03)** shall also apply; however, in the case of radionavigation-satellite service (space-to-space)

networks and systems, Resolution **610 (WRC-03)** shall only apply to transmitting space stations. In accordance with No. **5.329A**, for systems and networks in the radionavigation-satellite service (space-to-space) in the bands 1 215-1 300 MHz and 1 559-1 610 MHz, the provisions of Nos. **9.7**, **9.12**, **9.12A** and **9.13** shall only apply with respect to other systems and networks in the radionavigation-satellite service (space-to-space). (WRC-07)

5.329 Use of the radionavigation-satellite service in the frequency band 1 215-1 300 MHz shall be subject to the condition that no harmful interference is caused to, and no protection is claimed from, the radionavigation service authorized under No. **5.331**. Furthermore, the use of the radionavigation-satellite service in the frequency band 1 215-1 300 MHz shall be subject to the condition that no harmful interference is caused to the radiolocation service. No. **5.43** shall not apply in respect of the radiolocation service. Resolution **608 (Rev.WRC-19)** shall apply. (WRC-19)

5.329A Use of systems in the radionavigation-satellite service (space-to-space) operating in the bands 1 215-1 300 MHz and 1 559-1 610 MHz is not intended to provide safety service applications, and shall not impose any additional constraints on radionavigation-satellite service (space-to-Earth) systems or on other services operating in accordance with the Table of Frequency Allocations. (WRC-07)

5.332 In the band 1215-1260 MHz, active spaceborne sensors in the Earth exploration-satellite and space research services shall not cause harmful interference to, claim protection from, or otherwise impose constraints on operation or development of the radiolocation service, the radionavigation-satellite service and other services allocated on a primary basis. (WRC-2000)

5.332A Administrations authorizing operation of the amateur and amateur-satellite services in the frequency band 1 240-1 300 MHz, or portions thereof, shall ensure that the amateur and amateur-satellite services do not cause harmful interference to radionavigation-satellite service (space-to-Earth) receivers in accordance with No. **5.29** (see the most recent version of Recommendation ITU-R M.2164). The authorizing administration, upon receipt of a report of harmful interference caused by a station of the amateur or amateur-satellite services, shall take all necessary steps to rapidly eliminate such interference. (WRC-23)

5.335A In the band 1260-1300 MHz, active spaceborne sensors in the Earth exploration-satellite and space research services shall not cause harmful interference to, claim protection from, or otherwise impose constraints on operation or development of the radiolocation service and other services allocated by footnotes on a primary basis. (WRC-2000)

5.337 The use of the bands 1 300-1 350 MHz, 2 700-2 900 MHz and 9 000-9 200 MHz by the aeronautical radionavigation service is restricted to ground-based radars and to associated airborne transponders which transmit only on frequencies in these bands and only when actuated by radars operating in the same band.

5.337A The use of the band 1 300-1 350 MHz by earth stations in the radionavigation-satellite service and by stations in the radiolocation service shall not cause harmful interference to, nor constrain the operation and development of, the aeronautical-radionavigation service. (WRC-2000)

5.338A In the frequency bands 1 350-1 400 MHz, 1 427-1 452 MHz, 22.55-23.55 GHz, 24.25-27.5 GHz, 30-31.3 GHz, 49.7-50.2 GHz, 50.4-50.9 GHz, 51.4-52.4 GHz, 52.4-52.6 GHz, 81-86 GHz and 92-94 GHz, Resolution **750 (Rev.WRC-19)** applies. (WRC-19)

5.339 The bands 1 370-1 400 MHz, 2 640-2 655 MHz, 4 950-4 990 MHz and 15.20-15.35 GHz are also allocated to the space research (passive) and Earth exploration-satellite (passive) services on a secondary basis.

- **5.340** All emissions are prohibited in the following bands:
 - 1400-1427 MHz,
 - 2 690-2 700 MHz, except those provided for by No. 5.422,
 - 10.68-10.7 GHz, except those provided for by No. 5.483,
 - 15.35-15.4 GHz, except those provided for by No. 5.511,
 - 23.6-24 GHz,
 - 31.3-31.5 GHz,
 - 31.5-31.8 GHz, in Region 2,
 - 48.94-49.04 GHz, from airborne stations
 - 50.2-50.4 GHz*,
 - 52.6-54.25 GHz,
 - 86-92 GHz,
 - 100-102 GHz,
 - 109.5-111.8 GHz,
 - 114.25-116 GHz,
 - 148.5-151.5 GHz,

((((((

* **5.340.1** The allocation to the Earth exploration-satellite service (passive) and the space research service (passive) in the band 50.2-50.4 GHz should not impose undue constraints on the use of the adjacent bands by the primary allocated services in those bands. (WRC-97)

164-167 GHz, 182-185 GHz, 190-191.8 GHz, 200-209 GHz, 226-231.5 GHz, 250-252 GHz. (WRC-03)

5.341 In the bands 1 400-1 727 MHz, 101-120 GHz and 197-220 GHz, passive research is being conducted by some countries in a programme for the search for intentional emissions of extraterrestrial origin.

5.341A In Region 1, the frequency bands 1 427-1 452 MHz and 1 492-1 518 MHz are identified for use by administrations wishing to implement International Mobile Telecommunications (IMT) in accordance with Resolution **223 (Rev.WRC-15)**. This identification does not preclude the use of these frequency bands by any other application of the services to which it is allocated and does not establish priority in the Radio Regulations. The use of IMT stations is subject to agreement obtained under No. **9.21** with respect to the aeronautical mobile service used for aeronautical telemetry in accordance with No. **5.342**. (WRC-15)

5.345 Use of the frequency band 1 452-1 492 MHz by the broadcasting-satellite service, and by the broadcasting service, is limited to digital audio broadcasting and is subject to the provisions of Resolution **528 (Rev.WRC-19)**. (WRC-19)

5.346 In Algeria, Angola, Saudi Arabia, Bahrain, Benin, Botswana, Burkina Faso, Burundi, Cameroon, Central African Republic, Congo (Rep. of the), Côte d'Ivoire, Djibouti, Egypt, United Arab Emirates, Eswatini, Gabon, Gambia, Ghana, Guinea, Iraq, Jordan, Kenya, Kuwait, Lesotho, Lebanon, Liberia, Madagascar, Malawi, Mali, Morocco, Mauritius, Mauritania, Mozambique, Namibia, Niger, Nigeria, Oman, Uganda, Palestine**, Qatar, Dem. Rep. of the Congo, Rwanda, Senegal, Seychelles, Somalia, Sudan, South Sudan, South Africa, Tanzania, Chad, Togo, Tunisia, Zambia, and Zimbabwe, the frequency band 1 452-1 492 MHz is identified for use by administrations listed above wishing to implement International Mobile Telecommunications (IMT) in accordance with Resolution **223 (Rev.WRC-23)**. This identification does not preclude the use of this frequency band by any other application of the services to which it is allocated and does not establish priority in the Radio Regulations. The use of this frequency band for the implementation of IMT is subject to agreement obtained under No. **9.21** with respect to the aeronautical mobile service used for aeronautical telemetry in accordance with No. **5.342**. See also Resolution **761 (Rev.WRC-19)**. (WRC-23)

5.348 The use of the band 1 518-1 525 MHz by the mobile-satellite service is subject to coordination under No. **9.11A**. In the band 1 518-1 525 MHz stations in the mobile-satellite service shall not claim protection from the stations in the fixed service. No. **5.43A** does not apply. (WRC-03)

5.348A In the band 1518-1525 MHz, the coordination threshold in terms of the power flux-density levels at the surface of the Earth in application of No. **9.11A** for space stations in the mobile-satellite (space-to-Earth) service, with respect to the land mobile service use for specialized mobile radios or used in conjunction with public switched telecommunication networks (PSTN) operating within the territory of Japan, shall be -150 dB(W/m²) in any 4 kHz band for all angles of arrival, instead of those given in Table 5-2 of Appendix **5**. In the band 1518-1525 MHz stations in the mobile-satellite service shall not claim protection from stations in the mobile service in the territory of Japan. No. **5.43A** does not apply. (WRC-03)

5.351 The bands 1525-1544 MHz, 1545-1559 MHz, 1626.5-1645.5 MHz and 1646.5-1660.5 MHz shall not be used for feeder links of any service. In exceptional circumstances, however, an earth station at a specified fixed point in any of the mobile-satellite services may be authorized by an administration to communicate via space stations using these bands.

5.351A For the use of the bands 1 518-1 544 MHz, 1 545-1 559 MHz, 1 610-1 645.5 MHz, 1 646.5-1 660.5 MHz, 1 668-1 675 MHz, 1 980-2 010 MHz, 2 170-2 200 MHz, 2 483.5-2 520 MHz and 2 670-2 690 MHz by the mobile-satellite service, see Resolutions **212 (Rev.WRC-23)*** and **225 (Rev.WRC-23)***. (WRC-23)

5.352A In the frequency band 1 525-1 530 MHz, stations in the mobile-satellite service, except stations in the maritime mobile-satellite service, shall not cause harmful interference to, or claim protection from, stations of the fixed service in Algeria, Saudi Arabia, Egypt, Guinea, India, Israel, Italy, Jordan, Kuwait, Mali, Morocco, Mauritania, Nigeria, Oman, Pakistan, the Philippines, Qatar, Syrian Arab Republic, Viet Nam and Yemen notified prior to 1 April 1998. (WRC-19)

5.353A In applying the procedures of Section II of Article **9** to the mobile-satellite service in the frequency bands 1530-1544 MHz and 1626.5-1645.5 MHz, priority shall be given to accommodating the spectrum requirements for distress, urgency and safety communications of the Global Maritime Distress and Safety System (GMDSS). Maritime mobile-satellite distress, urgency and safety communications shall have priority access and immediate availability over all other mobile satellite communications operating within a network. Mobile-satellite systems shall not cause unacceptable interference to, or claim protection from, distress, urgency and safety communications of the GMDSS. Account shall be taken of the priority of safety-related communications in the other mobile-satellite services. The provisions of Resolution **222 (WRC-23)** shall apply. (WRC-23)

5.354 The use of the bands 1 525-1 559 MHz and 1 626.5-1 660.5 MHz by the mobile-satellite services is subject to coordination under No. 9.11A.

5.356 The use of the band 1 544-1 545 MHz by the mobile-satellite service (space-to-Earth) is limited to distress and safety communications (see Article 31).

5.357 Transmissions in the band 1 545-1 555 MHz from terrestrial aeronautical stations directly to aircraft stations, or between aircraft stations, in the aeronautical mobile (R) service are also authorized when such transmissions are used to extend or supplement the satellite-to-aircraft links.

5.357A In applying the procedures of Section II of Article **9** to the mobile-satellite service in the frequency bands 1 545-1 555 MHz and 1 646.5-1 656.5 MHz, priority shall be given to accommodating the spectrum requirements of the aeronautical mobile-satellite (R) service providing transmission of messages with priority 1 to 6 in Article **44**. Aeronautical mobile-satellite (R) service communications with priority 1 to 6 in Article **44** shall have priority access and immediate availability, by preemption if necessary, over all other mobile-satellite communications operating within a network. Mobile-satellite systems shall not cause unacceptable interference to,

.((((((((

or claim protection from, aeronautical mobile-satellite (R) service communications with priority 1 to 6 in Article **44**. Account shall be taken of the priority of safety-related communications in the other mobile-satellite services. The provisions of Resolution **222 (Rev.WRC-23)** shall apply. (WRC-23)

5.359 *Additional allocation:* in Germany, Saudi Arabia, Armenia, Azerbaijan, Belarus, Cameroon, the Russian Federation,, Georgia, Guinea, Guinea, Bissau, Jordan, Kazakhstan, Kuwait, Lithuania, Mauritania, Uganda, Uzbekistan, Pakistan, Poland, the Syrian Arab Republic, Kyrgyzstan, the Dem. People's Rep. of Korea, Romania, Tajikistan, Tunisia and Turkmenistan, the frequency bands 1 550-1 559 MHz, 1 610-1 645.5 MHz and 1 646.5-1 660 MHz are also allocated to the fixed service on a primary basis. Administrations are urged to make all practicable efforts to avoid the implementation of new fixed-service stations in these frequency bands. (WRC-23)

5.364 The use of the band 1 610-1 626.5 MHz by the mobile-satellite service (Earth-to-space) and by the radiodetermination-satellite service (Earth-to-space) is subject to coordination under No. **9.11A**. A mobile earth station operating in either of the services in this band shall not produce a peak e.i.r.p. density in excess of -15 dB(W/4 kHz) in the part of the band used by systems operating in accordance with the provisions of No. **5.366** (to which No. **4.10** applies), unless otherwise agreed by the affected administrations. In the part of the band where such systems are not operating, the mean e.i.r.p. density of a mobile earth station shall not exceed -3 dB(W/4 kHz). Stations of the mobile-satellite service shall not claim protection from stations in the aeronautical radionavigation service, stations operating in accordance with the provisions of No. **5.359**. Administrations responsible for the coordination of mobile-satellite networks shall make all practicable efforts to ensure protection of stations operating in accordance with the provisions of No. **5.366**.

5.365 The use of the band 1 613.8-1 626.5 MHz by the mobile-satellite service (space-to-Earth) is subject to coordination under No. 9.11A.

5.366 The band 1 610-1 626.5 MHz is reserved on a worldwide basis for the use and development of airborne electronic aids to air navigation and any directly associated ground-based or satellite-borne facilities. Such satellite use is subject to agreement obtained under No. **9.21**.

5.367 *Additional allocation*: The bands 1 610-1 626.5 MHz and 5 000-5 150 MHz are also allocated to the aeronautical mobile-satellite (R) service on a primary basis, subject to agreement obtained under No. **9.21**.

5.368 The provisions of No. **4.10** do not apply with respect to the radiodetermination-satellite and mobile-satellite services in the frequency band 1 610-1 626.5 MHz. However, No. **4.10** applies in the frequency band 1 610-1 626.5 MHz with respect to the aeronautical radionavigation-satellite service when operating in accordance with No. **5.366**, the aeronautical mobile satellite (R) service when operating in accordance with No. **5.367**, and in the frequency bands 1 614.4225-1 618.725 MHz or 1 616.3-1 620.38 MHz (Earth-to-space) (see resolves 5 of Resolution 365 (WRC-23)) and 1 621.35-1 626.5 MHz with respect to the maritime mobile-satellite service when used for the global maritime distress and safety system (GMDSS). In applying the procedure of Section II of Article 9, the provisions of No. 4.10 do not apply for the frequency bands 1 614.4225-1 618.725 MHz or 1 616.3-1 620.38 MHz (Earth-to-space) (see resolves 5 of Resolution 365 (WRC-23)) and 2 483.59-2 499.91 MHz (space-to-Earth) for the maritime mobile-satellite service when used for the GMDSS with satellite networks or systems for which complete coordination information has been received by the Radiocommunication Bureau before 20 November 2023. Resolution 365 (WRC-23) applies. (WRC-23)

5.369 *Different category of service:* in Angola, Australia, China, Eritrea, Ethiopia, India, Iran (Islamic Republic of), Israel, Lebanon, Liberia, Madagascar, Mali, Pakistan, Papua New Guinea, Syrian Arab Republic, the Dem. Rep. of the Congo, Sudan, South Sudan, Togo and Zambia, the allocation of the band 1 610-1 626.5 MHz to the radiodetermination-satellite service (Earth-to-space) is on a primary basis (see No. **5.33**), subject to agreement obtained under No. **9.21** from countries not listed in this provision. (WRC-12)

5.371 Additional allocation: in Region 1, the band 1 610-1 626.5 MHz (Earth-to-space) is also allocated to the radiodetermination-satellite service on a secondary basis, subject to agreement obtained under No. **9.21**. (WRC-12)

5.372 Harmful interference shall not be caused to stations of the radio astronomy service using the frequency band 1 610.6-1 613.8 MHz by stations of the radiodetermination-satellite and mobile-satellite services (No. **29.13** applies). The equivalent power flux-density (epfd) produced in the frequency band 1 610.6-1 613.8 MHz by all space stations of a non-geostationary-satellite system in the mobile-satellite service (space-to-Earth) operating in frequency band 1 613.8 MHz by all space stations of a non-geostationary-satellite system in the mobile-satellite service (space-to-Earth) operating in frequency band 1 613.8 MHz by all space stations of a non-geostationary-satellite system in the mobile-satellite service (space-to-Earth) operating in frequency band 1 613.8 1 626.5 MHz shall be in compliance with the protection criteria provided in Recommendations ITU-R RA.769-2 and ITU-R RA.1513-2, using the methodology given in Recommendation ITU-R M.1583-1, and the radio astronomy antenna pattern described in Recommendation ITU-R RA.1631-0. (WRC-19)

5.372A The maritime mobile-satellite service in the frequency bands 1 614.4225-1 618.725 MHz or 1 616.3-1 620.38 MHz (Earth-to-space) (see resolves 5 of Resolution 365 (WRC-23)) and 2 483.59-2 499.91 MHz (space-to-Earth) when they are used for the global maritime distress and safety system (GMDSS) is limited to the geostationary-satellite networks identified in Resolution 365 (WRC-23) and their associated earth stations located within a service area from 75°E to 135°E longitude and from 10°N to 55°N latitude. Resolution 365 (WRC-23) applies. (WRC-23)

5.373 Maritime mobile earth stations receiving in the frequency band 1 621.35-1 626.5 MHz shall not impose additional constraints on earth stations operating in the maritime mobile-satellite service or maritime earth stations of the radiodetermination-satellite service operating in accordance with the Radio Regulations in the frequency band 1 610-1 621.35 MHz or on earth stations operating in the maritime mobile-satellite service operating in accordance with the Radio Regulations in the frequency band 1 626.5-1 660.5 MHz, unless otherwise agreed between the notifying administrations. (WRC-19)

5.373A Maritime mobile earth stations receiving in the frequency band 1 621.35-1 626.5 MHz shall not impose constraints on the assignments of earth stations of the mobile-satellite service (Earth-to-space) and the radiodetermination-satellite service (Earth-to-space) in the frequency band 1 621.35-1 626.5 MHz in networks for which complete coordination information has been received by the Radiocommunication Bureau before 28 October 2019. (WRC-19)

5.374 Mobile earth stations in the mobile-satellite service operating in the bands 1631.5-1634.5 MHz and 1656.5-1660 MHz shall not cause harmful interference to stations in the fixed service operating in the countries listed in No. **5.359**. (WRC-97)

5.375 The use of the frequency band 1645.5-1646.5 MHz by the mobile-satellite service (Earth-to-space) and for inter-satellite links is limited to distress, urgency and safety communications (see Article **31**). (WRC-23)

5.376 Transmissions in the band 1 646.5-1 656.5 MHz from aircraft stations in the aeronautical mobile (R) service directly to terrestrial aeronautical stations, or between aircraft stations, are also authorized when such transmissions are used to extend or supplement the aircraft-to-satellite links.

5.376A Mobile earth stations operating in the band 1 660-1 660.5 MHz shall not cause harmful interference to stations in the radio astronomy service. (WRC-97)

5.379A Administrations are urged to give all practicable protection in the band 1 660.5-1 668.4 MHz for future research in radio astronomy, particularly by eliminating air-to-ground transmissions in the meteorological aids service in the band 1 664.4-1 668.4 MHz as soon as practicable.

5.379B The use of the frequency band 1 668-1 675 MHz by the mobile-satellite service is subject to coordination under No. 9.11A. (WRC-23)

5.379C In order to protect the radio astronomy service in the band 1 668-1 670 MHz, the aggregate power flux-density values produced by mobile earth stations in a network of the mobile-satellite service operating in this band shall not exceed -181 dB(W/m²) in 10 MHz and -194 dB(W/m²) in any 20 kHz at any radio astronomy station recorded in the Master International Frequency Register, for more than 2% of integration periods of 2 000 s. (WRC-03)

5.379D For sharing of the frequency band 1 668.4-1 675 MHz between the mobile-satellite service and the fixed and mobile services, Resolution **744 (Rev.WRC-23)** shall apply. (WRC-23)

5.379E In the band 1 668.4-1 675 MHz, stations in the mobile-satellite service shall not cause harmful interference to stations in the meteorological aids service in China, Iran (Islamic Republic of), Japan and Uzbekistan. In the band 1 668.4-1 675 MHz, administrations are urged not to implement new systems in the meteorological aids service and are encouraged to migrate existing meteorological aids service operations to other bands as soon as practicable. (WRC-03)

5.380A In the band 1 670-1 675 MHz, stations in the mobile-satellite service shall not cause harmful interference to, nor constrain the development of, existing earth stations in the meteorological-satellite service notified before 1 January 2004. Any new assignment to these earth stations in this band shall also be protected from harmful interference from stations in the mobile-satellite service. (WRC-07)

5.384A The frequency bands, 1710-1885 MHz, 2300-2400 MHz and 2500-2690 MHz, or portions of thereof, are identified for use by administrations wishing to implement International Mobile Telecommunications (IMT) in accordance with Resolution **223 (Rev.WRC-15)**. This identification does not preclude the use of these frequency bands by any application of the services to which they are allocated and does not establish priority in the Radio Regulations. (WRC-15)

5.385 Additional allocation: The band 1718.8-1722.2 MHz is also allocated to the radio astronomy service on a secondary basis for spectral line observations. (WRC-2000)

5.388 The frequency bands 1 885-2 025 MHz and 2 110-2 200 MHz are intended for use, on a worldwide basis, by administrations wishing to implement International Mobile Telecommunications (IMT). Such use does not preclude the use of these frequency bands by other services to which they are allocated. The frequency bands should be made available for IMT in accordance with Resolution **212 (Rev.WRC-23)** (see also Resolution **223 (Rev.WRC-23)**). (WRC-23)

5.388A In frequency bands 1 710-1 980 MHz, 2 010-2 025 MHz and 2 110-2 170 MHz in Regions 1 and 3 and in frequency bands 1 710-1 980 MHz and 2 110-2 160 MHz in Region 2 are identified for the use by high altitude platform stations as International Mobile Telecommunications (IMT) base stations (HIBS), The identification does not preclude the use of these frequency bands by any application of the services to which they are allocated and does not establish priority in the

Radio Regulations. **Resolution 221 (Rev.WRC-23)** shall apply. HIBS shall not claim protection from existing primary services. No. 5.43A does not apply. Such use of HIBS in the frequency bands 1 710-1 785 MHz in Regions 1 and 2, and 1 710-1 815 MHz in Region 3 is limited to reception by HIBS, and in the frequency band 2 110-2 170 MHz is limited to transmission from HIBS. (WRC-23)

5.389A The use of the bands 1 980-2 010 MHz and 2 170-2 200 MHz by the mobile-satellite service is subject to coordination under No. **9.11A** and to the provisions of Resolution **716 (Rev.WRC-23)**. (WRC-23)

5.391 In making assignments to the mobile service in the frequency bands 2 025-2 110 MHz and 2 200-2 290 MHz, administrations shall not introduce high-density mobile systems, as described in Recommendation ITU-R SA.1154-0, and shall take that Recommendation into account for the introduction of any other type of mobile system. (WRC-15)

5.392 Administrations are urged to take all practicable measures to ensure that space-to-space transmissions between two or more non-geostationary satellites, in the space research, space operations and Earth exploration-satellite services in the bands 2025-2110 MHz and 2200-2290 MHz, shall not impose any constraints on Earth-to-space, space-to-Earth and other space-to-space transmissions of those services and in those bands between geostationary and non-geostationary satellites.

5.398 In respect of the radiodetermination-satellite service in the band 2483.5-2500 MHz, the provisions of No. 4.10 do not apply.

5.398A *Different category of service:* In Armenia, Azerbaijan, Belarus, the Russian Federation, Kazakhstan, Uzbekistan, Kyrgyzstan, Tajikistan and Ukraine, the band 2 483.5-2 500 MHz is allocated on a primary basis to the radiolocation service. The radiolocation stations in these countries shall not cause harmful interference to, or claim protection from, stations of the fixed, mobile and mobile-satellite services operating in accordance with the Radio Regulations in the frequency band 2 483.5-2 500 MHz. (WRC-12)

5.399 Except for cases referred to in No. **5.401**, stations of the radiodetermination-satellite service operating in the frequency band 2 483.5-2 500 MHz for which notification information is received by the Bureau after 17 February 2012, and the service area of which includes Armenia, Azerbaijan, Belarus, the Russian Federation, Kazakhstan, Uzbekistan, Kyrgyzstan, Tajikistan and Ukraine, shall not cause harmful interference to, and shall not claim protection from stations of the radiolocation service operating in these countries in accordance with No. **5.398A**. (WRC-12).

5.401 In Angola, Australia, Bangladesh, China, Eritrea, Ethiopia, India, Iran (Islamic Republic of), Lebanon, Liberia, Libya, Madagascar, Mali, Pakistan, Papua New Guinea, Syrian Arab Republic, Dem. Rep. of the Congo, Sudan, Swaziland, Togo and Zambia, the frequency band 2 483.5-2 500 MHz was already allocated on a primary basis to the radiodetermination-satellite service before WRC-12, subject to agreement obtained under No. **9.21** from countries not listed in this provision. Systems in the radiodetermination-satellite service for which complete coordination information has been received by the Radiocommunication Bureau before 18 February 2012 will retain their regulatory status, as of the date of receipt of the coordination request information. (WRC-15)

((((((((

5.402 The use of the band 2483.5-2500 MHz by the mobile-satellite and the radiodetermination-satellite services is subject to the coordination under No. **9.11A**. Administrations are urged to take all practicable steps to prevent harmful interference to the radio astronomy service from emissions in the 2483.5-2500 MHz band, especially those caused by second-harmonic radiation that would fall into the 4990-5000 MHz band allocated to the radio astronomy service worldwide.

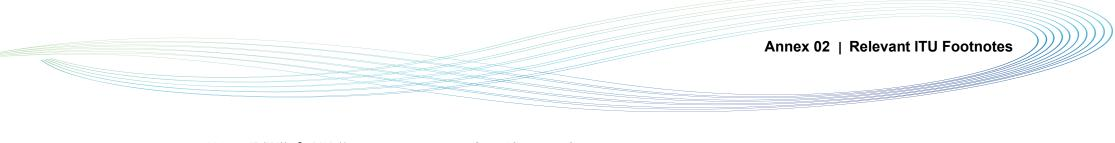
5.409A The frequency band 2 500-2 690 MHz in Regions 1 and 2, and the frequency band 2 500-2 655 MHz in Region 3 are identified for use by high-altitude platform stations as International Mobile Telecommunications (IMT) base stations (HIBS). This identification does not preclude the use of these frequency bands by any application of the services to which they are allocated and does not establish priority in the Radio Regulations. **Resolution 218 (WRC-23)** shall apply. HIBS shall not claim protection from existing primary services. No. **5.43A** does not apply. Such use of HIBS in the frequency bands 2 500-2 510 MHz in Regions 1 and 2, and 2 500-2 535 MHz in Region 3 is limited to reception by HIBS. (WRC-23)

5.410 The band 2 500-2 690 MHz may be used for tropospheric scatter systems in Region 1, subject to agreement obtained under No. **9.21**. No. **9.21** does not apply to tropospheric scatter links situated entirely outside Region 1. Administrations shall make all practicable efforts to avoid developing new tropospheric scatter systems in this band. When planning new tropospheric scatter radio-relay links in this band, all possible measures shall be taken to avoid directing the antennas of these links towards the geostationary-satellite orbit. (WRC-12)

5.413 In the design of systems in the broadcasting-satellite service in the bands between 2500 MHz and 2690 MHz, administrations are urged to take all necessary steps to protect the radio astronomy service in the band 2690-2700 MHz.

5.416 The use of the band 2 520-2 670 MHz by the broadcasting-satellite service is limited to national and regional systems for community reception, subject to agreement obtained under No. **9.21**. The provisions of No. **9.19** shall be applied by administrations in this band in their bilateral and multilateral negotiations. (WRC-07)

5.418 Additional allocation: in Korea (Rep. of), India, Japan and Thailand, the band 2 535-2 655 MHz is also allocated to the broadcasting-satellite service (sound) and complementary terrestrial broadcasting service on a primary basis. Such use is limited to digital audio broadcasting and is subject to the provisions of Resolution **528 (Rev.WRC-03)**. The provisions of No. **5.416** and Table **21-4** of Article **21**, do not apply to this additional allocation. Use of non-geostationary-satellite systems in the broadcasting-satellite service (sound) is subject to Resolution **539 (Rev.WRC-03)**. Geostationary broadcasting-satellite service (sound) systems for which complete Appendix **4** coordination information has been received after 1 June 2005 are limited to systems intended for national coverage. The power flux-density at the Earth's surface produced by emissions from a geostationary broadcasting satellite service (sound) space station operating in the band 2 630-2 655 MHz, and for which complete Appendix **4** coordination information has been received after 1 June 2005, shall not exceed the following limits, for all conditions and for all methods of modulation:



-130 dB(W/(m ² ·	MHz))	for	$0^{\circ} \le \theta \le 5^{\circ}$
-130 + 0.4 (θ – 5)	dB(W/(m ² · MHz))	for	$5^{\circ} < \theta \le 25^{\circ}$
-122 dB(W/(m ² ·	MHz))	for	25°< θ ≤ 90°

where θ is the angle of arrival of the incident wave above the horizontal plane, in degrees. These limits may be exceeded on the territory of any country whose administration has so agreed. As an exception to the limits above, the pfd value of -122 dB(W/(m² · MHz)) shall be used as a threshold for coordination under No. **9.11** in an area of 1 500 km around the territory of the administration notifying the broadcasting-satellite service (sound) system.

5.418B Use of the band 2 630-2 655 MHz by non-geostationary-satellite systems in the broadcasting-satellite service (sound), pursuant to No. **5.418**, for which complete Appendix **4** coordination information, or notification information, has been received after 2 June 2000, is subject to the application of the provisions of No. **9.12**. (WRC-03)

5.418C Use of the band 2 630-2 655 MHz by geostationary-satellite networks for which complete Appendix **4** coordination information, or notification information, has been received after 2 June 2000 is subject to the application of the provisions of No. **9.13** with respect to non-geostationary-satellite systems in the broadcasting-satellite service (sound), pursuant to No. **5.418** and No. **22.2** does not apply. (WRC-03)

5.422 Additional allocation: in Saudi Arabia, Armenia, Azerbaijan, Bahrain, Belarus, Brunei Darussalam, Congo (Rep. of the), Côte d'Ivoire, Cuba, Djibouti, Egypt, the United Arab Emirates, Eritrea, Ethiopia, Gabon, Georgia, Guinea, Guinea-Bissau, Iran (Islamic Republic of), Iraq, Israel, Jordan, Kuwait, Lebanon, Mauritania, Mongolia, Montenegro, Nigeria, Oman, Pakistan, the Philippines, Qatar, Syrian Arab Republic, Kyrgyzstan, the Dem. Rep. of the Congo, Romania, Somalia, Tajikistan, Tunisia, Turkmenistan, Ukraine and Yemen, the band 2 690-2 700 MHz is also allocated to the fixed and mobile, except aeronautical mobile, services on a primary basis. Such use is limited to equipment in operation by 1 January 1985. (WRC-12)

5.423 In the band 2 700-2 900 MHz, ground-based radars used for meteorological purposes are authorized to operate on a basis of equality with stations of the aeronautical radionavigation service.

5.424A In the band 2 900-3 100 MHz, stations in the radiolocation service shall not cause harmful interference to, nor claim protection from, radar systems in the radionavigation service. (WRC-03)

5.425 In the band 2 900-3 100 MHz, the use of the shipborne interrogator-transponder (SIT) system shall be confined to the sub-band 2 930 -2 950 MHz.

5.426 The use of the band 2 900-3 100 MHz by the aeronautical radionavigation service is limited to ground-based radars.

5.427 In the bands 2 900-3 100 MHz and 9 300-9 500 MHz, the response from radar transponders shall not be capable of being confused with the response from radar beacons (racons) and shall not cause interference to ship or aeronautical radars in the radionavigation service, having regard, however, to No. **4.9**.

.((((((((

5.429 Additional allocation: in Saudi Arabia, Bahrain, Bagladesh, Benin, Brunei Darussalam, Cambodia, Cameroon, China, Congo (Rep. of the), Korea (Rep. of the), Côte d'Ivoire, Djibouti, Egypt, the United Arab Emirates, India, Indonesia, Iran (Islamic Republic of), Iraq, Japan, Jordan, Kenya, Kuwait, Lao P.D.R, Lebanon, Libya, Malaysia, Mongolia, Myanmar, New Zealand, Oman, Uganda, Pakistan, Palestine*, Qatar, the Syrian Arab Republic, the Dem. Rep. of the Congo, the Dem Rep People's Rep of Korea, Singapore, Somalia, Sudan, Thailand, Viet Nam, and Yemen, the frequency band, 3 300-3 400 MHz is allocated to the fixed and mobile services on a primary basis. Mongolia, New Zealand and the countries bordering the Mediterranean shall not claim protection for their fixed and mobile services from the radiolocation service. (WRC-23)

5.429B In the following countries of Region 1 south of 30° parallel north: Angola, Benin, Botswana, Burkina Faso, Burundi, Cameroon, Congo (Rep. of the), Côte d'Ivoire, Egypt, Eswatini, Ghana, Guinea, Guinea-Bissau, Kenya, Lesotho, Liberia, Malawi, Mauritania, Mozambique, Namibia, Niger, Nigeria, Uganda, the Dem. Rep. of the Congo, Rwanda, Sudan, South Sudan, South Africa, Tanzania, Chad, Togo, Zambia and Zimbabwe, the frequency band 3 300-3 400 MHz is identified for the implementation of International Mobile Telecommunications (IMT). The use of this frequency band shall be in accordance with Resolution **223 (Rev.WRC-19)**. The use of the frequency band 3 300-3 400 MHz by IMT stations in the mobile service shall not cause harmful interference to, or claim protection from, systems in the radiolocation service, and administrations wishing to implement IMT shall obtain the agreement of neighbouring countries to protect operations within the radiolocation service. This identification does not preclude the use of this frequency band by any application of the services to which it is allocated and does not establish priority in the Radio Regulations. (WRC-19)

5.430A The allocation of the frequency band 3 400-3 600 MHz to the mobile, except aeronautical mobile, service is subject to agreement obtained under No. **9.21**. This frequency band is identified for International Mobile Telecommunications (IMT). This identification does not preclude the use of this frequency band by any application of the services to which it is allocated and does not establish priority in the Radio Regulations. The provisions of Nos. **9.17** and **9.18** shall also apply in the coordination phase. Before an administration brings into use a (base or mobile) station of the mobile service in this frequency band, it shall ensure that the power flux-density (pfd) produced at 3 m above ground does not exceed -154.5 dB(W/(m² · 4 kHz)) for more than 20% of time at the border of the territory of any other administration. This limit may be exceeded on the territory of any country whose administration has so agreed. In order to ensure that the pfd limit at the border of the territory of any other administration is met, the calculations and verification and the administration responsible for the earth station) and with the assistance of the Bureau if so requested. In case of disagreement, calculation and verification of the pfd shall be made by the Bureau, taking into account the information referred to above. Stations of the mobile service in the frequency band 3 400-3 600 MHz shall not claim more protection from space stations than that provided in Table **21-4** of the Radio Regulations (Edition of 2004). (WRC-15)

5.434A The use of the frequency band 3 600-3 800 MHz by the mobile, except aeronautical mobile, service on a primary basis in Region 1 is subject to agreement obtained under No. **9.21** if the power flux-density (pfd) limit below is exceeded. The provisions of Nos. 9.17 and 9.18 shall also apply in the coordination phase. Before an administration in Region 1 brings into use a station in the mobile service in the frequency band 3 600-3 800 MHz, for the protection of stations in the fixed and fixed-satellite services, it shall ensure that the pfd produced at 3 m above ground does not exceed $-154.5 \text{ dB}(W/(m2 \ \Box 4 \text{ kHz}))$ for more than 20% of the time at the border of the territory of any other administration. Stations in the mobile service operating in the frequency band 3 600-3 800 MHz shall not claim more protection from space stations than that provided in Table 21-4 of the Radio Regulations. (WRC-23)

5.436 Use of the frequency band 4 200-4 400 MHz by stations in the aeronautical mobile (R) service is reserved exclusively for wireless avionics intracommunication systems that operate in accordance with recognized international aeronautical standards. Such use shall be in accordance with Resolution **424** (Rev. WRC-23). (WRC-23)

5.437 Passive sensing in the Earth exploration-satellite and space research services may be authorized in the frequency band 4 200-4 400 MHz on a secondary basis. (WRC-15)

5.438 Use of the frequency band 4 200-4 400 MHz by the aeronautical radionavigation service is reserved exclusively for radio altimeters installed on board aircraft and for the associated transponders on the ground. (WRC-15)

5.440 The standard frequency and time signal-satellite service may be authorized to use the frequency 4 202 MHz for space-to-Earth transmissions and the frequency 6 427 MHz for Earth-to-space transmissions. Such transmissions shall be confined within the limits of \pm 2 MHz of these frequencies, subject to agreement obtained under No. **9.21**.

5.441 The use of the bands 4 500-4 800 MHz (space-to-Earth), 6 725-7 025 MHz (Earth-to-space) by the fixed-satellite service shall be in accordance with the provisions of Appendix **30B**. The use of the bands 10.7-10.95 GHz (space-to-Earth), 11.2-11.45 GHz (space-to-Earth) and 12.75-13.25 GHz (Earth-to-space) by geostationary-satellite systems in the fixed-satellite service shall be in accordance with the provisions of Appendix **30B**. The use of the bands 10.7-10.95 GHz (space-to-Earth), 11.2-11.45 GHz (space-to-Earth) and 12.75-13.25 GHz (Earth-to-space) by a non-geostationary-satellite system in the fixed-satellite service is subject to application of the provisions of No. **9.12** for coordination with other non-geostationary-satellite systems in the fixed-satellite service operating in accordance with the Radio Regulations, irrespective of the dates of receipt by the Bureau of the complete coordination or notification information, as appropriate, for the non-geostationary-satellite service in the fixed-satellite service and of the complete coordination or notification information, as appropriate, for the geostationary-satellite networks, and No. **5.43A** does not apply. Non-geostationary-satellite systems in the fixed-satellite service in the above bands shall be operated in such a way that any unacceptable interference that may occur during their operation shall be rapidly eliminated. (WRC-2000)

5.442 In the frequency bands 4 825-4 835 MHz and 4 950-4 990 MHz, the allocation to the mobile service is restricted to the mobile, except aeronautical mobile, service. In Region 2 (except Brazil, Cuba, Guatemala, Mexico, Paraguay, Uruguay and Venezuela), and in Australia, the frequency band 4 825-4 835 MHz is also allocated to the aeronautical mobile service, limited to aeronautical mobile telemetry for flight testing by aircraft stations. Such use shall be in accordance with Resolution **416 (WRC-07)** and shall not cause harmful interference to the fixed service. (WRC-15)

5.443AA In the frequency bands 5 000-5 030 MHz and 5 091-5 150 MHz, the aeronautical mobile-satellite (R) service is subject to agreement obtained under No. **9.21**. The use of these bands by the aeronautical mobile-satellite (R) service is limited to internationally standardized aeronautical systems. (WRC-12)

5.443B In order not to cause harmful interference to the microwave landing system operating above 5 030 MHz, the aggregate power flux-density produced at the Earth's surface in the frequency band 5 030-5 150 MHz by all the space stations within any radionavigation-satellite service system (space-to-Earth) operating in

((((((((

the frequency band 5 010-5 030 MHz shall not exceed -124.5 dB(W/m²) in a 150 kHz band. In order not to cause harmful interference to the radio astronomy service in the frequency band 4 990-5 000 MHz, radionavigation-satellite service systems operating in the frequency band 5 010-5 030 MHz shall comply with the limits in the frequency band 4 990-5 000 MHz defined in Resolution **741 (Rev.WRC-15)**. (WRC-15)

5.443C The use of the frequency band 5 030-5 091 MHz by the aeronautical mobile (R) service is limited to internationally standardized aeronautical systems. Unwanted emissions from the aeronautical mobile (R) service in the frequency band 5 030-5 091 MHz shall be limited to protect RNSS system downlinks in the adjacent 5 010-5 030 MHz band. Until such time that an appropriate value is established in a relevant ITU-R Recommendation, the e.i.r.p. density limit of -75 dBW/MHz in the frequency band 5 010-5 030 MHz for any AM(R)S station unwanted emission should be used. (WRC-12)

5.443D In the frequency band 5 030-5 091 MHz, the aeronautical mobile-satellite (R) service is subject to coordination under No. **9.11A**. The use of this frequency band by the aeronautical mobile-satellite (R) service is limited to internationally standardized aeronautical systems. (WRC-12)

5.444 The frequency band 5 030-5 150 MHz is to be used for the operation of the international standard system (microwave landing system) for precision approach and landing. In the frequency band 5 030-5 091 MHz, the requirements of this system shall have priority over other uses of this frequency band. For the use of the frequency band 5 091-5 150 MHz, No. **5.444A** and Resolution **114 (Rev.WRC-15)** apply. (WRC-15)

5.444A The use of the allocation to the fixed-satellite service (Earth-to-space) in the frequency band 5 091-5 150 MHz is limited to feeder links of non-geostationary satellite systems in the mobile-satellite service and is subject to coordination under No. 9.11A. The use of the frequency band 5 091-5 150 MHz by feeder links of non-geostationary satellite systems in the mobile-satellite service shall be subject to application of Resolution 114 (Rev.WRC-15). Moreover, to ensure that the aeronautical radionavigation service is protected from harmful interference, coordination is required for feeder-link earth stations of the non-geostationary satellite systems in the mobile-satellite service which are separated by less than 450 km from the territory of an administration operating ground stations in the aeronautical radionavigation service. (WRC-15)

5.444B The use of the frequency band 5 091-5 150 MHz by the aeronautical mobile service is limited to:

- systems operating in the aeronautical mobile (R) service and in accordance with international aeronautical standards, limited to surface applications at airports. Such use shall be in accordance with Resolution 748 (Rev.WRC-15);
- aeronautical telemetry transmissions from aircraft stations (see No. **1.83**) in accordance with Resolution **418 (Rev.WRC-15)**. (WRC-15)

5.446 Additional allocation: in the countries listed in No. **5.369**, the frequency band 5 150-5 216 MHz is also allocated to the radiodetermination-satellite service (space-to-Earth) on a primary basis, subject to agreement obtained under No. **9.21**. In Region 2 (except in Mexico), the frequency band is also allocated to the radiodetermination-satellite service (space-to-Earth) on a primary basis. In Regions 1 and 3, except those countries listed in No. **5.369** and Bangladesh, the frequency band is also allocated to the radiodetermination-satellite service (space-to-Earth) on a secondary basis. The use by the radiodetermination-satellite service is limited to feeder links in conjunction with the radiodetermination-satellite service operating in the frequency bands 1 610-1 626.5 MHz and/or 2 483.5-2 500 MHz. The total power flux-density at the Earth's surface shall in no case exceed $-159 \text{ dB}(W/m^2)$ in any 4 kHz band for all angles of arrival. (WRC-15)

5.446A The use of the frequency bands 5 150-5 350 MHz and 5 470-5 725 MHz by the stations in the mobile, except aeronautical mobile, service shall be in accordance with Resolution **229 (Rev.WRC-23)**. (WRC-23)

5.446B In the band 5 150-5 250 MHz, stations in the mobile service shall not claim protection from earth stations in the fixed-satellite service. No. **5.43A** does not apply to the mobile service with respect to fixed-satellite service earth stations. (WRC-03)

5.446C Additional allocation: in Region 1 (except in Algeria, Saudi Arabia, Bahrain, Egypt, United Arab Emirates, Iraq, Jordan, Kuwait, Lebanon, Morocco, Oman, Qatar, Syrian Arab Republic, Sudan, South Sudan and Tunisia), the frequency band 5 150-5 250 MHz is also allocated to the aeronautical mobile service on a primary basis, limited to aeronautical telemetry transmissions from aircraft stations (see No. **1.83**), in accordance with Resolution **418 (Rev.WRC-19)**. These stations shall not claim protection from other stations operating in accordance with Article **5**. No. **5.43A** does not apply. (WRC-19)

5.447A The allocation to the fixed-satellite service (Earth-to-space) is limited to feeder links of non-geostationary-satellite systems in the mobile-satellite service and is subject to coordination under No. **9.11A**.

5.447B Additional allocation: the band 5 150-5 216 MHz is also allocated to the fixed-satellite service (space-to-Earth) on a primary basis. This allocation is limited to feeder links of non-geostationary-satellite systems in the mobile-satellite service and is subject to provisions of No. **9.11A**. The power flux-density at the Earth's surface produced by space stations of the fixed-satellite service operating in the space-to-Earth direction in the band 5 150-5 216 MHz shall in no case exceed -164 dB(W/m²) in any 4 kHz band for all angles of arrival.

5.447C Administrations responsible for fixed-satellite service networks in the band 5 150-5 250 MHz operated under Nos. **5.447A** and **5.447B** shall coordinate on an equal basis in accordance with No. **9.11A** with administrations responsible for non-geostationary-satellite networks operated under No. **5.446** and brought into use prior to 17 November 1995. Satellite networks operated under No. **5.446** brought into use after 17 November 1995 shall not claim protection from, and shall not cause harmful interference to, stations of the fixed-satellite service operated under Nos. **5.447B**.

5.447D The allocation of the band 5 250-5 255 MHz to the space research service on a primary basis is limited to active spaceborne sensors. Other uses of the band by the space research service are on a secondary basis. (WRC-97)

5.447F In the frequency band 5 250-5 350 MHz, stations in the mobile service shall not claim protection from the radiolocation service, the Earth exploration-satellite service (active) and the space research service (active). The radiolocation service, the Earth exploration-satellite service (active) and the space research service (active) shall not impose more stringent conditions upon the mobile service than those stipulated in Resolution **229 (Rev.WRC-23)**. (WRC-23)

5.448A The Earth exploration-satellite (active) and space research (active) services in the frequency band 5 250-5 350 MHz shall not claim protection from the radiolocation service. No. **5.43A** does not apply. (WRC-03)

((((((((

5.448B The Earth exploration-satellite service (active) operating in the band 5 350-5 570 MHz and space research service (active) operating in the band 5 460-5 570 MHz shall not cause harmful interference to the aeronautical radionavigation service in the band 5 350-5 460 MHz, the radionavigation service in the band 5 460-5 470 MHz and the maritime radionavigation service in the band 5 470-5 570 MHz. (WRC-03)

5.448C The space research service (active) operating in the band 5 350-5 460 MHz shall not cause harmful interference to nor claim protection from other services to which this band is allocated. (WRC-03)

5.448D In the frequency band 5 350-5 470 MHz, stations in the radiolocation service shall not cause harmful interference to, nor claim protection from, radar systems in the aeronautical radionavigation service operating in accordance with No. **5.449**. (WRC-03)

5.449 The use of the band 5 350-5 470 MHz by the aeronautical radionavigation service is limited to airborne radars and associated airborne beacons.

5.450A In the frequency band 5 470-5 725 MHz, stations in the mobile service shall not claim protection from radiodetermination services.-The radiodetermination services shall not impose more stringent conditions upon the mobile service than those stipulated in Resolution **229 (Rev.WRC-23)**. (WRC-23)

5.450B In the frequency band 5 470-5 650 MHz, stations in the radiolocation service, except ground-based radars used for meteorological purposes in the band 5 600-5 650 MHz, shall not cause harmful interference to, nor claim protection from, radar systems in the maritime radionavigation service. (WRC-03)

5.452 Between 5 600 MHz and 5 650 MHz, ground-based radars used for meteorological purposes are authorized to operate on a basis of equality with stations of the maritime radionavigation service.

5.457A In the frequency bands 5 925-6 425 MHz and 14-14.5 GHz, earth stations located on board vessels may communicate with space stations of the fixed-satellite service. Such use shall be in accordance with Resolution **902** (**Rev. WRC-23**). In the frequency band 5 925-6 425 MHz, earth stations located on board vessels and communicating with space stations of the fixed-satellite service may employ transmit antennas with minimum diameter of 1.2 m and operate without prior agreement of any administration if located at least 330 km away from the low-water mark as officially recognized by the coastal State. All other provisions of Resolution **902** (**Rev. WRC-23**)

5.457B In the frequency bands 5 925-6 425 MHz and 14-14.5 GHz, earth stations located on board vessels may operate with the characteristics and under the conditions contained in Resolution **902 (Rev.WRC-23)** in Algeria, Saudi Arabia, Bahrain, Comoros, Djibouti, Egypt, United Arab Emirates, Jordan, Kuwait, Libya, Morocco, Mauritania, Oman, Qatar, the Syrian Arab Republic, Sudan, Tunisia and Yemen, in the maritime mobile-satellite service on a secondary basis. Such use shall be in accordance with Resolution **902 (Rev.WRC-23)**. (WRC-23)

5.457E The frequency bands 6 425-7 125 MHz in Region 1 and 7 025-7 125 MHz in Region 3 are identified for use by administrations wishing to implement the terrestrial component of International Mobile Telecommunications (IMT). This identification does not preclude the use of these frequency bands by any application of the services to which they are allocated and does not establish priority in the Radio Regulations. Resolution **220** (WRC-23) applies. The frequency bands are also used for the implementation of wireless access systems (WAS), including radio local area networks (RLANs). (WRC-23)

5.458 In the band 6 425-7 075 MHz, passive microwave sensor measurements are carried out over the oceans. In the band 7 075-7 250 MHz, passive microwave sensor measurements are carried out. Administrations should bear in mind the needs of the Earth exploration-satellite (passive) and space research (passive) services in their future planning of the bands 6 425-7 025 MHz and 7 075-7 250 MHz.

5.458A In making assignments in the band 6700-7075 MHz to space stations of the fixed-satellite service, administrations are urged to take all practicable steps to protect spectral line observations of the radio astronomy service in the band 6650-6675.2 MHz from harmful interference from unwanted emissions.

5.458B The space-to-Earth allocation to the fixed-satellite service in the band 6 700-7 075 MHz is limited to feeder links for non-geostationary satellite systems of the mobile-satellite service and is subject to coordination under No. **9.11A**. The use of the band 6 700-7 075 MHz (space-to-Earth) by feeder links for non-geostationary satellite systems in the mobile-satellite service is not subject to No. **22.2**.

5.460 No emissions from space research service (Earth-to-space) systems intended for deep space shall be effected in the frequency band 7 190-7 235 MHz. Geostationary satellites in the space research service operating in the frequency band 7 190-7 235 MHz shall not claim protection from existing and future stations of the fixed and mobile services and No. **5.43A** does not apply. (WRC-15)

5.460A The use of the frequency band 7 190-7 250 MHz (Earth-to-space) by the Earth exploration-satellite service shall be limited to tracking, telemetry and command for the operation of spacecraft. Space stations operating in the Earth exploration-satellite service (Earth-to-space) in the frequency band 7 190-7 250 MHz shall not claim protection from existing and future stations in the fixed and mobile services, and No. 5.43A does not apply. No. 9.17 applies. Additionally, to ensure protection of the existing and future deployment of fixed and mobile services, the location of earth stations supporting spacecraft in the Earth exploration-satellite service in non-geostationary orbits or geostationary orbit shall maintain a separation distance of at least 10 km and 50 km, respectively, from the respective border(s) of neighbouring countries, unless a shorter distance is otherwise agreed between the corresponding administrations. (WRC-15)

5.460B Space stations on the geostationary orbit operating in the Earth exploration-satellite service (Earth-to-space) in the frequency band 7 190-7 235 MHz shall not claim protection from existing and future stations of the space research service, and No. 5.43A does not apply. (WRC-15)

5.461 Additional allocation: the bands 7 250-7 375 MHz (space-to-Earth) and 7 900-8 025 MHz (Earth-to-space) are also allocated to the mobile-satellite service on a primary basis, subject to agreement obtained under No. **9.21**, with the exception that No. **9.21** shall not apply to the geostationary-satellite networks in the mobile-satellite service for which complete coordination information is received by the Bureau as of 1 January 2025 with respect to non-geostationary-satellite systems for which complete coordination information, according to the case, is received by the Bureau as of 1 January 2025. Non-geostationary-satellite systems for which complete coordination or notification information, according to the case, is received by the Bureau as of 1 January 2025 shall not cause unacceptable interference to and shall not claim protection from geostationary-satellite networks in the mobile-satellite service operating in accordance with these Regulations. No. **5.43A** does not apply. (WRC-23)

5.461A The use of the band 7 450-7 550 MHz by the meteorological-satellite service (space-to-Earth) is limited to geostationary-satellite systems. Non-geostationary meteorological-satellite systems in this band notified before 30 November 1997 may continue to operate on a primary basis until the end of their lifetime. (WRC-97)

5.461AC In the frequency band 7 375-7 750 MHz, non-geostationary-satellite systems operating in the fixed-satellite service for which complete coordination or notification information, according to the case, is received by the Bureau as of 1 January 2025 shall not cause unacceptable interference to and shall not claim protection from geostationary-satellite networks in the maritime mobile-satellite service operating in accordance with these Regulations. No. **5.43A** does not apply. (WRC-23)

5.461B The use of the band 7 750-7 900 MHz by the meteorological-satellite service (space-to-Earth) is limited to non-geostationary satellite systems. (WRC-12)

5.461AA The use of the frequency band 7 375-7 750 MHz by the maritime mobile-satellite service is limited to geostationary-satellite networks. (WRC-15)

5.461AB In the frequency band 7 375-7 750 MHz, earth stations in the maritime mobile-satellite service shall not claim protection from, nor constrain the use and development of, stations in the fixed and mobile, except aeronautical mobile, services. No. 5.43A does not apply. (WRC-15)

5.462A In Regions 1 and 3 (except for Japan), in the band 8 025-8 400 MHz, the Earth exploration-satellite service using geostationary satellites shall not produce a power flux-density in excess of the following values for angles of arrival (θ), without the consent of the affected administration:

-135 dB(W/m²) in a 1 MHz band for $0^{\circ} \le \theta < 5^{\circ}$

-135 + 0.5 (θ – 5) dB(W/m²) in a 1 MHz band for 5° $\leq \theta < 5^{\circ}$

-125 dB(W/m²) in a 1 MHz band for $25^{\circ} \le \theta \le 90^{\circ}$ (WRC-12)

5.463 Aircraft stations are not permitted to transmit in the band 8 025-8 400 MHz. (WRC-97)

5.465 In the space research service, the use of the band 8 400-8 450 MHz is limited to deep space.

5.469A In the band 8 550-8 650 MHz, stations in the Earth exploration-satellite service (active) and space research service (active) shall not cause harmful interference to, or constrain the use and development of, stations of the radiolocation service. (WRC-97)

5.470 The use of the band 8750-8850 MHz by the aeronautical radionavigation service is limited to airborne Doppler navigation aids on a centre frequency of 8800 MHz.

 $\mathcal{M}(\mathcal{M})$

5.472 In the bands 8 850-9 000 MHz and 9 200-9 225 MHz, the maritime radionavigation service is limited to shore-based radars.

5.474 In the band 9200-9500 MHz, search and rescue transponders (SART) may be used, having due regard to the appropriate ITU-R Recommendation (see also Article **31**).

5.474A The use of the frequency bands 9 200-9 300 MHz and 9 900-10 400 MHz by the Earth exploration-satellite service (active) is limited to systems requiring necessary bandwidth greater than 600 MHz that cannot be fully accommodated within the frequency band 9 300-9 900 MHz. Such uses subject to agreement to be obtained under No. 9.21 from Algeria, Saudi Arabia, Bahrain, Egypt, Indonesia, Iran (Islamic Republic of), Lebanon and Tunisia. An administration that has not replied under No. 9.52 is considered as not having agreed to the coordination request. In this case, the notifying administration of the satellite system operating in the Earth exploration-satellite service (active) may request the assistance of the Bureau under Sub-Section IID of Article 9. (WRC-15)

5.474B Stations operating in the Earth exploration-satellite (active) service shall comply with Recommendation ITU-R RS.2066-0. (WRC-15)

5.474C Stations operating in the Earth exploration-satellite (active) service shall comply with Recommendation ITU-R RS.2065-0. (WRC-15)

5.474D Stations in the Earth exploration-satellite service (active) shall not cause harmful interference to, or claim protection from, stations of the maritime radionavigation and radiolocation services in the frequency band 9 200-9 300 MHz, the radionavigation and radiolocation services in the frequency band 9 900-10 000 MHz and the radiolocation service in the frequency band 10.0-10.4 GHz. (WRC-15)

5.475 The use of the band 9300-9500 MHz by the aeronautical radionavigation service is limited to airborne weather radars and ground-based radars. In addition, ground-based radar beacons in the aeronautical radionavigation service are permitted in the band 9300-9320 MHz on condition that harmful interference is not caused to the maritime radionavigation service. (WRC-07)

5.475A The use of the band 9300-9500 MHz by the Earth exploration-satellite service (active) and the space research service (active) is limited to systems requiring necessary bandwidth greater than 300 MHz that cannot be fully accommodated within the 9500-9800 MHz band. (WRC-07)

5.475B In the band 9300-9500 MHz, stations operating in the radiolocation service shall not cause harmful interference to, nor claim protection from, radars operating in the radionavigation service in conformity with the Radio Regulations. Ground-based radars used for meteorological purposes have priority over other radiolocation uses. (WRC-07)

5.476A In the band 9300-9800 MHz, stations in the Earth exploration-satellite service (active) and space research service (active) shall not cause harmful interference to, nor claim protection from, stations of the radionavigation and radiolocation services. (WRC-07)

5.478A The use of the band 9800-9900 MHz by the Earth exploration-satellite service (active) and the space research service (active) is limited to systems requiring necessary bandwidth greater than 500 MHz that cannot be fully accommodated within the 9300-9800 MHz band. (WRC-07)

((((((((

5.478B In the band 9800-9900 MHz, stations in the Earth exploration-satellite service (active) and space research service (active) shall not cause harmful interference to, nor claim protection from stations of the fixed service to which this band is allocated on a secondary basis. (WRC-07)

5.479 The band 9975-10025 MHz is also allocated to the meteorological-satellite service on a secondary basis for use by weather radars.

5.482 In the band 10.6-10.68 GHz, the power delivered to the antenna of stations of the fixed and mobile, except aeronautical mobile, services shall not exceed -3 dBW. This limit may be exceeded, subject to agreement obtained under No. **9.21**. However, in Algeria, Saudi Arabia, Armenia, Azerbaijan, Bahrain, Bangladesh, Belarus, Egypt, United Arab Emirates, Georgia, India, Indonesia, Iran (Islamic Republic of), Iraq, Jordan, Libyan Arab Jamahiriya, Kazakhstan, Kuwait, Lebanon, Morocco, Mauritania, Moldova, Nigeria, Oman, Uzbekistan, Pakistan, Philippines, Qatar, Syrian Arab Republic, Kyrgyzstan, Singapore, Tajikistan, Tunisia, Turkmenistan and Viet Nam, this restriction on the fixed and mobile, except aeronautical mobile, service is not applicable. (WRC-07)

5.482A For sharing of the band 10.6-10.68 GHz between the Earth exploration-satellite (passive) service and the fixed and mobile, except aeronautical mobile, services, Resolution **751 (WRC-07)** applies. (WRC-07)

5.483 *Additional allocation:* in Saudi Arabia, Armenia, Azerbaijan, Bahrain, Belarus, China, Colombia, Korea (Rep. of), Costa Rica, Egypt, the United Arab Emirates, Georgia, Iran (Islamic Republic of), Iraq, Israel, Jordan, Kazakhstan, Kuwait, Lebanon, Mongolia, Qatar, Kyrgyzstan, the Dem. People's Rep. of Korea, Tajikistan, Turkmenistan and Yemen, the band 10.68-10.7 GHz is also allocated to the fixed and mobile, except aeronautical mobile, services on a primary basis. Such use is limited to equipment in operation by 1 January 1985. (WRC-12)

5.484 In Region 1, the use of the band 10.7-11.7 GHz by the fixed-satellite service (Earth-to-space) is limited to feeder links for the broadcasting-satellite service.

5.484A The use of the frequency bands 10.95-11.2 GHz (space-to-Earth), 11.45-11.7 GHz (space-to-Earth), 11.7-12.2 GHz (space-to-Earth) in Region 2, 12.2-12.75 GHz (space-to-Earth) in Region 3, 12.5-12.75 GHz (space-to-Earth) in Region 1, 13.75-14.5 GHz (Earth-to-space), 17.3-17.7 GHz (space-to-Earth) in Region 2, 17.8-18.6 GHz (space-to-Earth), 19.7-20.2 GHz (space-to-Earth), 27.5-28.6 GHz (Earth-to-space), 29.5-30 GHz (Earth-to-space) by a non-geostationary-satellite systems in the fixed-satellite service. Non-geostationary-satellite systems in the fixed-satellite service shall not claim protection from geostationary-satellite networks in the fixed-satellite service operating in accordance with the Radio Regulations, irrespective of the dates of receipt by the Bureau of the complete coordination or notification information, as appropriate, for the non-geostationary-satellite systems in the fixed-satellite service and of the complete coordination or notification information, as appropriate, for the non-geostationary-satellite service in the fixed-satellite service in the fixed-satellite service in the above bands shall be operated in such a way that any unacceptable interference that may occur during their operation shall be rapidly eliminated. In Region 2, No. **22.2** shall continue to apply in the frequency band 17.3-17.7 GHz. (WRC-23)

5.484B Resolution 155 (WRC-15) shall apply. (WRC-15)

5.487 In the band 11.7-12.5 GHz in Regions 1 and 3, the fixed, fixed-satellite, mobile, except aeronautical mobile, and broadcasting services, in accordance with their respective allocations, shall not cause harmful interference to, or claim protection from, broadcasting-satellite stations operating in accordance with the Regions 1 and 3 Plan in Appendix **30**. (WRC-03)

5.487A Additional allocation: in Region 1, the band 11.7-12.5 GHz, in Region 2, the band 12.2-12.7 GHz and, in Region 3, the band 11.7-12.2 GHz, are also allocated to the fixed-satellite service (space-to-Earth) on a primary basis, limited to non-geostationary systems and subject to application of the provisions of No. **9.12** for coordination with other non-geostationary-satellite systems in the fixed-satellite service. Non-geostationary-satellite systems in the fixed-satellite service operating in accordance with the Radio Regulations, irrespective of the dates of receipt by the Bureau of the complete coordination or notification information, as appropriate, for the non-geostationary-satellite systems in the fixed-satellite service and of the complete coordination or notification information, as appropriate, for the geostationary-satellite networks, and No. **5.43A** does not apply. Non-geostationary-satellite systems in the fixed-satellite service in the above bands shall be operated in such a way that any unacceptable interference that may occur during their operation shall be rapidly eliminated. (WRC-03)

5.492 Assignments to stations of the broadcasting-satellite service which are in conformity with the appropriate regional Plan or included in the Regions 1 and 3 List in Appendix **30** may also be used for transmissions in the fixed-satellite service (space-to-Earth), provided that such transmissions do not cause more interference, or require more protection from interference, than the broadcasting-satellite service transmissions operating in conformity with the Plan or the List, as appropriate. (WRC-2000)

5.496A The frequency band 12.75-13.25 GHz (Earth-to-space) may be used by earth stations in motion, limited to earth stations on aircraft and vessels, communicating with geostationary space stations in the fixed-satellite service. Resolution **121** (WRC-23) shall apply. (WRC-23)

5.497 The use of the band 13.25-13.4 GHz by the aeronautical radionavigation service is limited to Doppler navigation aids.

5.498A The Earth exploration-satellite (active) and space research (active) services operating in the band 13.25-13.4 GHz shall not cause harmful interference to, or constrain the use and development of, the aeronautical radionavigation service. (WRC-97)

5.499A The use of the frequency band 13.4-13.65 GHz by the fixed-satellite service (space-to-Earth) is limited to geostationary-satellite systems and is subject to agreement obtained under No. 9.21 with respect to satellite systems operating in the space research service (space-to-space) to relay data from space stations in the geostationary-satellite orbit to associated space stations in non-geostationary satellite orbits for which advance publication information has been received by the Bureau by 27 November 2015. (WRC-15)

5.499B Administrations shall not preclude the deployment and operation of transmitting earth stations in the standard frequency and time signal-satellite service (Earth-to-space) allocated on a secondary basis in the frequency band 13.4-13.65 GHz due to the primary allocation to FSS (space-to-Earth). (WRC-15)

5.499C The allocation of the frequency band 13.4-13.65 GHz to the space research service on a primary basis is limited to:

- satellite systems operating in the space research service (space-to-space) to relay data from space stations in the geostationary-satellite orbit to associated space stations in non-geostationary satellite orbits for which advance publication information has been received by the Bureau by 27 November 2015,
- active spaceborne sensors,
- satellite systems operating in the space research service (space-to-Earth) to relay data from space stations in the geostationary-satellite orbit to associated earth stations.

Other uses of the frequency band by the space research service are on a secondary basis. (WRC-15)

5.499D In the frequency band 13.4-13.65 GHz, satellite systems in the space research service (space-to-Earth) and/or the space research service (space-to-space) shall not cause harmful interference to, nor claim protection from, stations in the fixed, mobile, radiolocation and Earth exploration-satellite (active) services. (WRC-15)

5.499E In the frequency band 13.4-13.65 GHz, geostationary-satellite networks in the fixed-satellite service (space-to-Earth) shall not claim protection from space stations in the Earth exploration-satellite service (active) operating in accordance with these Regulations, and No. 5.43A does not apply. The provisions of No. 22.2 do not apply to the Earth exploration-satellite service (active) with respect to the fixed-satellite service (space-to-Earth) in this frequency band. (WRC-15)

5.500 *Additional allocation:* in Algeria, Saudi Arabia, Bahrain, Brunei Darussalam, Cameroon, Djibouti, Egypt, the United Arab Emirates, Gabon, Indonesia, Iran (Islamic Republic of), Iraq, Israel, Jordan, Kuwait, Lebanon, Madagascar, Malaysia, Mali, Morocco, Mauritania, Niger, Nigeria, Oman, Qatar, the Syrian Arab Republic, Singapore, Somalia, Sudan, South Sudan, Chad and Tunisia, the frequency band 13.4-14 GHz is also allocated to the fixed and mobile services on a primary basis. In Pakistan, the frequency band 13.4-13.75 GHz is also allocated to the fixed and mobile services on a primary basis. (WRC-23)

5.501A The allocation of the frequency band 13.65-13.75 GHz to the space research service on a primary basis is limited to active spaceborne sensors. Other uses of the frequency band by the space research service are on a secondary basis. (WRC-15)

5.501B In the band 13.4-13.75 GHz, the Earth exploration-satellite (active) and space research (active) services shall not cause harmful interference to, or constrain the use and development of, the radiolocation service. (WRC-97)

5.502 In the band 13.75-14 GHz, an earth station of a geostationary fixed-satellite service network shall have a minimum antenna diameter of 1.2 m and an earth station of a non-geostationary fixed-satellite service system shall have a minimum antenna diameter of 4.5 m. In addition, the e.i.r.p., averaged over one second, radiated by a station in the radiolocation or radionavigation services shall not exceed 59 dBW for elevation angles above 2° and 65 dBW at lower angles. Before an administration brings into use an earth station in a geostationary-satellite network in the fixed-satellite service in this band with an antenna size smaller than 4.5 m, it shall ensure that the power flux-density produced by this earth station does not exceed:

.(((((((

- -115 dB(W/(m² · 10 MHz)) for more than 1% of the time produced at 36 m above sea level at the low water mark, as officially recognized by the coastal State;
- -115 dB(W/(m² · 10 MHz)) for more than 1% of the time produced 3 m above ground at the border of the territory of an administration deploying or planning to deploy land mobile radars in this band, unless prior agreement has been obtained.

For earth stations within the fixed-satellite service having an antenna diameter greater than or equal to 4.5 m, the e.i.r.p. of any emission should be at least 68 dBW and should not exceed 85 dBW. (WRC-03)

5.503 In the band 13.75-14 GHz, geostationary space stations in the space research service for which information for advance publication has been received by the Bureau prior to 31 January 1992 shall operate on an equal basis with stations in the fixed-satellite service; after that date, new geostationary space stations in the space research service will operate on a secondary basis. Until those geostationary space stations in the space research service for which information for advance publication has been received by the Bureau prior to 31 January 1992 cease to operate in this band:

- in the band 13.77-13.78 GHz, the e.i.r.p. density of emissions from any earth station in the fixed-satellite service operating with a space station in geostationary-satellite orbit shall not exceed:
 - i) 4.7D + 28 dB(W/40 kHz), where D is the fixed-satellite service earth station antenna diameter (m) for antenna diameters equal to or greater than 1.2 m and less than 4.5 m;
 - ii) 49.2 + 20 log(*D*/4.5) dB(W/40 kHz), where *D* is the fixed-satellite service earth station antenna diameter (m) for antenna diameters equal to or greater than 4.5 m and less than 31.9 m;
 - iii) 66.2 dB(W/40 kHz) for any fixed-satellite service earth station for antenna diameters (m) equal to or greater than 31.9 m;
 - iv) 56.2 dB(W/4 kHz) for narrow-band (less than 40 kHz of necessary bandwidth) fixed-satellite service earth station emissions from any fixedsatellite service earth station having an antenna diameter of 4.5 m or greater;
- the e.i.r.p. density of emissions from any earth station in the fixed-satellite service operating with a space station in non-geostationary-satellite orbit shall not exceed 51 dBW in the 6 MHz band from 13.772 to 13.778 GHz.

Automatic power control may be used to increase the e.i.r.p. density in these frequency ranges to compensate for rain attenuation, to the extent that the power flux-density at the fixed-satellite service space station does not exceed the value resulting from use by an earth station of an e.i.r.p. meeting the above limits in clear-sky conditions. (WRC-03)

5.504 The use of the band 14-14.3 GHz by the radionavigation service shall be such as to provide sufficient protection to space stations of the fixed-satellite service.

5.504A In the band 14-14.5 GHz, aircraft earth stations in the secondary aeronautical mobile-satellite service may also communicate with space stations in the fixed-satellite service. The provisions of Nos. **5.29**, **5.30** and **5.31** apply. (WRC-03)

5.504B Aircraft earth stations operating in the aeronautical mobile-satellite service in the frequency band 14-14.5 GHz shall comply with the provisions of Annex 1, Part C of Recommendation ITU-R M.1643-0, with respect to any radio astronomy station performing observations in the 14.47-14.5 GHz frequency band located on the territory of Spain, France, India, Italy, the United Kingdom and South Africa. (WRC-15)

5.504C In the band frequency14-14.25 GHz, the power flux-density produced on the territory of the countries of Saudi Arabia, Bahrain, Botswana, Côte d'Ivoire, Egypt, Guinea, India, Iran (Islamic Republic of), Kuwait, Nigeria, Oman, the Syrian Arab Republic and Tunisia by any aircraft earth station in the aeronautical mobile-satellite service shall not exceed the limits given in Annex 1, Part B of Recommendation ITU-R M.1643-0, unless otherwise specifically agreed by the affected administration(s). The provisions of this footnote in no way derogate the obligations of the aeronautical mobile-satellite service to operate as a secondary service in accordance with No. **5.29**. (WRC-15)

5.506 The band 14-14.5 GHz may be used, within the fixed-satellite service (Earth-to-space), for feeder links for the broadcasting-satellite service, subject to coordination with other networks in the fixed-satellite service. Such use of feeder links is reserved for countries outside Europe.

5.506A In the band 14-14.5 GHz, ship earth stations with an e.i.r.p. greater than 21 dBW shall operate under the same conditions as earth stations located on board vessels, as provided in Resolution **902 (Rev. WRC-23)**. This footnote shall not apply to ship earth stations for which the complete Appendix **4** information has been received by the Bureau prior to 5 July 2003. (WRC-23)

5.506B Earth stations located on board vessels communicating with space stations in the fixed-satellite service may operate in the frequency band 14-14.5 GHz without the need for prior agreement from Cyprus and Malta, within the minimum distance given in Resolution **902 (Rev. WRC-23)** from these countries. (WRC-23)

5.508 *Additional allocation:* in Germany, Italy, Libya, North Macedonia and the United Kingdom, the frequency band 14.25-14.3 GHz is also allocated to the fixed service on a primary basis. (WRC-23)

5.508A In the frequency band 14.25-14.3 GHz, the power flux-density produced on the territory of the countries of Saudi Arabia, Bahrain, Botswana, China, Côte d'Ivoire, Egypt, Guinea, India, Iran (Islamic Republic of), Italy, Kuwait, Nigeria, Oman, the Syrian Arab Republic, the United Kingdom and Tunisia by any aircraft earth station in the aeronautical mobile-satellite service shall not exceed the limits given in Annex 1, Part B of Recommendation ITU-R M.1643-0, unless otherwise specifically agreed by the affected administration(s). The provisions of this footnote in no way derogate the obligations of the aeronautical mobile-satellite service to operate as a secondary service in accordance with No. **5.29**. (WRC-23)

5.509A In the frequency band 14.3-14.5 GHz, the power flux-density produced on the territory of the countries of Saudi Arabia, Bahrain, Botswana, Cameroon, China, Côte d'Ivoire, Egypt, Gabon, Guinea, India, Iran (Islamic Republic of), Italy, Kuwait, Morocco, Nigeria, Oman, the Syrian Arab Republic, the United Kingdom, Sri Lanka, Tunisia and Viet Nam by any aircraft earth station in the aeronautical mobile-satellite service shall not exceed the limits given in Annex 1, Part B of

((((((((

Recommendation ITU-R M.1643-0, unless otherwise specifically agreed by the affected administration(s). The provisions of this footnote in no way derogate the obligations of the aeronautical mobile-satellite service to operate as a secondary service in accordance with No. **5.29**. (WRC-23)

5.509B The use of the frequency bands 14.5-14.75 GHz in countries listed in Resolution 163 (WRC-15) and 14.5-14.8 GHz in countries listed in Resolution 164 (WRC-15) by the fixed-satellite service (Earth-to-space) not for feeder links for the broadcasting-satellite service is limited to geostationary-satellites. (WRC-15)

5.509C For the use of the frequency bands 14.5-14.75 GHz in countries listed in Resolution 163 (WRC-15) and 14.5-14.8 GHz in countries listed in Resolution 164 (WRC-15) by the fixed-satellite service (Earth-to-space) not for feeder links for the broadcasting-satellite service, the fixed-satellite service earth stations shall have a minimum antenna diameter of 6 m and a maximum power spectral density of -44.5 dBW/Hz at the input of the antenna. The earth stations shall be notified at known locations on land. (WRC-15)

5.509D Before an administration brings into use an earth station in the fixed-satellite service (Earth-to-space) not for feeder links for the broadcasting-satellite service in the frequency bands 14.5-14.75 GHz (in countries listed in Resolution 163 (WRC-15)) and 14.5-14.8 GHz (in countries listed in Resolution 164 (WRC-15)), it shall ensure that the power flux-density produced by this earth station does not exceed $-151.5 \text{ dB}(W/(m^2 \cdot 4 \text{ kHz}))$ produced at all altitudes from 0 m to 19 000 m above sea level at 22 km seaward from all coasts, defined as the low-water mark, as officially recognized by each coastal State. (WRC-15)

5.509E In the frequency bands 14.50-14.75 GHz in countries listed in Resolution 163 (WRC-15) and 14.50-14.8 GHz in countries listed in Resolution 164 (WRC-15), the location of earth stations in the fixed-satellite service (Earth-to-space) not for feeder links for the broadcasting-satellite service shall maintain a separation distance of at least 500 km from the border(s) of other countries unless shorter distances are explicitly agreed by those administrations. No. 9.17 does not apply. When applying this provision, administrations should consider the relevant parts of these Regulations and the latest relevant ITU-R Recommendations. (WRC-15)

5.509F In the frequency bands 14.50-14.75 GHz in countries listed in Resolution 163 (WRC-15) and 14.50-14.8 GHz in countries listed in Resolution 164 (WRC-15), earth stations in the fixed-satellite service (Earth-to- space) not for feeder links for the broadcasting-satellite service shall not constrain the future deployment of the fixed and mobile services. (WRC-15)

5.509G The frequency band 14.5-14.8 GHz is also allocated to the space research service on a primary basis. However, such use is limited to the satellite systems operating in the space research service (Earth-to-space) to relay data to space stations in the geostationary-satellite orbit from associated earth stations. Stations in the space research service shall not cause harmful interference to, or claim protection from, stations in the fixed and mobile services and in the fixed- satellite service limited to feeder links for the broadcasting-satellite service and associated space operations functions using the guardbands under Appendix 30A and feeder links for the broadcasting-satellite service in Region 2. Other uses of this frequency band by the space research service are on a secondary basis. (WRC-15)

5.510A The allocation of the frequency band 14.8-15.35 GHz to the space research service on a primary basis is limited to satellite systems operating in the space-to-space, space-to-Earth and Earth-to-space directions at distances from the Earth of less than 2 × 10 km in accordance with Resolution **678** (WRC-23). Other uses of the frequency band by the space research service are on a secondary basis. The use of the frequency band 14.8-15.35 GHz by the space research service

(space-to-Earth) (Earth-to-space) is on a secondary basis with respect to the terrestrial services in Algeria, Saudi Arabia, Bahrain, Korea (Rep. of), Egypt, the United Arab Emirates, the United States, India, Iraq, Japan, Kuwait, Libya, Morocco, Mauritania, Oman, Qatar, the Syrian Arab Republic, Tunisia and Yemen. (WRC-23)

5.511 *Additional allocation:* in Saudi Arabia, Bahrain, Cameroon, Egypt, the United Arab Emirates, Guinea, Iran (Islamic Republic of), Iraq, Israel, Kuwait, Lebanon, Oman, Pakistan, Qatar, the Syrian Arab Republic and Somalia, the band 15.35-15.4 GHz is also allocated to the fixed and mobile services on a secondary basis. (WRC-12)

5.510 Except for use in accordance with Resolution 163 (WRC-15) and Resolution 164 (WRC-15), the use of the frequency band 14.5-14.8 GHz by the fixed-satellite service (Earth-to-space) is limited to feeder links for the broadcasting-satellite service. This use is reserved for countries outside Europe. Uses other than feeder links for the broadcasting-satellite service are not authorized in Regions 1 and 2 in the frequency band 14.75-14.8 GHz. (WRC-15)

5.511A Use of the frequency band 15.43-15.63 GHz by the fixed-satellite service (Earth-to-space) is limited to feeder links of non-geostationary systems in the mobile-satellite service, subject to coordination under No. 9.11A. (WRC-15)

5.511C Stations operating in the aeronautical radionavigation service shall limit the effective e.i.r.p. in accordance with Recommendation ITU-R S.1340-0. The minimum coordination distance required to protect the aeronautical radionavigation stations (No. **4.10** applies) from harmful interference from feeder-link earth stations and the maximum e.i.r.p. transmitted towards the local horizontal plane by a feeder-link earth station shall be in accordance with Recommendation ITU-R S.1340-0. (WRC-15)

5.511E In the frequency band 15.4-15.7 GHz, stations operating in the radiolocation service shall not cause harmful interference to, or claim protection from, stations operating in the aeronautical radionavigation service. (WRC-12)

5.511F In order to protect the radio astronomy service in the frequency band 15.35-15.4 GHz, radiolocation stations operating in the frequency band 15.4-15.7 GHz shall not exceed the power flux-density level of $-156 \text{ dB}(W/m^2)$ in a 50 MHz bandwidth in the frequency band 15.35-15.4 GHz, at any radio astronomy observatory site for more than 2 per cent of the time. (WRC-12)

5.511G Stations in the aeronautical mobile (OR) service operating in the frequency band 15.41-15.7 GHz shall not cause harmful interference to the radio astronomy service operating in the frequency band 15.35-15.4 GHz. The aggregate power flux-density (pfd) received from stations in the aeronautical mobile (OR) service operating in the frequency band 15.41-15.7 GHz at any radio astronomy station operating in the frequency band 15.35-15.4 GHz at any radio astronomy station operating in the frequency band 15.35-15.4 GHz at any radio astronomy station operating in the frequency band 15.35-15.4 GHz shall be in compliance with the protection criteria provided in Recommendations ITU-R RA.769-2 and ITU-R RA.1513-2, unless specifically agreed by the affected administration(s). (WRC-23)

5.513A Spaceborne active sensors operating in the band 17.2-17.3 GHz shall not cause harmful interference to, or constrain the development of, the radiolocation and other services allocated on a primary basis. (WRC-97)

5.516 The use of the band 17.3-18.1 GHz by geostationary-satellite systems in the fixed-satellite service (Earth-to-space) is limited to feeder links for the broadcasting-satellite service. The use of the band 17.3-17.8 GHz in Region 2 by systems in the fixed-satellite service in the band 12.2-12.7 GHz, see Article **11**. The use of the bands 17.3-18.1 GHz (Earth-to-space) in Regions 1 and 3 and 17.8-18.1 GHz (Earth-to-space) in Region 2 by non-geostationary-satellite service is subject to application of the provisions of No. **9.12** for coordination with other non-geostationary-satellite service operating in accordance with the Radio Regulations, irrespective of the dates of receipt by the Bureau of the complete coordination or notification information, as appropriate, for the non-geostationary-satellite systems in the fixed-satellite service and of the complete coordination or notification information, as appropriate, for the non-geostationary-satellite service in the fixed-satellite service in the fixed-satellite service and of the complete coordination or notification information, as appropriate, for the non-geostationary-satellite service in the fixed-satellite service and of the complete coordination or notification information, as appropriate, for the away that any unacceptable interference that may occur during their operation shall be rapidly eliminated. (WRC-2000)

5.516A In the band 17.3-17.7 GHz, earth stations of the fixed-satellite service (space-to-Earth) in Region 1 shall not claim protection from the broadcasting-satellite service feeder-link earth stations operating under Appendix **30A**, nor put any limitations or restrictions on the locations of the broadcasting-satellite service feeder-link earth stations anywhere within the service area of the feeder link. (WRC-03)

5.516B The following bands are identified for use by high-density applications in the fixed-satellite service:

- 17.3-17.7 GHz (space-to-Earth) in Region 1,
- 18.3-19.3 GHz (space-to-Earth) in Region 2,
- 19.7-20.2 GHz (space-to-Earth) in all Regions,
- 39.5-40 GHz (space-to-Earth) in Region 1,
- 40-40.5 GHz (space-to-Earth) in all Regions,
- 40.5-42 GHz (space-to-Earth) in Region 2,
- 47.5-47.9 GHz (space-to-Earth) in Region 1,
- 48.2-48.54 GHz (space-to-Earth) in Region 1,
- 49.44-50.2 GHz (space-to-Earth) in Region 1,
- and

27.5-27.82 GHz	(Earth-to-space) in Region 1,
28.35-28.45 GHz	(Earth-to-space) in Region 2,
28.45-28.94 GHz	(Earth-to-space) in all Regions,
28.94-29.1 GHz	(Earth-to-space) in Region 2 and 3,
29.25-29.46 GHz	(Earth-to-space) in Region 2,
29.46-30 GHz	(Earth-to-space) in all Regions,
48.2-50.2 GHz	(Earth-to-space) in Region 2.

This identification does not preclude the use of these frequency bands by other fixed-satellite service applications or by other services to which these frequency bands are allocated on a co-primary basis and does not establish priority in these Radio Regulations among users of the frequency bands. Administrations should take this into account when considering regulatory provisions in relation to these frequency bands. See Resolution **143 (Rev.WRC-19)**. (WRC-19)

5.517A The operation of earth stations in motion communicating with geostationary fixed-satellite service space stations within the frequency bands 17.7-19.7 GHz (space-to-Earth) and 27.5-29.5 GHz (Earth-to-space) shall be subject to the application of Resolution **169 (WRC-19**). (WRC-19)

5.517B The operation of aeronautical and maritime earth stations in motion communicating with non-geostationary space stations in the fixed-satellite service in the frequency bands 17.7-18.6 GHz, 18.8-19.3 GHz and 19.7-20.2 GHz (space-to-Earth) and 27.5-29.1 GHz and 29.5-30 GHz (Earth-to-space) shall be subject to the application of Resolution **123 (WRC-23**). (WRC-23)

5.519 *Additional allocation:* the bands 18-18.3 GHz in Region 2 and 18.1-18.4 GHz in Regions 1 and 3 are also allocated to the meteorological-satellite service (space-to-Earth) on a primary basis. Their use is limited to geostationary satellites. (WRC-07)

5.520 The use of the band 18.1-18.4 GHz by the fixed-satellite service (Earth-to-space) is limited to feeder links of geostationary-satellite systems in the broadcasting-satellite service. (WRC-2000)

5.521A For use of the frequency bands 18.1-18.6 GHz, 18.8-20.2 GHz and 27.5-30 GHz, or parts thereof, by space stations in the inter-satellite service, Resolution **679** (WRC-23) shall apply. Such use is limited to space research, space operation and/or Earth exploration-satellite applications, and also transmissions of data originating from industrial and medical activities in space. When using these frequencies, administrations shall ensure that this inter-satellite service is used only for the aforementioned purposes and is not subject to coordination under No. **9.11A**. For use of the frequency bands 18.1-18.6 GHz, 18.8-20.2 GHz, 27.5-29.1 GHz and 29.5-30 GHz by space stations, the allocation is limited to inter-satellite links between non-geostationary satellites or between non-geostationary

.((((((

satellites and geostationary satellites. For use of the frequency band 29.1-29.5 GHz by space stations, the allocation is limited to inter-satellite links between nongeostationary satellites and geostationary satellites. No. **4.10** does not apply. (WRC-23)

5.522A The emissions of the fixed service and the fixed-satellite service in the band 18.6-18.8 GHz are limited to the values given in Nos. **21.5A** and **21.16.2**, respectively. (WRC-2000)

5.522B The use of the band 18.6-18.8 GHz by the fixed-satellite service is limited to geostationary systems and systems with an orbit of apogee greater than 20 000 km. (WRC-2000)

5.523A The use of the bands 18.8-19.3 GHz (space-to-Earth) and 28.6-29.1 GHz (Earth-to-space) by geostationary and non-geostationary fixed-satellite service networks is subject to the application of the provisions of No. **9.11A** and No. **22.2** does not apply. Administrations having geostationary-satellite networks under coordination prior to 18 November 1995 shall cooperate to the maximum extent possible to coordinate pursuant to No. **9.11A** with non-geostationary-satellite networks for which notification information has been received by the Bureau prior to that date, with a view to reaching results acceptable to all the parties concerned. Non-geostationary-satellite networks shall not cause unacceptable interference to geostationary fixed-satellite service networks for which complete Appendix **4** notification information is considered as having been received by the Bureau prior to 18 November 1995. (WRC-97)

5.523B The use of the band 19.3-19.6 GHz (Earth-to-space) by the fixed-satellite service is limited to feeder links for non-geostationary-satellite systems in the mobile-satellite service. Such use is subject to the application of the provisions of No. **9.11A**, and No. **22.2** does not apply.

5.523C No. **22.2** shall continue to apply in the bands 19.3-19.6 GHz and 29.1-29.4 GHz, between feeder links of non-geostationary mobile-satellite service networks and those fixed-satellite service networks for which complete Appendix **4** coordination information, or notification information, is considered as having been received by the Bureau prior to 18 November 1995. (WRC-97)

5.523D The use of the band 19.3-19.7 GHz (space-to-Earth) by geostationary fixed-satellite service systems and by feeder links for non-geostationary-satellite systems in the mobile-satellite service is subject to the application of the provisions of No. 9.11A, but not subject to the provisions of No. 22.2. The use of this band for other non-geostationary fixed-satellite service systems, or for the cases indicated in Nos. 5.523C and 5.523E, is not subject to the provisions of No. 9.11A and shall continue to be subject to Articles 9 (except No. 9.11A) and 11 procedures, and to the provisions of No. 22.2. (WRC-97)

5.523E No. **22.2** shall continue to apply in the bands 19.6-19.7 GHz and 29.4-29.5 GHz, between feeder links of non-geostationary mobile-satellite service networks and those fixed-satellite service networks for which complete Appendix **4** coordination information, or notification information, is considered as having been received by the Bureau by 21 November 1997. (WRC-97)

5.523DA In order to protect feeder links of non-geostationary networks in the mobile-satellite service in the frequency band 19.3-19.7 GHz, the power flux-density values produced at the surface of the Earth for all angles of arrival by a space station in the inter-satellite service operating in this band in accordance with Resolution **679** (WRC-23) shall not exceed -140 dB(W/m) in any 1 MHz within 150 km of any of the above feeder-link earth stations recorded in the Master International Frequency Register. (WRC-23)

5.524 Additional allocation: in Afghanistan, Algeria, Saudi Arabia, Bahrain, Brunei Darussalam, Cameroon, China, Congo (Rep. of the), Costa Rica, Djibouti, Egypt, the United Arab Emirates, Gabon, Guatemala, Guinea, India, Iran (Islamic Republic of), Iraq, Israel, Japan, Jordan, Kuwait, Lebanon, Malaysia, Mali, Morocco, Mauritania, Nepal, Nigeria, Oman, Pakistan, Palestine*, the Philippines, Qatar, the Syrian Arab Republic, the Dem. Rep. of the Congo, the Dem. People's Rep. of Korea, Singapore, Somalia, Sudan, South Sudan, Chad, Togo and Tunisia, the frequency band 19.7-21.2 GHz is also allocated to the fixed and mobile services on a primary basis. This additional use shall not impose any limitation on the power flux-density of space stations in the fixed-satellite service is on a primary basis in the latter frequency band. (WRC-23)

5.525 In order to facilitate interregional coordination between networks in the mobile-satellite and fixed-satellite services, carriers in the mobile-satellite service that are most susceptible to interference shall, to the extent practicable, be located in the higher parts of the bands 19.7-20.2 GHz and 29.5-30 GHz.

5.526 In the bands 19.7-20.2 GHz and 29.5-30 GHz in Region 2, and in the bands 20.1-20.2 GHz and 29.9-30 GHz in Regions 1 and 3, networks which are both in the fixed-satellite service and in the mobile-satellite service may include links between earth stations at specified or unspecified points or while in motion, through one or more satellites for point-to-point and point-to-multipoint communications.

5.527 In the bands 19.7-20.2 GHz and 29.5-30 GHz, the provisions of No. 4.10 do not apply with respect to the mobile-satellite service.

5.527A The operation of earth stations in motion communicating with the FSS is subject to Resolution 156 (Rev. WRC-23). (WRC-23)

5.528 The allocation to the mobile-satellite service is intended for use by networks which use narrow spot-beam antennas and other advanced technology at the space stations. Administrations operating systems in the mobile-satellite service in the band 19.7-20.1 GHz in Region 2 and in the band 20.1-20.2 GHz shall take all practicable steps to ensure the continued availability of these bands for administrations operating fixed and mobile systems in accordance with the provisions of No. **5.524**.

5.529A In the frequency bands 20.2-21.2 GHz and 30-31 GHz, non-geostationary-satellite systems for which complete coordination or notification information, according to the case, is received by the Bureau as of 1 January 2025 shall not cause unacceptable interference to and shall not claim protection from geostationary-satellite networks in the mobile-satellite service operating in accordance with these Regulations. No. **5.43A** does not apply. (WRC-23)

5.530A Unless otherwise agreed between the administrations concerned, any station in the fixed or mobile services of an administration shall not produce a power flux-density in excess of $-120.4 \text{ dB}(W/(m^2 \cdot MHz))$ at 3 m above the ground of any point of the territory of any other administration in Regions 1 and 3 for more than 20% of the time. In conducting the calculations, administrations should use the most recent version of Recommendation ITU-R P.452 (see also the most recent version of Recommendation ITU-R BO.1898). (WRC-15)

5.530B In the band 21.4-22 GHz, in order to facilitate the development of the broadcasting-satellite service, administrations in Regions 1 and 3 are encouraged not to deploy stations in the mobile service and are encouraged to limit the deployment of stations in the fixed service to point-to-point links. (WRC-12)

5.531A The use of the aeronautical mobile (OR) service in the frequency band 22-22.2 GHz is limited to non-safety applications. (WRC-23)

5.531B Aircraft stations in the aeronautical mobile (OR) service operating in the frequency band 22-22.2 GHz are subject to agreement obtained under No. **9.21** with respect to the fixed service and shall not cause harmful interference to, nor claim protection from, the fixed service. The following power flux-density values shall be used as a threshold for coordination under No. **9.21**:

−110 dB(W/(m2 · MHz))	for	$0^{\circ} \le \theta \le 12.6^{\circ}$
2.86 θ – 146 dB(W/(m2 · MHz))	for	12.6° < θ ≤ 15°
0.87 θ – 116 dB(W/(m2 · MHz))	for	$15^{\circ} < \theta \le 30^{\circ}$
0.067 θ – 92 dB(W/(m2 · MHz))	for	$30^{\circ} < \theta \le 90^{\circ}$

where θ is the angle of arrival of the incident wave above the horizontal plane, in degrees. This criterion should be applied at the border of the territory of another administration for any aircraft station located at an altitude of up to 15 km above the ground. In conducting the calculations, the most recent version of Recommendation ITU-R P.525 should be used. (WRC-23)

5.531C Stations in the aeronautical mobile (OR) service operating in the frequency band 22-22.2 GHz shall not cause harmful interference to the radio astronomy service operating in the frequency band 22.21-22.5 GHz. The aggregate power flux-density (pfd) received from these stations at any radio astronomy station operating in the frequency band 22.21-22.5 GHz shall be in compliance with the protection criteria provided in Recommendations ITU-R RA.769-2 and ITU-R RA.1513-2, unless specifically agreed by the affected administration(s). (WRC-23)

5.531D The use of the aeronautical mobile (OR) service in the frequency band 22-22.2 GHz outside national boundaries shall not cause harmful interference to, or claim protection from, services in other countries operating in accordance with the Table of Frequency Allocations. (WRC-23)

5.531F In order to protect stations of the Earth exploration-satellite service (passive) operating in the frequency band 22.21-22.5 GHz, the unwanted equivalent isotropically radiated power (e.i.r.p.) of stations operating in the aeronautical mobile (OR) service shall not exceed -23 dBW in any 100 MHz band in the frequency band 22.21-22.5 GHz. (WRC-23)

5.532A The location of earth stations in the space research service shall maintain a separation distance of at least 54 km from the respective border(s) of neighbouring countries to protect the existing and future deployment of fixed and mobile services unless a shorter distance is otherwise agreed between the corresponding administrations. Nos. **9.17** and **9.18** do not apply. (WRC-12)

5.532B Use of the band 24.65-25.25 GHz in Region 1 and the band 24.65-24.75 GHz in Region 3 by the fixed-satellite service (Earth-to-space) is limited to earth stations using a minimum antenna diameter of 4.5 m. (WRC-12)

5.532AB The frequency band 24.25-27.5 GHz is identified for use by administrations wishing to implement the terrestrial component of International Mobile Telecommunications (IMT). This identification does not preclude the use of this frequency band by any application of the services to which it is allocated and does not establish priority in the Radio Regulations. Resolution **242 (Rev. WRC-19)** applies. (WRC-23)

5.535A The use of the band 29.1-29.5 GHz (Earth-to-space) by the fixed-satellite service is limited to geostationary-satellite systems and feeder links to non-geostationary-satellite systems in the mobile-satellite service. Such use is subject to the application of the provisions of No. 9.11A, but not subject to the provisions of No. 22.2, except as indicated in Nos. 5.523C and 5.523E where such use is not subject to the provisions of No. 9.11A and shall continue to be subject to Articles 9 (except No. 9.11A) and 11 procedures, and to the provisions of No. 22.2. (WRC-97)

5.536 Use of the 25.25-27.5 GHz band by the inter-satellite service is limited to space research and Earth exploration-satellite applications, and also transmissions of data originating from industrial and medical activities in space.

5.536A Administrations operating earth stations in the Earth exploration-satellite service or the space research service shall not claim protection from stations in the fixed and mobile services operated by other administrations. In addition, earth stations in the Earth exploration-satellite service or in the space research service should be operated taking into account the most recent version of Recommendation ITU-R SA.1862. Resolution **242 (Rev. WRC-23)** applies (WRC-23)

5.536B In Algeria, Saudi Arabia, Austria, Bahrain, Belgium, Brazil, China, Korea (Rep. of), Denmark, Egypt, United Arab Emirates, Estonia, Finland, Hungary, India, Iran (Islamic Republic of), Iraq, Ireland, Israel, Italy, Jordan, Kenya, Kuwait, Lebanon, Libya, Lithuania, Moldova, Norway, Oman, Uganda, Pakistan, the Philippines, Poland, Portugal, Qatar, the Syrian Arab Republic, Türkiye, Dem. People's Rep. of Korea, Slovakia, the Czech Rep., Romania, the United Kingdom, Singapore, Slovenia, Somalia, Sudan, Sweden, Tanzania, Viet Nam and Zimbabwe, earth stations operating in the Earth exploration-satellite service in the frequency band 25.5-27 GHz shall not claim protection from, or constrain the use and deployment of, stations of the fixed and mobile services. Resolution 242 (Rev.WRC-23) applies. (WRC-23)

5.538 Additional allocation: the bands 27.500-27.501 GHz and 29.999-30.000 GHz are also allocated to the fixed-satellite service (space-to-Earth) on a primary basis for the beacon transmissions intended for up-link power control. Such space-to-Earth transmissions shall not exceed an equivalent isotropically radiated power (e.i.r.p.) of +10 dBW in the direction of adjacent satellites on the geostationary-satellite orbit. (WRC-07)

5.539 The band 27.5-30 GHz may be used by the fixed-satellite service (Earth-to-space) for the provision of feeder links for the broadcasting-satellite service.

5.540 *Additional allocation:* the band 27.501-29.999 GHz is also allocated to the fixed-satellite service (space-to-Earth) on a secondary basis for beacon transmissions intended for up-link power control.

.((((((((

5.541 In the band 28.5-30 GHz, the earth exploration-satellite service is limited to the transfer of data between stations and not to the primary collection of information by means of active or passive sensors.

5.541A Feeder links of non-geostationary networks in the mobile-satellite service and geostationary networks in the fixed-satellite service operating in the band 29.1-29.5 GHz (Earth-to-space) shall employ uplink adaptive power control or other methods of fade compensation, such that the earth station transmissions shall be conducted at the power level required to meet the desired link performance while reducing the level of mutual interference between both networks. These methods shall apply to networks for which Appendix **4** coordination information is considered as having been received by the Bureau after 17 May 1996 and until they are changed by a future competent world radiocommunication conference. Administrations submitting Appendix **4** information for coordination before this date are encouraged to utilize these techniques to the extent practicable. (WRC-2000)

5.543 The band 29.95-30 GHz may be used for space-to-space links in the Earth exploration-satellite service for telemetry, tracking, and control purposes, on a secondary basis.

5.543B The allocation to the fixed service in the frequency band 31-31.3 GHz is identified for worldwide use by high-altitude platform stations (HAPS). This identification does not preclude the use of this frequency band by other fixed-service applications or by other services to which this frequency band is allocated on a co-primary basis, and does not establish priority in the Radio Regulations. Such use of the fixed-service allocation by HAPS shall be in accordance with the provisions of Resolution **167 (Rev.WRC-23)**. (WRC-23)

5.544 In the band 31-31.3 GHz the power flux-density limits specified in Article 21, Table 21-4 shall apply to the space research service.

5.547 The frequency bands 31.8-33.4 GHz, 37-40 GHz, 40.5-43.5 GHz, 51.4-52.6 GHz, 55.78-59 GHz and 64-66 GHz are available for high-density applications in the fixed service. Administrations should take this into account when considering regulatory provisions in relation to these bands. Because of the potential deployment of high-density applications in the fixed-satellite service in the bands 39.5-40 GHz and 40.5-42 GHz (see No. **5.516B**), administrations should further take into account potential constraints to high-density applications in the fixed service, as appropriate. (WRC-23)

5.547A Administrations should take practical measures to minimize the potential interference between stations in the fixed service and airborne stations in the radionavigation service in the 31.8-33.4 GHz band, taking into account the operational needs of the airborne radar systems. (WRC-2000)

5.548 In designing systems for the inter-satellite service in the band 32.3-33 GHz, for the radionavigation service in the band 32-33 GHz, and for the space research service (deep space) in the band 31.8-32.3 GHz, administrations shall take all necessary measures to prevent harmful interference between these services, bearing in mind the safety aspects of the radionavigation service (see Recommendation **707 (Rev. WRC-23)**). (WRC-23)

5.549A In the band 35.5-36.0 GHz, the mean power flux-density at the Earth's surface, generated by any spaceborne sensor in the Earth exploration-satellite service (active) or space research service (active), for any angle greater than 0.8° from the beam centre shall not exceed -73.3 dB(W/m²) in this band. (WRC-03)

((((((((

5.550A For sharing of the band 36-37 GHz between the Earth exploration-satellite (passive) service and the fixed and mobile services, Resolution **752 (WRC-07)** shall apply. (WRC-07)

5.550B The frequency band 37-43.5 GHz, or portions thereof, is identified for use by administrations wishing to implement the terrestrial component of International Mobile Telecommunications (IMT). This identification does not preclude the use of this frequency band by any application of the services to which it is allocated and does not establish priority in the Radio Regulations. Because of the potential deployment of FSS earth stations within the frequency range 37.5-42.5 GHz and high-density applications in the fixed-satellite service in the frequency bands 39.5-40 GHz in Region 1, 40-40.5 GHz in all Regions and 40.5-42 GHz in Region 2 (see No. **5.516B**), administrations should further take into account potential constraints to IMT in these frequency bands, as appropriate. Resolution **243 (Rev. WRC-23)** applies. (WRC-23)

5.550C The use of the frequency bands 37.5-39.5 GHz (space-to-Earth), 39.5-42.5 GHz (space-to-Earth), 47.2-50.2 GHz (Earth-to-space) and 50.4-51.4 GHz (Earth-to-space) by a non-geostationary-satellite system in the fixed-satellite service is subject to the application of the provisions of No. **9.12** for coordination with other non-geostationary-satellite systems in the fixed-satellite service but not with non-geostationary-satellite systems in other services. Resolution **770 (WRC-19)** shall also apply, and No. **22.2** shall continue to apply. (WRC-19)

5.550CA Non-geostationary-satellite systems in the fixed-satellite service operating with an apogee altitude above 407 km and below 2 000 km in the frequency band 37.5-38 GHz shall not exceed an unwanted emission e.i.r.p. density of -21 dB(W/100 MHz) per space station for angles greater than 65.0° from nadir relative to the space station in the fixed-satellite service in the frequency band 36-37 GHz in order to protect the Earth exploration-satellite service (passive) operating in the latter frequency band. (WRC-23)

5.550D The allocation to the fixed service in the frequency band 38-39.5 GHz is identified for worldwide use by administrations wishing to implement high-altitude platform stations (HAPS). In the HAPS-to-ground direction, the HAPS ground station shall not claim protection from stations in the fixed, mobile and fixed-satellite services; and No. **5.43A** does not apply. This identification does not preclude the use of this frequency band by other fixed-service applications or by other services to which this frequency band is allocated on a co-primary basis and does not establish priority in the Radio Regulations. Furthermore, the development of the fixed-satellite, fixed and mobile services shall not be unduly constrained by HAPS. Such use of the fixed-service allocation by HAPS shall be in accordance with the provisions of Resolution **168 (Rev. WRC-23**). (WRC-23)

5.550E The use of the frequency bands 39.5-40 GHz and 40-40.5 GHz by non-geostationary-satellite systems in the mobile-satellite service (space-to-Earth) and by non-geostationary-satellite systems in the fixed-satellite service (space-to-Earth) is subject to the application of the provisions of No. **9.12** for coordination with other non-geostationary-satellite systems in the fixed-satellite and mobile-satellite services but not with non-geostationary-satellite systems in other services. No. **22.2** shall continue to apply for non-geostationary-satellite-systems. (WRC-19)

5.551H The equivalent power flux-density (epfd) produced in the frequency band 42.5-43.5 GHz by all space stations in any non-geostationary-satellite system in the fixed-satellite service (space-to-Earth), or in the broadcasting-satellite service operating in the frequency band 42-42.5 GHz, shall not exceed the following values at the site of any radio astronomy station for more than 2% of the time:

((((((((

-230 dB(W/m²) in 1 GHz and -246 dB(W/m²) in any 500 kHz of the frequency band 42.5-43.5 GHz at the site of any radio astronomy station registered as a single-dish telescope; and

-209 dB(W/m²) in any 500 kHz of the frequency band 42.5-43.5 GHz at the site of any radio astronomy station registered as a very long baseline interferometry station.

These epfd values shall be evaluated using the methodology given in Recommendation ITU-R S.1586-1 and the reference antenna pattern and the maximum gain of an antenna in the radio astronomy service given in Recommendation ITU-R RA.1631-0 and shall apply over the whole sky and for elevation angles higher than the minimum operating angle θ_{min} of the radiotelescope (for which a default value of 5° should be adopted in the absence of notified information).

These values shall apply at any radio astronomy station that either:

- was in operation prior to 5 July 2003 and has been notified to the Bureau before 4 January 2004; or
- was notified before the date of receipt of the complete Appendix 4 information for coordination or notification, as appropriate, for the space station to which the limits apply.

Other radio astronomy stations notified after these dates may seek an agreement with administrations that have authorized the space stations. In Region 2, Resolution **743 (WRC-03)** shall apply. The limits in this footnote may be exceeded at the site of a radio astronomy station of any country whose administration so agreed. (WRC-15)

5.5511 The power flux-density in the band 42.5-43.5 GHz produced by any geostationary space station in the fixed-satellite service (space-to-Earth), or the broadcasting-satellite service (space-to-Earth) operating in the 42-42.5 GHz band, shall not exceed the following values at the site of any radio astronomy station:

-137 dB(W/m²) in 1 GHz and -153 dB(W/m²) in any 500 kHz of the 42.5-43.5 GHz band at the site of any radio astronomy station registered as a singledish telescope; and

-116 dB(W/m²) in any 500 kHz of the 42.5-43.5 GHz band at the site of any radio astronomy station registered as a very long baseline interferometry station.

These values shall apply at the site of any radio astronomy station that either:

- was in operation prior to 5 July 2003 and has been notified to the Bureau before 4 January 2004; or

((((((

- was notified before the date of receipt of the complete Appendix 4 information for coordination or notification, as appropriate, for the space station to which the limits apply.

Other radio astronomy stations notified after these dates may seek an agreement with administrations that have authorized the space stations. In Region 2, Resolution **743 (WRC-03)** shall apply. The limits in this footnote may be exceeded at the site of a radio astronomy station of any country whose administration so agreed. (WRC-03)

5.552 The allocation of the spectrum for the fixed-satellite service in the bands 42.5-43.5 GHz and 47.2-50.2 GHz for Earth-to-space transmission is greater than that in the band 37.5-39.5 GHz for space-to-Earth transmission in order to accommodate feeder links to broadcasting satellites. Administrations are urged to take all practicable steps to reserve the band 47.2-49.2 GHz for feeder links for the broadcasting-satellite service operating in the band 40.5-42.5 GHz.

5.552A The allocation to the fixed service in the bands 47.2-47.5 GHz and 47.9-48.2 GHz is designated for use by high altitude platform stations. The use of the bands 47.2-47.5 GHz and 47.9-48.2 GHz is subject to the provisions of Resolution **122 (Rev.WRC-07)**. (WRC-07)

5.553 In the bands 43.5-47 GHz and 66-71 GHz, stations in the land mobile service may be operated subject to not causing harmful interference to the space radiocommunication services to which these bands are allocated (see No. **5.43**). (WRC-2000)

5.554 In the bands 43.5-47 GHz, 66-71 GHz, 95-100 GHz, 123-130 GHz, 191.8-200 GHz and 252-265 GHz, satellite links connecting land stations at specified fixed points are also authorized when used in conjunction with the mobile-satellite service or the radionavigation-satellite service. (WRC-2000)

5.554A The use of the bands 47.5-47.9 GHz, 48.2-48.54 GHz and 49.44-50.2 GHz by the fixed-satellite service (space-to-Earth) is limited to geostationary satellites. (WRC-03)

5.555 Additional allocation: the band 48.94-49.04 GHz is also allocated to the radio astronomy service on a primary basis. (WRC-2000)

5.555B The power flux-density in the band 48.94-49.04 GHz produced by any geostationary space station in the fixed-satellite service (space-to-Earth) operating in the bands 48.2-48.54 GHz and 49.44-50.2 GHz shall not exceed -151.8 dB(W/m²) in any 500 kHz band at the site of any radio astronomy station. (WRC-03)

5.555C The use of the frequency band 51.4-52.4 GHz by the fixed-satellite service (Earth-to-space) is limited to geostationary-satellite networks. The earth stations shall be limited to gateway earth stations with a minimum antenna diameter of 2.4 metres. (WRC-19)

5.556 In the bands 51.4-54.25 GHz, 58.2-59 GHz and 64-65 GHz, radio astronomy observations may be carried out under national arrangements. (WRC-2000)

5.556A Use of the bands 54.25-56.9 GHz, 57-58.2 GHz and 59-59.3 GHz by the inter-satellite service is limited to satellites in the geostationary-satellite orbit. The single-entry power flux-density at all altitudes from 0 km to 1 000 km above the Earth's surface produced by a station in the inter-satellite service, for all conditions and for all methods of modulation, shall not exceed -147 dB(W/($m^2 \cdot 100$ MHz)) for all angles of arrival. (WRC-97)

((((((

5.557A In the band 55.78-56.26 GHz, in order to protect stations in the Earth exploration-satellite service (passive), the maximum power density delivered by a transmitter to the antenna of a fixed service station is limited to -26 dB(W/MHz). (WRC-2000)

5.558 In the bands 55.78-58.2 GHz, 59-64 GHz, 66-71 GHz, 122.25-123 GHz, 130-134 GHz, 167-174.8 GHz and 191.8-200 GHz, stations in the aeronautical mobile service may be operated subject to not causing harmful interference to the inter-satellite service (see No. **5.43**). (WRC-2000)

5.558A Use of the band 56.9-57 GHz by inter-satellite systems is limited to links between satellites in geostationary-satellite orbit and to transmissions from non-geostationary satellites in high-Earth orbit to those in low-Earth orbit. For links between satellites in the geostationary-satellite orbit, the single entry power flux-density at all altitudes from 0 km to 1000 km above the Earth's surface, for all conditions and for all methods of modulation, shall not exceed $-147 \text{ dB}(W/(m^2 \cdot 100 \text{ MHz}))$ for all angles of arrival. (WRC-97)

5.559 In the band 59-64 GHz, airborne radars in the radiolocation service may be operated subject to not causing harmful interference to the inter-satellite service (see No. **5.43**). (WRC-2000)

5.559AA The frequency band 66-71 GHz is identified for use by administrations wishing to implement the terrestrial component of International Mobile Telecommunications (IMT). This identification does not preclude the use of this frequency band by any application of the services to which this frequency band is allocated and does not establish priority in the Radio Regulations. Resolution **241 (Rev. WRC-23)** applies. (WRC-23)

5.559B The use of the frequency band 77.5-78 GHz by the radiolocation service shall be limited to short-range radar for ground-based applications, including automotive radars. The technical characteristics of these radars are provided in the most recent version of Recommendation ITU-R M.2057. The provisions of No. 4.10 do not apply. (WRC-15)

5.560 In the band 78-79 GHz radars located on space stations may be operated on a primary basis in the Earth exploration-satellite service and in the space research service.

5.561 In the band 74-76 GHz, stations in the fixed, mobile and broadcasting services shall not cause harmful interference to stations of the fixed-satellite service or stations of the broadcasting-satellite service operating in accordance with the decisions of the appropriate frequency assignment planning conference for the broadcasting-satellite service. (WRC-2000)

5.561A The 81-81.5 GHz band is also allocated to the amateur and amateur-satellite services on a secondary basis. (WRC-2000)

5.562 The use of the band 94-94.1 GHz by the Earth exploration-satellite (active) and space research (active) services is limited to spaceborne cloud radars. (WRC-97)

((((((((

5.562A In the bands 94-94.1 GHz and 130-134 GHz, transmissions from space stations of the Earth exploration-satellite service (active) that are directed into the main beam of a radio astronomy antenna have the potential to damage some radio astronomy receivers. Space agencies operating the transmitters and the radio astronomy stations concerned should mutually plan their operations so as to avoid such occurrences to the maximum extent possible. (WRC-2000)

5.562B In the frequency bands 105-109.5 GHz, 111.8-114.25 GHz and 217-226 GHz, the use of this allocation is limited to space-based radio astronomy only. (WRC-19)

5.562C Use of the band 116-122.25 GHz by the inter-satellite service is limited to satellites in the geostationary-satellite orbit. The single-entry power flux-density produced by a station in the inter-satellite service, for all conditions and for all methods of modulation, at all altitudes from 0 km to 1 000 km above the Earth's surface and in the vicinity of all geostationary orbital positions occupied by passive sensors, shall not exceed -148 dB(W/($m^2 \cdot MHz$)) for all angles of arrival. (WRC-2000)

5.562E The allocation to the Earth exploration-satellite service (active) is limited to the band 133.5-134 GHz. (WRC-2000)

5.562H Use of the bands 174.8-182 GHz and 185-190 GHz by the inter-satellite service is limited to satellites in the geostationary-satellite orbit. The single-entry power flux-density produced by a station in the inter-satellite service, for all conditions and for all methods of modulation, at all altitudes from 0 to 1 000 km above the Earth's surface and in the vicinity of all geostationary orbital positions occupied by passive sensors, shall not exceed -144 dB(W/($m^2 \cdot MHz$)) for all angles of arrival. (WRC-2000)

5.563A In the bands 200-209 GHz, 235-238 GHz, 250-252 GHz and 265-275 GHz, ground-based passive atmospheric sensing is carried out to monitor atmospheric constituents. (WRC-2000)

5.563AA In the frequency band 235-238 GHz, stations in the Earth exploration-satellite service (passive) shall not claim protection from stations in the fixed and mobile services. (WRC-23)

5.563B The band 237.9-238 GHz is also allocated to the Earth exploration-satellite service (active) and the space research service (active) for spaceborne cloud radars only. (WRC-2000)

5.564A For the operation of fixed and land mobile service applications in frequency bands in the range 275-450 GHz:

The frequency bands 275-296 GHz, 306-313 GHz, 318-333 GHz and 356-450 GHz are identified for use by administrations for the implementation of land mobile and fixed service applications, where no specific conditions are necessary to protect Earth exploration-satellite service (passive) applications.

The frequency bands 296-306 GHz, 313-318 GHz and 333-356 GHz may only be used by fixed and land mobile service applications when specific conditions to ensure the protection of Earth exploration-satellite service (passive) applications are determined in accordance with Resolution **731 (Rev.WRC-23)**.

((((((((

In those portions of the frequency range 275-450 GHz where radio astronomy applications are used, specific conditions (e.g. minimum separation distances and/or avoidance angles) may be necessary to ensure protection of radio astronomy sites from land mobile and/or fixed service applications, on a case-by-case basis in accordance with Resolution **731 (Rev.WRC-23)**.

The use of the above-mentioned frequency bands by land mobile and fixed service applications does not preclude use by, and does not establish priority over, any other applications of radio services in the range of 275-450 GHz. (WRC-23)

5.565 The following frequency bands in the range 275-1 000 GHz are identified for use by administrations for passive service applications:

- radio astronomy service: 275-323 GHz, 327-371 GHz, 388-424 GHz, 426-442 GHz, 453-510 GHz, 623-711 GHz, 795-909 GHz and 926-945 GHz;
- Earth exploration-satellite service (passive) and space research service (passive): 275-286 GHz, 296-306 GHz, 313-356 GHz, 361-365 GHz, 369-392 GHz, 397-399 GHz, 409-411 GHz, 416-434 GHz, 439-467 GHz, 477-502 GHz, 523-527 GHz. 538-581 GHz, 611-630 GHz. 634-654 GHz. 657-692 GHz. 713-718 GHz. 729-733 GHz. 750-754 GHz. 771-776 GHz. 823-846 GHz. 850-854 GHz. 857-862 GHz, 866-882 GHz, 905-928 GHz. 951-956 GHz. 968-973 GHz and 985-990 GHz.

The use of the range 275-1 000 GHz by the passive services does not preclude use of this range by active services. Administrations wishing to make frequencies in the 275-1 000 GHz range available for active service applications are urged to take all practicable steps to protect these passive services from harmful interference until the date when the Table of Frequency Allocations is established in the above-mentioned 275-1 000 GHz frequency range.


All frequencies in the range 1 000-3 000 GHz may be used by both active and passive services. (WRC-12)

(((((

Annex 03: National Footnotes

Annex 03 | National Footnotes

- MLT01 The entire radio frequency spectrum may also be used by apparatus using ultra-wideband technology subject to the compliance with the conditions set out in MCA/D/22-4662.
- MLT02 Currently spectrum allocated to broadcasting services, with the exception of public broadcasting services, is assigned to the Broadcasting Authority in accordance with Article 18 of the Broadcasting Act (Cap.350). However, spectrum for the distribution of television and radio services in accordance with the Electronic Communications (Regulation) Act (Cap. 399) is assigned to the Malta Communications Authority.
- MLT03 Stations in the amateur service using the band 472 479 kHz shall not exceed a maximum equivalent isotropically radiated power (e.i.r.p.) of 1 Watt and shall not cause harmful interference to, or claim protection from, stations of the aeronautical radionavigation service.
- MLT04 The band 30 MHz 12.4 GHz may be used by Ground- and Wall- Probing Radar applications (GPR/WPR) imaging systems in accordance with ECC Dec (06)08.
- MLT05 The allocation of the band to the broadcasting service is limited to digital terrestrial broadcasting. The use of the band by analogue terrestrial television is no longer permitted.
- MLT06 The rights of use of the band 646 654 MHz (TV channel 43) is to be granted to providers of broadcast content services to pursue general interest objectives.
- MLT07 Wireless audio PMSE equipment is allowed to make use of that spectrum which is not used or earmarked for the use by terrestrial broadcasting services. The provisions contained in S.L.399.40 apply.



- MLT08 Individual rights of use of radio frequencies in the bands 694 790 MHz, 790 862 MHz, 880 915 MHz, 925 960 MHz, 1427 1517 MHz, 1452 1492 MHz, 1710 1785 MHz, 1805 1880 MHz, 1900 1980 MHz, 2010 2025 MHz, 2110 2170 MHz, 2500 2690 MHz, 3400 3800 MHz and 24.25 27.5 GHz may be transferred or leased in accordance with regulation 38 of S.L.399.48.
- MLT09 The bands 21.65 24.25 GHz and 24.25 26.65 GHz will cease to be available for automotive short-range radar equipment until the dates established in the Third Schedule of S.L.399.40.

The documents listed below can be sourced from the relevant organizations - see Annex 5 for the addresses.

National Legislation

Chapter 399	Electronic Communications (Regulation) Act
S.L.399.40	General Authorisations (Radiocommunications Apparatus) Regulation
S.L.399.42	Radiocommunications Apparatus Exemption Order
S.L.399.44	Authorisation of Frequency Use (Provision of 2GHz Mobile Satellite Services) Regulations
S.L.399.48	Electronic Communications Networks and Services (General) Regulations

MCA Decisions

MCA/10/44/D	The Future of the 900 MHz and 1800 MHz bands: MCA Decision on the Assignment Methodology and Licence Conditions
MCA/D/17-2868	The assignment process for the 1.5 GHz band (1452-1492 MHz) for terrestrial systems capable of providing electronic communications services in Malta
MCA/D/17-2971	Assignment process for additional spectrum for wireless broadband (800 MHz, 1.8 GHz and 2.5 GHz)
MCA/D/20-3934	The assignment process of radio spectrum in the sub-700 MHz band for digital terrestrial television services in Malta
MCA/D/21-4177	Assignment process for additional spectrum for wireless broadband services in the 700 MHz, 3.6 GHz and 26 GHz band
MCA/D/21-4460	The assignment process of radio spectrum in the VHF band for terrestrial digital audio broadcasting (T-DAB) services in Malta

MCA/D/22-4690	Rights of use of radio spectrum in the 2 GHz band for terrestrial systems capable of providing electronic communications services
MCA/D/22-4662	General authorisation for radiocommunications apparatus – Decision established pursuant to Article 30A of the Electronic Communications (Regulation) Act
European Legislation	
Directive 87/372/EEC (amended by Directive 2009/114/EC)	Council Directive 87/372/EEC of 25 June 1987 on the frequency bands to be reserved for the coordinated introduction of public pan- European cellular digital land-based mobile communications in the Community
Directive 91/287/EEC	Council Directive 91/287/EEC of 3 June 1991 on the frequency band to be designated for the coordinated introduction of digital European cordless telecommunications (DECT) into the Community
Decision 2004/545/EC	Commission Decision of 8 July 2004 on the harmonisation of the 79 GHz range for the use of automotive short-range radar equipment in the Community
Decision 2005/50/EC (amended by Decision (EU) 2017/2077)	Commission Decision of 17 January 2005 on the harmonisation of the 24 GHz range radio spectrum band for the time-limited use by automotive short-range radar equipment in the Community
Decision 2005/631/EC	Commission Decision of 29 August 2005 concerning essential requirements as referred to in Directive 1999/5/EC of the European Parliament and of the Council ensuring access of Cospas-Sarsat locator beacons to emergency services
Decision 2006/771/EC (amended by Decision 2008/432/EC, Decision 2009/381/EC, Decision 2010/368/EU, Decision 2011/829/EU, Decision	Commission Decision of 9 November 2006 on harmonisation of the radio spectrum for use by short-range devices

2013/752/EU, Decision (EU) 2017/1483, Decision (EU) 2019/1345 and Decision (EU) 2022/180)	
Directive 2009/114/EC	Directive 2009/114/EC of the European Parliament and of the Council of 16 September 2009 amending Council Directive 87/372/EEC on the frequency bands to be reserved for the coordinated introduction of public pan-European cellular digital land-based mobile communications in the Community
Decision 2007/98/EC	Commission Decision of 14 February 2007 on the harmonised use of radio spectrum in the 2 GHz frequency bands for the implementation of systems providing mobile satellite services
Decision 2008/294/EC (amended by Decision 2013/654/EU, Decision (EU) 2016/2317 and Decision (EU) 2022/2324)	Commission Decision of 7 April 2008 on harmonised conditions of spectrum use for the operation of mobile communication services on aircraft (MCA services) in the Community
Decision 2008/411/EC (amended by Decision 2014/276/EU and Decision (EU) 2019/235)	Commission Decision of 21 May 2008 on the harmonisation of the 3 400-3 800 MHz frequency band for terrestrial systems capable of providing electronic communications services in the Community
Decision 2008/432/EC	Commission Decision of 23 May 2008 amending Decision 2006/771/EC on harmonisation of the radio spectrum for use by short- range devices
Decision 2008/477/EC (<i>amended by</i> Decision (EU) 2020/636)	Commission Decision of 13 June 2008 on the harmonisation of the 2 500-2 690 MHz frequency band for terrestrial systems capable of providing electronic communications services in the Community
Decision 2009/381/EC	Commission Decision of 13 May 2009 amending Decision 2006/771/EC on harmonisation of the radio spectrum for use by short- range devices

Decision 2010/267/EU	Commission Decision of 6 May 2010 on harmonised technical conditions of use in the 790-862 MHz frequency band for terrestrial systems capable of providing electronic communications services in the European Union
Decision 2010/368/EU	Commission Decision of 30 June 2010 amending Decision 2006/771/EC on harmonisation of the radio spectrum for use by short- range devices
Decision 2011/829/EU	Commission Decision of 8 December 2011 amending Decision 2006/771/EC on harmonisation of the radio spectrum for use by short- range devices
Decision 2012/688/EU (amended by Decision (EU) 2020/667)	Commission Implementing Decision of 5 November 2012 on the harmonisation of the frequency bands 1 920-1 980 MHz and 2 110- 2 170 MHz for terrestrial systems capable of providing electronic communications services in the Union
Decision 243/2012/EU	Decision No 243/2012/EU of the European Parliament and of the Council of 14 March 2012 establishing a multiannual radio spectrum policy programme
Decision 2013/654/EU	Commission Implementing Decision of 12 November 2013 amending Commission Decision 2008/294/EC to include additional access technologies and frequency bands for mobile communications services on aircraft (MCA services)
Decision 2013/752/EU	Commission Implementing Decision of 11 December 2013 amending Decision 2006/771/EC on harmonisation of the radio spectrum for use by short-range devices and repealing Decision 2005/928/EU
Decision 2014/276/EU	Commission Implementing Decision of May 2014 on amending Decision 2008/411/EC on the harmonisation of the 3 400-3 800 MHz frequency band for terrestrial systems capable of providing electronic communications services in the Community
Decision 2014/641/EU	Commission Implementing Decision of 1 September 2014 on harmonised technical conditions of radio spectrum use by wireless audio programme making and special events in the Union

Decision (EU) 2015/750 (amended by Decision (EU) 2018/661)	Commission Implementing Decision (EU) 2015/750 of 8 May 2015 on the harmonisation of the 1 452-1 492 MHz frequency band for terrestrial systems capable of providing electronic communications services in the Union
Decision (EU) 2016/339	Commission Implementing Decision (EU) 2016/339 of 8 March 2016 on the harmonisation of the 2010-2025 MHz frequency band for portable or mobile wireless video links and cordless cameras used for programme making and special events
Decision (EU) 2016/2317	Commission Implementing Decision (EU) 2016/2317 of 16 December 2016 amending Decision 2008/294/EC and Implementing Decision 2013/654/EU, in order to simplify the operation of mobile communications on board aircraft (MCA services) in the Union
Decision (EU) 2016/687	Commission Implementing Decision (EU) 2016/687 of 28 April 2016 on the harmonisation of the 694-790 MHz frequency band for terrestrial systems capable of providing wireless broadband electronic communications services and for flexible national use in the Union
Decision (EU) 2017/899	Decision (EU) 2017/899 of the European Parliament and of the Council of 7 May 2017 on the use of the 470-790 MHz frequency band in the Union
Decision (EU) 2017/1483	Commission Implementing Decision (EU) 2017/1483 of 8 August 2017 amending Decision 2006/771/EC on harmonisation of the radio spectrum for use by short-range devices and repealing Decision 2006/804/EC
Decision (EU) 2017/2077	Commission Implementing Decision (EU) 2017/2077 of 10 November 2017 amending Decision 2005/50/EC on the harmonisation of the 24 GHz range radio spectrum band for the time-limited use by automotive short-range radar equipment in the Community
Decision (EU) 2018/661	Commission Implementing Decision (EU) 2018/661 of 26 April 2018 amending Implementing Decision (EU) 2015/750 on the harmonisation of the 1452-1492 MHz frequency band for terrestrial systems capable of providing electronic communications services in the Union as regards its extension in the harmonised 1427-1452 MHz and 1492-1517 MHz frequency bands
Decision (EU) 2018/1538 (amended by Decision (EU) 2022/172)	Commission Implementing Decision (EU) 2018/1538 of 11 October 2018 on the harmonisation of radio spectrum for use by short- range devices within the 874-876 and 915-921 MHz frequency bands

Decision (EU) 2019/235	Commission Implementing Decision (EU) 2019/235 of 24 January 2019 on amending Decision 2008/411/EC as regards an update of relevant technical conditions applicable to the 3 400-3 800 MHz frequency band
Decision (EU) 2019/784 (amended by Decision (EU) 2020/590)	Commission Implementing Decision (EU) 2019/784 of 14 May 2019 on the harmonisation of the 24.25-27.5 GHz frequency band for terrestrial systems capable of providing wireless broadband electronic communications services in the Union
Decision (EU) 2019/785 (amended by Decision (EU) 2024/1467)	Commission Implementing Decision (EU) 2019/785 of 14 May 2019 on the harmonisation of radio spectrum for equipment using ultra- wideband technology in the Union and repealing Decision 2007/131/EC
Decision (EU) 2019/1345	Commission Implementing Decision (EU) 2019/1345 of 2 August 2019 amending Decision 2006/771/EC updating harmonised technical conditions in the area of radio spectrum use for short-range devices
Decision (EU) 2020/590	Commission Implementing Decision (EU) 2020/590 of 24 April 2020 amending Decision (EU) 2019/784 as regards an update of relevant technical conditions applicable to the 24.25-27.5 GHz frequency band
Decision (EU) 2020/636	Commission Implementing Decision (EU) 2020/636 of 8 May 2020 amending Decision 2008/477/EC as regards an update of relevant technical conditions applicable to the 2 500-2 690 MHz frequency band
Decision (EU) 2020/667	Commission Implementing Decision (EU) 2020/667 of 6 May 2020 amending Decision 2012/688/EU as regards an update of relevant technical conditions applicable to the frequency bands 1 920-1 980 MHz and 2 110-2 170 MHz
Decision (EU) 2020/1426	Commission Implementing Decision (EU) 2020/1426 of 7 October 2020 on the harmonised use of radio spectrum in the 5 875- 5 935 MHz frequency band for safety-related applications of intelligent transport systems (ITS) and repealing Decision 2008/671/EC
Decision (EU) 2021/1067 (amended by Decision (EU) 2024/3157 as corrected)	Commission Implementing Decision (EU) 2021/1067 of 17 June 2021 on the harmonised use of radio spectrum in the 5945-6425MHz frequency band for the implementation of wireless access systems including radio local area networks (WAS/RLANs)

Decision (EU) 2022/172	Commission Implementing Decision (EU) 2022/172 of 7 February 2022 amending Implementing Decision (EU) 2018/1538 on the harmonisation of radio spectrum for use by short-range devices within the 874-876 and 915-921 MHz frequency bands
Decision (EU) 2022/173	Commission Implementing Decision (EU) 2022/173 of 7 February 2022 on the harmonisation of the 900 MHz and 1 800 MHz bands for terrestrial systems capable of providing electronic communications services in the Union and repealing Decision 2009/766/EC
Decision (EU) 2022/179 (amended by Decision (EU) 2022/2307)	Commission Implementing Decision (EU) 2022/179 of 8 February 2022 on the harmonised use of radio spectrum in the 5 GHz band for the implementation of wireless access systems including radio local area networks and repealing Decision 2005/513/EC
Decision (EU) 2022/180	Commission Implementing Decision (EU) 2022/180 of 8 February 2022 amending Decision 2006/771/EC as regards the update of harmonised technical conditions in the area of radio spectrum use for short-range devices
Decision (EU) 2022/2307	Commission Implementing Decision (EU) 2022/2307 of 23 November 2022 amending Implementing Decision (EU) 2022/179 as regards designating and making available the 5 150-5 250 MHz, 5 250-5 350 MHz and 5 470-5 725 MHz frequency bands in accordance with the technical conditions set out in the Annex
Decision (EU) 2022/2324	Commission Implementing Decision (EU) 2022/2324 of 23 November 2022 amending Decision 2008/294/EC, to include additional access technologies and measures for the operation of mobile communications services on aircraft (MCA services) in the Union
Regulation (EU) 2023/1770	Commission Implementing Regulation (EU) 2023/1770 of 12 September 2023 laying down provisions on aircraft equipment required for the use of the Single European Sky airspace and operating rules related to the use of the Single European Sky airspace and repealing Regulation (EC) No 29/2009 and Implementing Regulations (EU) No 1206/2011, (EU) No 1207/2011 and (EU) No 1079/2012
Decision (EU) 2024/340	Commission Implementing Decision (EU) 2024/340 of 22 January 2024 on harmonised conditions for the use of radio spectrum for mobile communication services on board vessels in the Union, repealing Decision 2010/166/EU
Decisions (EU) 2024/1467	Commission Implementing Decision (EU) 2024/1467 of 27 May 2024 amending Implementing Decision (EU) 2019/785 on the harmonisation of radio spectrum for equipment using ultra-wideband technology in the Union

Decision (EU) 2024/1983	Commission Implementing Decision (EU) 2024 of 18 July 2024 on the harmonisation of the 40.5-43.5 GHz frequency band for terrestrial systems capable of providing wireless broadband electronic communications services in the Union
Decision (EU) 2024/3157 (corrected by Corrigendum with number 2025/90006)	Commission Implementing Decision (EU) 2024/3157 of 17 December 2024 amending Implementing Decision (EU) 2021/1067 on the harmonised use of radio spectrum in the 5945-6425MHz frequency band for the implementation of wireless access systems including radio local area networks (WAS/RLANs)

CEPT/ECC Decisions

ERC Dec (94)03	ERC Decision of 24 October 1994 on the frequency band to be designated for the coordinated introduction of the Digital European Cordless Telecommunications system
ERC Dec (98)25	ERC Decision of 23 November 1998 on the harmonised frequency band to be designated for PMR 446.
ERC Dec (99)06	ERC Decision of 10 March 1999 on the harmonised introduction of satellite personal communication systems operating in the bands below 1 GHz (S-PCS<1GHz)
ERC Dec (00)02	ERC Decision of 27 March 2000 on the use of the band 37.5-40.5 GHz by the fixed service and Earth stations of the fixed-satellite service (space to Earth)
ERC Dec (00)07	ERC Decision of 19 October 2000 on the shared use of the band 17.7-19.7 GHz by the fixed service and Earth stations of the fixed-satellite service (space-to-Earth)
ERC Dec (00)08	ERC Decision of 19 October 2000 on the use of the band 10.7-12.5 GHz by the fixed service and Earth stations of the broadcasting- satellite and fixed-satellite Service (space-to-Earth)
ERC Dec (01)11	ERC Decision of 12 March 2001 on harmonised frequencies, technical characteristics and exemption from individual licensing of Short Range Devices used for Flying Model control operating in the frequency band 34.995-35.225 MHz

ERC Dec (01)12	ERC Decision of 12 March 2001 on harmonised frequencies, technical characteristics and exemption from individual licensing of Short Range Devices used for Model control operating in the frequencies 40.665, 40.675, 40.685 and 40.695 MHz
ERC Dec (01)19	ERC Decision of 12 March 2001 on harmonised frequency bands to be designated for the Direct Mode Operation (DMO) of the Digital Land Mobile Systems for the Emergency Services
ECC Dec (02)04	ECC Decision of 15 March 2002 on the use of the band 40.5-42.5 GHz by terrestrial (fixed service/ broadcasting service) systems and uncoordinated Earth stations in the fixed satellite service and broadcasting-satellite service (space to Earth)
ECC Dec (04)09	ECC Decision of 12 November 2004 on the designation of the bands 1518-1525 MHz and 1670-1675 MHz for the Mobile-Satellite Service
ECC Dec (05)01	ECC Decision of 18 March 2005 on the use of the band 27.5-29.5 GHz by the Fixed Service and uncoordinated Earth stations of the Fixed-Satellite Service (Earth-to-space)
ECC Dec (05)08	ECC Decision of 24 June 2005 on the availability of frequency bands for high density applications in the Fixed-Satellite Service (space-to-Earth and Earth-to-space)
ECC Dec (05)09	ECC Decision of 03 March 2017 on the free circulation and use of Earth Stations on board Vessels operating in Fixed Satellite service networks in the frequency bands 5925-6425 MHz (Earth-to-space) and 3700-4200 MHz (space-to-Earth)
ECC Dec (05)10	ECC Decision of 24 June 2005 on the free circulation and use of Earth Stations on board Vessels operating in fixed satellite service networks in the frequency bands 14-14.5 GHz (Earth-to-space), 10.7-11.7 GHz (space-to-Earth) and 12.5-12.75 GHz (space-to-Earth) Earth)
ECC Dec (05)11	ECC Decision of 24 June 2005 on the free circulation and use of Aircraft Earth Stations (AES) in the frequency bands 14-14.5 GHz (Earth-to-space), 10.7-11.7GHz (space-to-Earth) and 12.5-12.75 GHz (space-to-Earth)
ECC Dec (05)12	ECC Decision of 28 October 2005 on harmonised frequencies, technical characteristics, exemption from individual licensing and free carriage and use of digital PMR 446 applications operating in the frequency band 446.1-446.2 MHz

ECC Dec (06)03	ECC Decision of 24 March 2006 on Exemption from Individual Licensing of High e.i.r.p. Satellite Terminals (HEST) with e.i.r.p. above 34 dBW operating within the frequency bands 10.70-12.75 GHz or 19.70-20.20 GHz space-to-Earth and 14.00-14.25 GHz or 29.50-30.00 GHz Earth-to-space
ECC Dec (06)05	ECC Decision of 7 July 2006 on the harmonised frequency bands to be designated for Air-Ground-Air operation (AGA) of the Digital Land Mobile Systems for the Emergency Services
ECC Dec (06)06	ECC Decision of 7 July 2006 on the availability of frequency bands for the introduction of Narrow Band Digital Land Mobile PMR/PAMR in the 80 MHz, 160 MHz and 400 MHz bands
ECC Dec (06)08	ECC Decision of 1 December 2006 on the conditions for use of the radio spectrum by Ground- and Wall- Probing Radar (GPR/WPR) imaging systems
ECC Dec (08)05	ECC Decision of 27 June 2008 on the harmonisation of frequency bands for the implementation of digital Public Protection and Disaster Relief (PPDR) radio applications in bands within the 380-470 MHz range
ECC Dec (09)01	ECC Decision of 13 March 2009 on the harmonised use of the 63-64 GHz frequency band for Intelligent Transport Systems (ITS)
ECC Dec (09)02	ECC Decision of 26 June 2009 on the harmonisation of the bands 1610-1626.5 MHz and 2483.5-2500 MHz for use by systems in the Mobile-Satellite Service
ECC Dec (10)02	ECC Decision of 12 November 2010 on compatibility between the fixed satellite service in the 30-31 GHz band and the Earth exploration satellite service (passive) in the 31.3-31.5 GHz band
ECC Dec (11)01	ECC Decision of 11 March 2011 on the protection of Earth exploration satellite service (passive) in the 1400-1427 MHz band
ECC Dec (11)02	ECC Decision of 11 March 2011 on industrial Level Probing Radars (LPR) operating in frequency bands 6 - 8.5 GHz, 24.05 - 26.5 GHz, 57 - 64 GHz and 75 - 85 GHz
ECC Dec (11)03	ECC Decision of 24 June 2011 on the harmonised use of frequencies for Citizens' Band (CB) radio equipment

ECC Dec (13)01	ECC Decision of 8 March 2013 on the use, free circulation, and exemption from individual licensing of Earth stations on mobile platforms (ESOMPs) in the frequency bands available for use by uncoordinated FSS Earth stations within the ranges 17.3-20.2 GHz and 27.5-30.0 GHz
ECC Dec (15)04	ECC Decision on the harmonised use, free circulation and exemption from individual licensing of Land and Maritime Earth Stations On Mobile Platforms (ESOMPs) operating with NGSO FSS satellite systems in the frequency ranges 17.3-20.2 GHz, 27.5-29.1 GHz and 29.5-30.0 GHz
ECC Dec (16)02	ECC Decision on the Harmonised technical conditions and frequency bands for the implementation of Broadband Public Protection and Disaster Relief (BB-PPDR) systems

CEPT/ECC Recommendations

Rec T/R 25-08	Planning criteria and coordination of frequencies in the Land Mobile Service in the range 29.7-921 MHz
ERC Rec T/R 13-02	Preferred channel arrangements for fixed services in the range 22.0-29.5 GHz
ERC Rec T/R 13-01	Preferred channel arrangements for fixed services in the range 1-3 GHz
ERC Rec T/R 12-01	Harmonized radio frequency channel arrangements for analogue and digital terrestrial fixed systems operating in the band 37- 39.5 GHz
ERC Rec 12-02	Harmonised radio frequency channel arrangements for analogue and digital terrestrial fixed systems operating in the band 12.75 GHz to 13.25 GHz
ERC Rec 12-03	Harmonised radio frequency channel arrangements for digital terrestrial fixed systems operating in the band 17.7 GHz to 19.7 GHz
ERC Rec 12-05	Harmonised radio frequency channel arrangements for digital terrestrial fixed systems operating in the band 10.0-10.68 GHz

ERC Rec 12-08	Harmonised radio frequency channel arrangements and block allocations for low, medium and high capacity systems in the band 3600 MHz to 4200 MHz
ERC Rec 12-11	Radio frequency channel arrangement for fixed service systems operating in the band 51.4-52.6 GHz
ERC Rec 12-12	Radio frequency channel arrangement for fixed service systems operating in the band 55.78-57.0 GHz
ERC Rec 13-03	The use of the band 14.0 - 14.5 GHz for Very Small Aperture Terminals (VSAT) and Satellite News Gathering (SNG)
ERC Rec 14-01	Radio-frequency channel arrangements for high capacity analogue and digital radio-relay systems operating in the band 5925 MHz- 6425 MHz
ERC Rec 14-02	Radio-frequency channel arrangements for medium and high capacity analogue or high capacity digital radio-relay systems operating in the band 6425 MHz-7125 MHz
ERC Rec 25-10	Frequency ranges for the use of temporary terrestrial audio and video SAP/SAB links (incl. ENG/OB)
ERC Rec 70-03	Relating to the use of Short Range Devices (SRD)
ERC Rec (00)05	Use of the band 24.5-26.5 GHz for fixed wireless access
ERC Rec (01)02	Preferred channel arrangement for digital fixed service systems operating in the frequency band 31.8-33.4 GHz
ERC Rec (01)03	Use of parts of the band 27.5-29.5 GHz for Fixed Wireless Access (FWA)
ECC Rec (01)04	Recommended guidelines for the accommodation and assignment of Multimedia Wireless Systems (MWS) in the frequency band 40.5-43.5 GHz
ECC Rec (02)02	Channel arrangements for digital fixed service systems (point-to-point and point-to-multipoint) operating in the frequency band 31- 31.3 GHz

ECC Rec (02)06	Preferred channel arrangements for digital Fixed Service Systems operating in the frequency range 7125-8500 MHz
ECC Rec (05)02	Use of the 64-66 GHz frequency band for Fixed Service
ECC Rec (05)07	Radio frequency channel arrangements for Fixed Service Systems operating in the bands 71-76 GHz and 81-86 GHz
ECC Rec (06)04	Use of the band 5725-5875 MHz for Broadband Fixed Wireless Access (BFWA)
ECC Rec (08)01	Use of the band 5855-5875 MHz for Intelligent Transport Systems
ECC Rec (08)04	The identification of frequency bands for the implementation of Broad Band Disaster Relief (BBDR) radio applications in the 5 GHz frequency range
ECC Rec (09)01	Use of the 57-64 GHz frequency band for point-to-point Fixed Wireless Systems
ECC Rec (14)01	Radio frequency channel arrangements for fixed service systems operating in the band 92-95 GHz
ECC Rec (14)06	Implementation of P-P FS narrow channels in the guard bands and centre gaps of 5925 to 6425 MHz and 6425 to 7125 MHz

ITU Recommendations

ITU-R F.636-5	Radio-frequency channel arrangements for radio-relay systems operating in the 15 GHz band
ITU-R M.1174-4	Technical characteristics of equipment used for on-board vessel communications in the bands between 450 and 470 MHz

Annex 05:

Sources of further information

The Malta Communications Authority (MCA)

General queries regarding radio frequency spectrum management, including this

table of frequency allocations, can be directed to:

The Malta Communications Authority Valletta Waterfront Pinto Wharf Floriana FRN 1913 Malta

Tel: +356 21 33 68 40 Email: <u>info@mca.org.mt</u> Web: <u>http://www.mca.org.mt</u>

The European Conference of Postal and Telecommunications Administrations (CEPT)

CEPT documentation, including all deliverables (decisions, recommendations, reports) of the CEPT can be obtained from the:

European Communications Office Nyropsgade 37, 4th floor 1602 Copenhagen Denmark

Tel: +45 33 89 63 00 Email: eco@eco.cept.org Web: http://www.cept.org/ecc/deliverables

The European Union (EU)

All legislation of the European Union can be obtained from the website of the European Commission.

Please visit: http://eur-lex.europa.eu/homepage.html?locale=en

The International Telecommunication Union (ITU)

The ITU is responsible for the publication of the Radio Regulations, which include the International Table of Frequency Allocations (Article 5). The Radio Regulations incorporate the decisions of the World Radiocommunication Conferences, including all Appendices, Resolutions, Recommendations and ITU-R Recommendations incorporated by reference.

Publications of the International Telecommunication Union can be obtained from:

Publication Sales International Telecommunication Union Place des Nations CH-1211 Geneva 20 Switzerland

Tel: +41 22 730 61 41 Email: <u>sales@itu.int</u> Web: <u>https://www.itu.int/en/publications/</u>



mo